

Local Development Plan

Technical Supplement 8: Local Transport Study
October 2019

Contents

1.0	Introduction
1.1	Purpose and Background
1.3	Planning and Transportation – The Challenge of Growth & Connectivity
2.0	Policy Context
2.1	Regional Policy Context
2.27	Local Policy Context
3.0	Guidance on the preparation of LDP policies for Transport
3.1	Guidance on the preparation of LDP policies for Transport (DfI)
3.6	Policy Forum for Northern Ireland Keynote Seminar: Priorities for transport infrastructure in Northern Ireland
3.7	Electric Bikes and Legislation in NI
3.8	Transportation Related Planning Applications/Approvals for Lisburn & Castlereagh
4.0	Executive Summary of Local Transport Study
5.0	Local Transport Study for Lisburn & Castlereagh (DfI)

1.0 INTRODUCTION

Purpose and Background

- 1.1 This technical document has been prepared to draw together the evidence base that has been used to inform the preparation of the Lisburn & Castlereagh City Council draft Plan Strategy for the Local Development Plan (LDP) 2032. It is one of a suite of topic-based Technical Supplements that should be read alongside the LDP to understand the rationale and justification for the policies proposed within the draft Plan Strategy.
- 1.2 It builds upon the suite of 14 thematic Topic Papers prepared and published alongside the Preferred Options Paper (POP), which established the baseline position and identified the key issues that need to be addressed by the LDP. This Transportation Technical Supplement therefore updates this baseline position and sets out the evidence base that has informed each of the Transport policies within the draft Plan Strategy. The evidence base has been formed through a number of professional studies and workshops with elected Council Members. Planning policies will help deliver the themes and actions identified in the Council Community Plan which links with Outcomes 1 to 5: that our children and young people have the best start in life; everyone benefits from a vibrant economy; we live healthy, fulfilling and long lives; we work and live in attractive, resilient and environmentally friendly places and we live in empowered, harmonious, safe and welcoming communities.

Planning and Transportation – The Challenge of Growth & Connectivity

- 1.3 Lisburn & Castlereagh City Council population is projected to grow from 142,600 in 2017 to 159, 800¹ in 2032 which is an estimated increase in population of around 12%. Households are projected to grow from 55,786 in 2017 to an estimated 64,508 in 2032.² The structure of households is also expected to change with an increase in smaller household size and an aging population. How can the Local Development Plan deliver places that accommodate this growth and deliver connectivity with a modal shift to walking, cycling and using public transport? The planning system interacts with the economic vitality of NI in how it delivers quality homes where they are needed, employment land, a skilled workforce and the infrastructure that enables people to get to jobs. But what is needed where is unique to each town and city. Planning has to find the right location for development, which not only promotes economic prosperity, but is also environmentally and socially sustainable. Housing is a number one issue, but poor infrastructure and the need to provide good facilities for walking, cycling and public transport is not far behind in many areas to limit the environmental impact and realising reductions in harmful emissions. Planning should be about constantly reassessing needs, positively promoting sustainable development and providing for development in a manner that places least stress on transport and essential infrastructure.
- 1.4 Lisburn & Castlereagh City Council must provide land for a projected 11,550 new dwellings between 2017 and 2032, based on the Housing Growth Indicators (HGIs) and allowing for a higher rate of growth of around 10% as identified in the Preferred Options Paper published 2017. This growth will also require planning policy to build enough of the different types of

¹ NISRA – Mid 2016 based population projections for areas within NI – published 26 April 2018

² NISRA – Household projections (2016 based) published 06 December 2018

housing needed, with sufficient provision of new housing for the elderly and to accommodate the people on the waiting list of the NI Housing Executive through affordable/social housing. This growth requires close consideration of the impact of land-use planning on schools, housing and employment and the transport infrastructure that supports it.

1.5 It is important that the new plan is based on an accurate assessment of the scale and type of development to be planned and its relationship with existing transport infrastructure and the wider region. It is recognised that the transportation network does not work in isolation and that people live, work and socialise in different council areas, so the emphasis should also be on neighbouring council areas and their associated future planned transport infrastructure. The best information has been used in compiling this paper however it may need to be revised in light of the release of any new data.

2.0 POLICY CONTEXT

Regional Policy Context

Regional Development Strategy (RDS) 2035

- 2.1 The RDS sets the context for the sustainable development of Northern Ireland (NI) to 2035. The RDS acts as the spatial strategy of the NI Executive's Programme for Government. The strategy was revised in 2010 to reflect the changing development of Northern Ireland and continues to set the overarching planning framework for the region. It outlines two types of strategic guidance:
 - Regional Guidance (RG) which is applied to the entire region and relates to the three themes of sustainable development Economy, Society and Environment
 - The Spatial Framework which enables strategic choices to be made in relation to development and infrastructural investment.
- 2.2 The RDS's vision for regional transportation is 'to have a modern, sustainable, safe transportation system which benefits society, the economy and the environment and which actively contributes to social inclusion and everyone's quality of life'.

Regional Guidance (RG2) aims to:

- Improve Connectivity
- Maximise the potential of the Regional Strategic Transport Network
- Use road space and railways more efficiently
- Improve social inclusion
- Manage the movement of freight
- Improve access to our cities and towns
- Improve safety by adopting a 'safe systems' approach to road safety

Regional Guidance (RG9)

- 2.3 Climate change is identified as the most serious problem facing the world. RG9 identifies mitigation measures with respect to transport to 'Reduce our carbon footprint and facilitate mitigation and adaptation to climate change whilst improving air quality':
 - · Reduce greenhouse gas emissions from transport
 - Reduce noise and air pollution from transport
 - Use more energy efficient forms of transport

Spatial Framework Guidance

- 2.4 The Spatial Framework guidance relates to the 5 key components of the Spatial Framework.
 - The Metropolitan Area centred on Belfast
 - Londonderry principal city of the North West
 - Hubs and Clusters of Hubs
 - The rural area
 - Gateways and corridors
- 2.5 SFG4 'Manage the movement of people and goods within the Belfast Metropolitan Urban Area (BMUA)':
 - Manage travel demand within the BMUA
 - Improve the public transport service
 - Integrate Land Use and Transportation
 - Introduce a Rapid Transit system
 - Manage the efficient movement of freight
 - Improve facilities for walking and cycling which is co-ordinated with infrastructure Investment.
- 2.6 SFG 14 'Improve accessibility for rural communities':
 - Improve the overall connectivity of rural communities to services and other parts of the Region by exploring innovative ways of bringing these services to the communities
 - Integrate local transport
- 2.7 SFG15 'Strengthen the Gateways for Regional competitiveness':
 - Provide high quality connections to and from the air and sea ports.
 - Enhance Gateways and their environmental image.

Ensuring a Sustainable Transport Future – A New Approach to Regional Transportation

- 2.8 This document sets out how the Department of Regional Development (now the Department for Infrastructure) aims to develop regional transportation beyond 2015. The emphasis is on moving away from specific road building schemes and has a drive for sustainability in the travel choices at its core. It sets three high level aims for transportation along with twelve supporting objectives covering the economy, society and the environment.
- 2.9 A. Support the Growth of the Economy
 - 1. Improve connectivity within the region
 - 2. Use road space and railways more efficiently

- 3. Better maintain transport infrastructure
- 4. Improve access in our towns and cities
- 5. Improve access in rural areas
- 6. Improve connections to key tourism sites
- 2.10 B. Enhance the quality of life for all
 - 7. Improve Safety
 - 8. Enhance Social Inclusion
 - 9. Develop transport programmes focussed on the user
- 2.11 C. Reduce the Environmental Impact of Transport
 - 10. Reduce Greenhouse gas emissions from transport
 - 11. Protect biodiversity
 - 12. Reduce water, noise and air pollution

Strategic Planning Policy Statement (SPPS) 'Planning for Sustainable Development'

- 2.12 The SPPS sets out strategic subject planning policy for a wide range of planning matters. It also provides the core planning principles to underpin delivery of the two-tier planning system with the aim of furthering sustainable development. It sets the strategic direction for the new councils to bring forward detailed operational policies within future local development plans.
- 2.13 The SPPS highlights the importance to successfully integrate transport and land use generally in order to improve connectivity and promote more sustainable patterns of transport and travel. The policy recognises that planning should help to mitigate and adapt to climate change by promoting sustainable development which reduces the need for motorised transport, encourages active travel, and facilitates travel by public transport in preference to the private car.
- 2.14 Regional strategic objectives for transportation and land-use planning aim to:
 - Promote sustainable patterns of development which reduce the need for motorised transport, encourages active travel, and facilitate travel by public transport in preference to the private car
 - Ensure accessibility for all, with the needs of people with disabilities and others whose mobility is impaired given particular consideration
 - Promote the provision of adequate facilities for cyclists in new development
 - Promote parking policies that will assist in reducing reliance on the private car and help tackle growing congestion
 - Protect routes required for new transport schemes including disused transport routes with potential for future reuse
 - Restrict the number of new accesses and control the level of use of existing accesses onto Protected Routes
 - Promote road safety, in particular, for pedestrians, cyclists and other vulnerable road users.
- 2.15 Transportation issues considered by the Council in its LDP should include:

- Land use allocations and associated transport infrastructure: the LDP should provide the means to promote, influence and deliver a shift to more sustainable travel modes
- **Zoned sites**: should include key site requirements for walking and cycling infrastructure or phasing to tie in with planned improvement of public transport
- Freight and storage: the LDP should allocate land for distribution and storage that are readily accessible to the Regional Strategic Transport Network
- New transport schemes, walking and cycling: including proposals for road, rail, public transport, Park & Ride, cycle/pedestrian networks or planned improvements should be identified
- **Disused transport routes**: the LDP should identify and safeguard disused transport routes, such as former railways and canals where there is a reasonable prospect of re-use
- Car parking: the LDP should identify existing and proposed town centre car parks, identify park & ride sites and consider a range of initiatives to encourage a modal shift from car usage
- Protected routes: the LDP will identify protected routes

Planning Policy Statement 3: Access, Movement and Parking

- 2.16 PPS 3 sets out the Departments planning policies for vehicular and pedestrian access, transport assessment, the protection of transport routes and parking. It forms an important element in the integration of transport and land use planning. The Policy was prepared in close consultation with DRD and needs to be considered together with PPS 13 Transportation and Land use.
- 2.17 It is government policy that there should be greater integration of transportation and land use planning by promoting more sustainable transport choices; promoting greater accessibility for all; and reducing the need to travel, especially by the private car.

The main objectives of PPS3 are to:

- Promote road safety, in particular, for pedestrians, cyclists and other vulnerable road
- Restrict the number of new accesses and control the level of use of existing accesses onto Protected Routes
- Make efficient use of road space within the context of promoting modal shift to more sustainable forms of transport
- Ensure that new development offers a realistic choice of access by walking, cycling and public transport, recognising that this may be less achievable in some rural areas
- Ensure the needs of people with disabilities and others whose mobility is impaired are taken into account in relation to accessibility to buildings and parking provision
- Promote the provision of adequate facilities for cyclists in new development
- Promote parking policies that will assist in reducing reliance on the private car and help tackle growing congestion
- Protect routes required for new transport schemes including disused transport routes with potential for future reuse.

Planning Policy Statement 13: Transportation and Land Use

- 2.18 Planning Policy Statement (PPS) 13 was published in February 2005 to assist in the implementation of the RDS by being a material consideration in dealing with individual planning applications and appeals. The PPS is shaped by the following RDS strategic objectives:
 - To develop a Regional Strategic Transport Network, based on key transport corridors, to enhance accessibility to regional facilities and services (SPG-TRAN 1).
 - To extend travel choice for all sections of the community by enhancing public transport (SPG-TRAN 2).
 - To integrate land use and transportation (SPG-TRAN 3).
 - To change the regional travel culture and contribute to healthier lifestyles (SPG-TRAN 4.)
 - To develop and enhance the Metropolitan Transport Corridor Network; to improve public transport service in the Metropolitan Area; to manage travel demand within the Metropolitan Area (SPG-BMA 3-5).
 - To create an accessible countryside with a responsive transport network that meets the needs of the rural community (SPG-RNI4) The primary Objective of PPS 13 is to integrate land use planning and transport by promoting sustainable transport choices, promoting accessibility for all and reducing the need to travel, especially by private car.

Parking Standards

2.19 The document published in 2005 by the former DOE sets out the parking standards (car parking, motorcycle parking, cycle parking) in assessing proposals for new development. It includes parking standards for residential development previously published in 'Creating Places- Achieving Quality in Residential Developments'. The principle objective of the parking standards is to ensure that, in assessing development proposals, appropriate consideration is given to the accommodation of vehicles attracted to the site within the context of wider government policy aimed at promoting modal shift to more sustainable forms of transport. Developers will be required to demonstrate there is adequate provision of space within the site, for parking, manoeuvring, loading and unloading to fulfil the operational requirements of the proposed development.

Development Control Advice Note 15 Vehicular Access Standards (DCAN 15)

2.20 The purpose of DCAN 15 is to give general guidance to intending developers, their professional advisors and agents on the standards for vehicular access. PPS3 refers to the Department's standards for vehicular accesses. DCAN15 sets out and explains those standards and is a material consideration for planning applications and appeals.

Draft Programme for Government

2.21 The Programme for Government (PfG) adopts an outcomes based approach supported by a number of indicators that highlight the Executives desired direction of change. There are a number of indicators relating to transportation including: to improve transport connections for people, goods and services: increase the use of public transport and active travel; increase environmental sustainability and improve air quality. The role the LDP can play in delivering the Programme for Government's economic, social and environmental outcomes is recognised.

Northern Ireland Changing Gear – A Bicycle Strategy for Northern Ireland (2015)

2.22 This document outlines the Department for Infrastructure's vision for the kind of cycling community it would like Northern Ireland to be in 25 years. The vision is "A community where people have the freedom and confidence to travel by bicycle for every day journeys." The aim of the strategy is to have a comprehensive bicycle network which comprises urban and rural networks and linkages between the two.

The design and maintenance of this network is fundamental to the promotion of a modal shift in transport. It is recognised this shift will take time requiring funding and support however the strategy contains ambitious targets over and beyond its life span.

Strategic Greenways and Disused Transport Routes

- 2.23 A 'Strategic Plan for Greenways' published by the Department for Infrastructure in 2016 defines greenways as "traffic-free routes connecting communities to all kinds of destinations for commuting, everyday journeys or leisure and recreation."

 The aim of the Strategic Greenways Plan is to encourage a substantial increase in the number of people walking and cycling as a regular part of everyday life through the building of a connected and accessible regional greenway network which significantly increases the length of traffic-free routes.
- 2.24 Three strategic greenways are located/proposed in the Council area:
 - a primary route extending the existing Sustrans National Cycle Route No. 9 from Sprucefield, through the Maze Lands to Moira and onwards towards Portadown
 - a secondary route connecting Carryduff to the Primary Belfast Greenway
 - a further secondary route connecting Lisburn to Banbridge.
- 2.25 The Council is supportive of the future provision of strategic greenways recognising the benefits they provide, including reducing reliance on the private car, connecting communities with facilities, services, schools and places of work, promoting health and well-being, reducing pollution and congestion, increasing access and awareness of the natural and historic environment, along with the potential for tourism opportunities.
- 2.26 At present the railway connection between Lisburn and Antrim is disused. The Plan proposes that this disused railway route is protected for possible re-use for transport purposes. In consultation with Translink, the Council has established that any work that might be carried out to enhance the network to bring back services to the Antrim/Lisburn line with

connections to Belfast International Airport would require a robust financial, economic and transportation case.

Local Policy Context

Belfast Urban Area Plan (BUAP) 2001

2.27 The purpose of the BUAP was to establish physical development policies for this broad urban area up to 2001, clarifying the extent and location of development and providing a framework for public and private agencies in their investment decisions relating to land use. Although alterations were made in 1996, the BUAP is now largely out-of-date and was formally superseded by the BMAP in September 2014. However, BMAP was quashed as a result of a judgement in the court of appeal delivered on 18 May 2017, meaning that the BUAP 2001 remains the statutory development plan for most of the council's area.

The Lisburn Area Plan 2001

2.28 The change in council boundary as a result of the local government reform on 1 April 2015, and the subsequent quashing of BMAP, means that the Lisburn Area Plan 2001 remains a statutory development plan. Adopted on 4 July 2001, the Lisburn Area Plan sought to establish physical development policies for Lisburn and its surroundings up to 2001.

Lagan Valley Regional Park Local Plan 2005

2.29 The quashing of BMAP also means that the Lagan Valley Regional Park Local Plan (adopted in 1993) was re-instated as the statutory development plan for the Lagan Valley Regional Park (LVRP). It sets out the strategy and policies associated with the protection and enhancement of the natural and man-made heritage of the LVRP. Its main objectives are to conserve the landscape quality and features of the Lagan Valley and to enhance recreational use for the public.

Carryduff Local Plan 1988-1993

2.30 No final version of the adopted Plan was published. The adopted Plan therefore comprises the provisions of the Draft Plan as approved and amended by the Adoption Statement. A composite Proposals Map and schedule for Carryduff was subsequently produced.

Belfast Metropolitan Area Plan 2015

2.31 Although formally adopted in 2014, this process of final BMAP adoption was declared unlawful as a result of a judgement in the court of appeal delivered on 18 May 2017. This means the Belfast Urban Area Plan (BUAP) 2001 and the other Development Plans including

the Lisburn Area Plan 2001 provides the statutory plan context for the area. The formal development plans which apply are dated and silent on many of the planning issues pertinent to needs of current planning decision making. In recognition of this unique circumstance and taking account of the short term transitional period in advance of the adoption of the Local Policies Plan it is important to provide clarity in relation to the application of planning policy.

- 2.32 Draft BMAP, in its most recent, post-examination form remains a significant material consideration in future planning decisions. It was at the most advanced stage possible prior to formal adoption. Draft BMAP referred to throughout this document therefore refers to that version. However, in preparing this document the council has also had regard to the provisions of the draft BMAP which was published in 2004, the objections which were raised as part of the plan process and the Planning Appeals Commission Inquiry report.
- 2.33 The SPPS's transitional arrangements provide for continuity until such times as a new LDP for the whole of the council area is adopted to ensure continuity in planning policy for taking planning decisions.
- 2.34 A key component of the BMAP plan strategy is to develop an integrated inclusive transport system. The plan proposals seek to reduce reliance on the car by a closer integration of transportation and land use by promoting significant improvement in public transport and by management measures to influence the choice of travel mode. The provision of improved facilities for walking and cycling as a means of providing greater travel choice is a key principle.
- 2.35 The plan proposals seek to manage integrated transportation with benefits to the environment and human health and to enhance accessibility to employment, community and other facilities for those without access to the use of a car. There is an emphasis on provision of housing and employment within existing urban footprints and on mixed use development to ensure patterns of development are supportive to a choice of modes of transport including public transport.

Belfast Metropolitan Transport Plan (BMTP)

- 2.36 The BMTP is a local transport plan which was developed by the former Department of Regional Development to accompany the Development Plan, BMAP. A number of transportation initiatives to enhance Lisburn & Castlereagh's accessibility have been proposed via the BMTP, which are as follows:
 - •The improvement of rail services between Lisburn & Belfast including a new station at West Lisburn (replacing the existing Knockmore Halt)
 - Provision of Park & Ride at West Lisburn station, more parking at Lisburn station in the City Centre and the development of Park & Ride opportunities at Sprucefield
 - Development of a Quality Bus Corridor between Lisburn & Belfast City Centres

- The introduction of Intelligent Transport Systems (ITS) solutions including Variable Message Signs (VMS) in conjunction with parking provision
- Widening of the M1 and junction improvements on the Westlink
- Construction of the M1 Knockmore Link Road
- Construction of the North Lisburn Feeder Road
- The development of an integrated network of Quality Walking and Cycle Routes and links to bus and rail stations
- Improvements to local and inter urban bus services
- A contra-flow bus lane enabling buses to access Lisburn bus station
- Redevelopment of Smithfield Square bus station in Lisburn
- Retention of the existing one-way system in Lisburn City Centre and additional traffic calming of streets
- A key aim is to retain the option of re-instating the Antrim-Lisburn rail line as a part of a potential passenger circle line which could serve Belfast International Airport
- Introduction of a Lisburn City Centre to Sprucefield bus shuttle to encourage visitors
- More effective management of City Centre car parking to reduce long-stay parking and maximise the use of short-stay spaces
- Improvements to local bus services and Walking Accessibility in Lisburn & Castlereagh
- The Belfast Rapid Transit scheme (EWAY) and (WWAY)
- Dundonald Park & Ride
- Quality Bus Corridor (QBC) route to/from Belfast City Centre serving main transport corridors towards Newtownards and Carryduff
- Formal Park & Ride at Cairnshill
- Informal Park & Ride at Carryduff
- Route Management Strategy along the A55, A24 and A20 to improve safety and efficiency of Strategic Network
- The development of an integrated network of Quality Walking and Cycle Routes
- Proposals for traffic calming on the non-strategic road network to discourage traffic from using local roads

Proposals 'Post' Belfast Metropolitan Transport Plan (BMTP) and Belfast Metropolitan Area Plan (BMAP)

2.37 A number of proposals have been made following publication of both the BMTP and BMAP, as follows:

- Proposed Moira Park & Ride extension adjacent to the Railway Station for a potential 430 car parking spaces.
- Relocation of Sprucefield Park & Ride to nearby site, with direct access to M1 Junction 8, including increased parking for a total of 658 cars, with terminal building, toilets and bicycle stands.
- 2.38 In consultation with Translink, the Council established that there is currently no proposal to provide extra Park & Ride capacity at Lisburn Railway Station. Additionally, the informal Park & Ride proposal at Carryduff has not transpired, however any future road schemes would need to consider providing a Park & Ride/ Share facility as part of the scheme. Finally, the BMAP proposal for a Park & Ride site at Quarry Corner has been superseded by the Dundonald Park & Ride site which now supports the Glider Network.
- 2.39 The Department for Infrastructure (DfI) have confirmed through consultation with the Council that the Belfast Metropolitan Transport Plan (BMTP) will be reviewed as part of the next stage of the Local Development Plan process.

Lisburn & Castlereagh Community Plan 2017-2032

- 2.40 The Council took on responsibility for community planning in 2015 as a result of local government reform. Community Planning is enshrined in the Local Government Act (Northern Ireland) 2014 and places a duty on the Council along with a number of named partners to identify long-term objectives for improving the social, economic and environmental well-being of the district and the achievement of sustainable development while promoting equality of opportunity and good relations and tackling poverty, social exclusion and patterns of deprivation. The plan sets out a joint vision and long-term ambitions for the future, as well as outlining priorities for action.
- 2.41 The vision for Lisburn & Castlereagh is 'An empowered, prosperous, healthy, safe and inclusive community'.
- 2.42 Delivery of this vision is based on a number of strategic outcomes. Councils must take account of their current Community Plan when preparing a Local Development Plan (LDP). The Community Plan includes supporting outcomes including 'that we live and work in attractive, resilient and environmentally friendly places' which includes a number of actions including sustainable and accessible transport. A number of targets set including reducing private car use; reducing congestion, pollution and obesity; increasing physical activity and access to open spaces; increase walking and cycling; more accessible and efficient public transport links and improving connections across the Council area.
- 2.43 The LDP will provide a spatial expression to the community plan, thereby linking public and private sector investment through the land use planning system.

West Lisburn Development Framework

- 2.44 A number of key road schemes are proposed for the West Lisburn Area:
 - Knockmore link road

- Improve existing and develop new integrated multi-mode transport infrastructure
- Local distributor roads
- West Lisburn train halt and Park & Ride facility
- Direct access into The Maze Lands/West Lisburn from M1
- Development of an integrated network of pedestrian and cycling routes.

Lisburn City Centre Masterplan Review February 2019 (Draft)

2.45 The refreshed objectives have emphasis on transport and movement including improving the pedestrian experience. Objective 7; to reconnect the city centre with the Lagan Corridor and objective 8; to improve connectivity throughout the city centre. Parts of Lisburn City Centre are quite heavily dominated by transport infrastructure, including highways and surface car parking. The recently completed Car Parking Strategy promotes rationalisation of car parking. To complement this strategy the Masterplan encourages improvements to signage and wayfinding to ensure drivers are directed efficiently to the main car parks and pedestrians are directed to the many services and facilities within and around the City Centre. The Masterplan gives consideration to a new pedestrian/cycle connection across the River Lagan and connectivity between the retail core and Lisburn Leisure Park. Objective 8 aims to encourage city centre living with many benefits including better access to public transport and the railway/bus network. Opportunity exists to encourage walkers and cyclists using the towpath within the Lagan Valley Regional Park to access both Lisburn and Belfast and the wider area. The regeneration of the city centre sites including promoting an evening economy can attract people to the area and encourage a modal shift to walking, cycling and using public transport.

Lisburn & Castlereagh City Council Car Park Strategy and Action Plan, 2019 (Draft)

2.46 As a result of Local Government Reform in Northern Ireland in 2015, the Department for Infrastructure Roads (DfI) transferred all of its off street car parks, excluding Park and Ride/Park and Share which are owned by DfI but managed by Translink, to local councils. Lisburn & Castlereagh City Council is now responsible for the operation of twelve car parks previously operated by DfI, as well as five legacy Council sites.

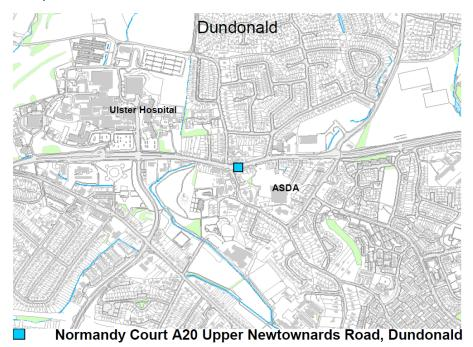
The car park strategy was developed in four stages:

- **Stage 1** consideration of the baseline in terms of parking provision and policies and also an assessment and review of usage, operation and tariffs
- **Stage 2** detailing current issues, challenges and trends in relation to car parking within the Council area, and identifying through successful scheme examples, best practice in terms of the management and operation of parking facilities
- **Stage 3** detailing potential future developments and the impact they may have upon parking provision in off street car parks within Lisburn City Centre
- Stage 4 Parking Strategy and Action Plan

The issues considered in the Car Park Strategy (which assesses the Council's off-street car parks) relate to the availability of spaces and the conflict between long and short stay parking serving the differing needs both of the individual and the Council area.

Local Air Quality Management Areas - Policy Guidance & Investing for Health

- 2.47 The management of air quality in Northern Ireland is currently based on the requirements of European Union (EU) Air Quality Directives, and on the UK Air Quality Strategy. These requirements are incorporated (or 'transposed') into Northern Ireland's own legislation by statutory measures, forming the basis of a strong framework for managing air quality. It is the responsibility of DAERA to inform the public about air quality in the region, particularly with regard to warning the public when information and alert thresholds are exceeded.
- 2.48 Local Air Quality Management (LAQM) provides the framework under the Environment Order (NI) 2002 within which air quality is managed by Northern Ireland's local authorities (district councils). LAQM requires district councils to review and assess a range of air pollutants against the objectives set by the Air Quality Strategy, using a range of monitoring, modelling, and other methods. For locations where objectives are not expected to be met by the relevant target date, district councils are required to declare an Air Quality Management Area (AQMA), and to develop an Action Plan to address the problem.
- 2.49 There are currently 23 AQMAs in Northern Ireland. Lisburn & Castlereagh has one AQMA at Normandy Court Dundonald.



2.50 Some of the measures and initiatives introduced to deliver improvements in air quality include the **Belfast Rapid Transit system (the Glider service)** which was launched on the 3rd September 2018. It aims to provide a fast, frequent, accessible and reliable transport service for Belfast. The first phase began operation in September 2018 and links East Belfast, West Belfast and the Titanic Quarter via the city centre. Its articulated vehicles each have a capacity of 105 people, potentially saving an estimated 83 car journeys, and use hybrid diesel/ electric technologies for lower emissions.



Regional Strategic Network Transport Plan

2.51 Publication of a Regional Strategic Network Transport Plan is included in the NICS Outcomes Delivery Plan as an action which will contribute to reducing journey times on our key economic corridors, reduce congestion and bottlenecks and improve road safety for motorists. These actions included in the Plan should also contribute to a reduction in emissions and support economic growth.

Walking and Cycling Infrastructure

2.52 The Department for Infrastructure has been working on eight urban bicycle infrastructure schemes. One of these in the Lisburn & Castlereagh Council area is the widening of the Comber Greenway to Dundonald. Funding has also been provided to Councils to enable them to develop plans for greenway schemes.

Active School Travel in Northern Ireland

2.53 The Department for Infrastructure and the Public Health Agency jointly fund Sustrans (a charity promoting cycling and walking) to deliver the Active School Travel Programme across Northern Ireland until 2021. The aim of this programme is to provide schools with the skills

and knowledge to get more children walking, cycling and scooting as their main mode of transport to school. More information about Active School Travel in Northern Ireland can be found at https://www.sustrans.org.uk/NIschools

CHIPS Project in East Belfast

2.54 The Europe-wide CHIPS project (Cycle Highways Innovation for Smarter People Transport and Spatial Planning) seeks to promote cycling and facilities for cyclists. Until 2019, Belfast will be collaborating with cities in the Netherlands, Belgium, Germany and the Republic of Ireland. Supported by funding from DAERA, Sustrans is working with CHIPS, and last year carried out a survey of cyclists using the Comber Greenway in East Belfast to identify the barriers preventing people commuting by bicycle. The results, published in January 2017, showed that the biggest barriers were concerns about heavy traffic and possible confrontation with car drivers.

https://www.sustrans.org.uk/news/healthmain-motivator-take-cycling

- 2.55 DAERA are presently producing a new Air Quality Action Plan (AQAP), therefore LCCC Environmental Services Department proposes to continue with automatic and passive monitoring of NO2 and assess planning applications so as to reliably inform the AQAP for Northern Ireland.
- 2.56 A specific Air Quality Strategy for Northern Ireland is in preparation.
- 2.57 The strategy will look at air pollution on a sectoral basis, focusing on pollution from road traffic, household emissions and agricultural activities. It will put forward policy proposals for reducing air pollution from each of these sectors. It also looks at the existing Local Air Quality Management (LAQM) system to see how it should be improved, and makes recommendations regarding raising awareness of air pollution and its impacts, and how communication may be used to promote behaviour change. Following consultation, the Strategy will be finalised and published.

3.0 GUIDANCE ON THE PREPARATION OF THE LDP FOR TRANSPORT

Guidance on the preparation of LDP policies for Transport (DfI) February 2019

- 3.1 In preparing LDPs Councils must take account of the RDS 2035, the Sustainable Development Strategy for Northern Ireland, the SPPS and any other policies, strategies, plans or advice in guidance issued by DfI. It is of critical importance that LDPs provide robust local operational policies and guidance that align with DfI in relation to transport. DfI are currently developing a suite of local Transport Strategies and Plans which set out intentions for investment in transport networks over the next 15 years. DfI would wish that the Council policies take account of the relevant Transport Strategies and Plans.
- 3.2 Local Development Plans and Transport Plans together have a key role to play in facilitating the integration of transportation and land use planning. The integration of land use and transport planning has the potential to: reduce the need for motorised travel; provide infrastructure that will enable an increase in the use of sustainable travel modes walking, cycling and public transport; and make better use of existing transport infrastructure and minimise the need for new transport infrastructure.
- 3.3 The Transport Plans will set out the Department's intentions in terms of new transport infrastructure and services.
- 3.4 Planning Policy Statement 3 (Revised) Access, Movement and Parking' and Planning Policy Statement 13 'Transportation and Land Use' contain a number of Key Considerations supported by robust transport management policies that have been proven to work well since their introduction in 2005 and 2010 respectively. These policies are closely replicated (in a strategic way) in the Strategic Planning Policy Statement for Northern Ireland. The provisions of the SPPS apply to the whole of Northern Ireland. They must be taken into account in the preparation of LDPs and are material to all decisions on individual planning applications and appeals.
- 3.5 In preparing the Local Development Plan (LDP), DFI advise that the Council may wish to take account of the following Key Considerations:
 - **1. Integration of land use and transportation**; accessibility analyses should be employed to assist in the identification of appropriate development sites where integration with public transport, cycling, walking and the responsible use of the private car can best be achieved. The concept of accessibility focuses on the relationship between four key parameters: a location and its land use; an essential service relevant to the land-use; a specified mode of transport; and the time of travel. The use of isochrone maps is a central component of accessibility. Isochrones are lines which join locations of equal travel time **from** a chosen origin or **to** a chosen destination or vice versa.
 - **2. Active Travel Networks**; LDPs should identify active travel networks and provide a range of infrastructure improvements to increase use of more sustainable modes.
 - **3. Park & Share and Park & Ride**; these should be developed in appropriate locations to reduce the need to travel by car and encourage use of public transport.
 - **4. Creating an Accessible Environment**; Developers will be required to build in accessibility such as dropped kerbs, tactile paving, unhindered approached to buildings, pedestrian/cycle priority and ease of access to public transport. This should be included in the policy.
 - **5.** Access to Public Roads; the acceptability of access arrangements, including the number of access points onto the public road should be assessed.

- **6. Protected Routes**; LDP policy must provide clear coverage on various classes of protected route e.g. motorways, dual carriageways, ring roads, through-passes, by-passes, other protected routes and petrol filling stations.
- **7. Safeguarding new transport schemes**; planning permission must not be ranted for development that would prejudice the implementation of a transport scheme identified in a LDP or Transport Plan.
- **8. Disused Transport Routes**; planning permission will not be granted for development that would prejudice the re-use of a disused transport route identified in a LDP or Transport Plan.
- **9. Transport Assessments & Travel Plans**; LDP policy should make reference to DfI published TA guidance, and include reference for developer contributions for infrastructure improvements.
- **10. Walking & Cycle provision**; planning permission should only be granted for development where the needs of pedestrians and cyclists are taken into account such as safe and convenient cycle parking and links to existing or programmed pedestrian or cycle networks
- **11. Provision of public and private car parks**; the applicant should be required to demonstrate that the proposal does not contribute to an increase in congestion and that parking is appropriately managed and is compatible with adjoining land uses.
- **12. Car Parking & Servicing**; all car parking and servicing proposals should not prejudice road safety or inconvenience the flow of people or goods.
- **13. Design of Car Parking**; development must include a high standard of design, layout and landscaping for parking.
- **14. Temporary Car Parks**; these should not be granted unless a need exists that cannot be met in the short term by the Council or the private sector and any planning application shows the proposals to develop/redevelop the site.

Policy Forum for Northern Ireland Keynote Seminar: Priorities for transport infrastructure in Northern Ireland

- 3.6 The publication reflects proceedings at the Policy Forum for Northern Ireland keynote seminar held on 20th February 2018. It examines the future for infrastructure development.
 - The draft Programme for Government (dPfG) highlights the importance of transport infrastructure in unlocking economic potential and addressing the key social and environmental challenges. The dPfG is focused around outcomes.
 - In considering infrastructure needs over the long term there are three broad areas that are important: the economy, how it grows and changes; demography, our growing population and settlement patterns; and the wider regulatory environment.
 - The Industrial Strategy sets out a framework to transfer our economy, moving to higher value export orientated sectors. Importance of investing in our strategic network if we are to see higher levels of growth in investment.
 - The number of people aged over 65 is anticipated to grow by 75% over the next two decades. This has significant implications for transport policy, as we will have to deal with a higher level of dependency and reliance on public transport to access services.
 - Transport makes a major contribution to place making. It can either contribute to creating vibrant, engaging urban areas through a greater emphasis on public transport

- and cycling, or it can contribute to the types of congested unattractive spaces, which have led in the past to movement of people away from our city centres.
- Growing demand for transport has been met by an increasing reliance on the private car and an increase in the number of single occupancy cars on the roads. That trend for travel is likely to continue, so there is a clear need for a focus on using our network more efficiently through public transport and active travel for local journeys.
- A major part of the solution going forward is to have a much more integrated approach
 to land use and transport planning so we are locating development in areas where
 public transport and active travel can be viable options. Aligning the local development
 plan with the new suite of transport plans which Dfl are bringing forward is important.
- Investing in public transport and active travel networks, including integrated ticketing and
 journey apps to make it easier and more convenient to use public transport, while also
 engaging with major employers to promote the benefits of public transport, active travel
 and car sharing.
- Increased investment in alternatives to the car, especially bus lanes, the launch of the Belfast Rapid Transit (Glider) and Park and Ride facilities have proved immensely popular, with the result that several have had to be expanded.
- Examples of private money building roads to support new housing include the North Lisburn Feeder Road. The Knockmore Link probably will be as well, and that is one area where we can use private money for improving the road network.
- The movement of goods is dependent on the efficient use of infrastructure. In Northern Ireland we are overly reliant on the road network. The primary concern of businesses involved in moving goods here is improving regional connectivity, thus improving the journey time between primary urban centres and manufacturing hubs. The ability to get goods to market efficiently is a key criteria for businesses when choosing to locate. It's no coincidence that the most prosperous and industrialised areas in NI are connected via motorway or a dual carriageway network. Congestion also has a significant impact on fuel consumption with the impact that stop/start has. It is vitally important that we future proof our infrastructure and provide the necessary support for new technology and sustainable fuels such as compressed natural gas and electric.

Electric Bikes and Legislation in NI

3.7 Legislation to change the law in NI began in 2016, but cannot be completed as the assembly is not sitting. As a result electric bikes in Northern Ireland need to be insured, taxed and registered with the DVLA. In the rest of the UK anyone aged 14 or over can ride electric bikes that meet certain requirements.

3.8 Transportation Related Planning Applications/Approvals in Lisburn & Castlereagh

Reference	Proposal	Location	Status
S/2014/0884/F	Proposed new rail halt	Land East of	No Decision
(Lisburn City)	and park and ride facility	Knockmore	
	(incorporating platforms	Road	
	footbridge ticket office	South of no 68-	
	staff facility on	80 Addison Park	
	footbridge , 350no	and No's 8-10	

	1		I
	standard car parking spaces 22no disabled parking spaces, 2no electric car charging points and bus turning area) including associated ancillary works (Amended	Knockmore Road and North of Flush Park Lisburn	
	Scheme)		
S/2010/0431/F (Lisburn City)	Proposal for relocation of nearby Park & Ride (P&R) site, with direct access to M1 Junction 8, including increased parking for total of 658 cars, with disabled parking, security hut,	Site at rear of 41, 45 & 49 Eglantine Road Lisburn, with direct access to M1 Junction 8.	Permission Granted
	public toilet, bicycle		
S/2014/0185/F (Lisburn City)	Provision of a single storey terminal building c/w toilets and waiting room to serve the park and ride in lieu of the previously approved security hut, public toilet	Site at rear of 41 45 and 49 Eglantine Road Lisburn	Permission Granted
	and bicycle stand.		
LA05/2018/1061/O (Lisburn City)	Erection of new buildings for retail use (Class A1) and restaurant and hotel uses (Both Sui Generis). Alteration of existing vehicular access and egress arrangements. Reconfiguration of existing, and provision of new internal vehicle, pedestrian and cycle routes, Landscaping and Public Realm. Reconfiguration of public and staff car parking area, servicing arrangements and other ancillary works and operations.	Sprucefield Park Lisburn	No Decision
LA05/2017/1234/F (Lisburn City)	It is proposed to create a new section of riverside path to act as an extension of the existing towpath and facilitate	Lands adjacent and north of River Lagan between dwellings on	Permission Granted

		1 144 - II	
	access from the	Lagan Walk	
	residential area north of	(east) and	
	the Lagan into Union	Maralin Avenue	
	Locks and provide access	(north west)	
	to the Discover	Lisburn	
	Waterways site.		
LA05/2017/1124/F	545 residential units	Agricultural land	No Decision
(Lisburn City)	comprising a mix of	south of	
	detached houses, semi-	Glenavy Road	
	detached houses,	and west of	
	townhouses and	Brokerstown	
	apartments; internal site	Road	
	distributor and access	Lisburn; section	
	roads; open space and	of Glenavy Road	
	landscaping; access	from Penworth	
	roundabout on Glenavy	Green to	
	Road and associated	Ballymacash	
	realignment works; new	Road; mini	
	bus lay-by on Glenavy	roundabout at	
	Road; improvements to	Ballymacash	
	Glenavy Road/	Road	
	Brokerstown Road	11000	
	junction and Glenavy		
	Road/ Nettlehill Road/		
	Ballymacash Road mini		
	roundabout junction;		
	widening of part of		
	Brokerstown Road to		
	provide a new bus lay-by		
	facility for Ballymacash		
	Primary School;		
	cycle/footway		
	· · ·		
	connections; and		
LAOF/2010/1154/0	associated site works	Landa at Dlavia	No Decision
LA05/2018/1154/O	Proposed mixed use	Lands at Blaris	No Decision
(Lisburn City)	development to include	Lisburn (lands	
	new housing (1300	between	
	dwellings) and	existing M1	
	commercial floor space	Junction 8/	
	(770,000 sq. ft.) 1.6km	A101	
	M1-Knockmore link road,	roundabout and	
	riverside parkland and	Moira Road/	
	ancillary works	Knockmore	
		Road junction)	
LA05/2015/0041/F	Erection of 53 No	Lands at Blaris	Permission Granted
(Lisburn City)	dwellings (comprising a	Road Lisburn	
	mix of detached and	immediately	
	semi-detached dwellings	opposite and to	
	with garages, and	the south of	
	apartments), with below	Rivergate Lane	
	ground pumping station,	Lisburn	
	,		1

			T T
	associated landscaping, site and access works		
	and a car parking area to		
	facilitate access to the		
	adjacent Lagan Valley		
	Regional Park (Union		
	Locks) (Amended plans		
	and additional		
	information)		
LA05/2015/0845/RM	Mixed use development	Jordan's Mill Car	Permission Granted
(Lisburn City)	comprising 49	Park 24 Antrim	
	apartments, 4 retail units	Street Lisburn	
	and 3 offices with access		
	arrangements and		
	associated car parking		
	and landscaping		
	(Additional information /		
	amended drawings)		
S/2014/0732/F	Provision of new car park	Hillsborough	Permission Granted
(Hillsborough)	to serve Hillsborough	Castle	
	Castle and associated		
	vehicular access from		
	the A1		
LA05/2019/0019/F	Environmental	Hillsborough	Permission Granted
(Hillsborough)	improvements works	Forest Park	
	comprising the rationalisation and		
	extension of the existing car park, facilitated		
	through the removal of		
	the existing picnic area		
	and relevant trees.		
	Introduction of a		
	footpath, cycle stands,		
	replacement trees and		
	picnic tables		
LA05/2016/0927/PAN	Proposed new 430 space	Lands adjacent	PAN Acceptable
(Moira)	park & ride facility	to existing car	-
	-	park at Moira	
		Railway Halt.	
LA05/2018/0249/PAD	Park and Ride facility	At Moira Train	-
		Station	
Table correct as of 02 10 2			

Table correct as of 02-10-2019

4.0 EXECUTIVE SUMMARY OF LISBURN & CASTLEREAGH LOCAL TRANSPORT STUDY

Introduction

Chapter 1

4.1 This details the importance of the Local Transport Study (LTS) to integrate with the Council's Local Development Plan – Plan Strategy. The LTS presents a range of measures for walking, cycling, public transport and roads up to 2030, in addition to the linkages with the Regional Strategic Transport Network Transport Plan (RSTNTP). However, at this stage, the location of the transport measures are not described in detail. The detail and specific schemes will be added at LDP Local Plan Polices Stage, when land use zonings are identified. The section also details the study area to include the transport measures for the main settlements.

Chapter 2

4.2 This section provides the policy context that have informed the preparation of the LTS, including the draft Programme for Government; the Regional Development Strategy 2035; Ensuring a Sustainable Transport Future: A New Approach to Regional Transportation; Northern Ireland Changing Gear: A Bicycle Strategy for Northern Ireland; the Strategic Planning Policy Statement (SPPS) and the Local Development Plan and also the Council's Community Plan.

Chapter 3

4.3 This section outlines the Transport Evidence Baseline in the form of regional connectivity, accessibility and transport networks and refers to the Annex for details of the evidence in the form of maps, diagrams and tables including field work surveys.

Chapter 4

4.4 This section outlines forecasts in population growth and the increased demand for travel.

Chapter 5

4.5 This section outlines a summary of the Transport issues and opportunities from interpreting the Transport Evidence baseline including Regional connectivity; Accessibility to essential local services; Urban sustainable transport infrastructure in Lisburn City, Castlereagh Greater Urban Area, Carryduff, Hillsborough and Moira; Modal choice for journeys to work and education; Road networks and also Parking Provision.

Chapter 6

4.6 This chapter sets out the transport objectives. The Local Transport Study (LTS) was prepared by Dfl in consultation with the Council. The LTS does not propose identified schemes but introduces a framework against which future proposals will be delivered. The overall focus of the LTS at Plan Strategy stage is to improve transport connections for people, goods and services whilst protecting the environment.

The seven objectives to support the Plan Strategy are as follows:

• **Objective 1**: Enhance accessibility by road and public transport from the urban centres of Lisburn City, Castlereagh Greater Urban Area, Moira, Carryduff and Hillsborough to Belfast, Derry/Londonderry, gateways and hubs.

- **Objective 2**: Ensure viable public transport accessibility to essential services for people living in the Lisburn & Castlereagh Council area.
- **Objective 3**: Ensure there are attractive and safe active travel networks (walking and cycling) linking all existing and new residential, employment, retail and leisure developments in the urban areas of Lisburn City, Castlereagh Greater Urban Area, Dundonald, Moira, Hillsborough and Carryduff.
- **Objective 4**: Deliver high-quality public realm in the centres of Lisburn City, Castlereagh Greater Urban Area, Moira, Hillsborough and Carryduff, with reduced vehicle dominance, to make the towns attractive places to live and work and to improve safety for active travel modes.
- **Objective 5**: Enhance accessibility by sustainable modes of transport to the centres of Lisburn City, Castlereagh Greater Urban Area, Moira, Hillsborough and Carryduff to safeguard their viability.
- **Objective 6**: Enhance safety for all modes of transport and reduce the number and severity of casualties.
- **Objective 7**: Ensure our transport systems are resilient to climate change and well-maintained.

Chapter 7

4.7 This section provides discussion on transport options and presents Transport Measures to assist in the future development of the Council areas.

The eleven confirmed measures identified in the LTS are:

- 1. Improved inter-urban roads on key transportation corridors
- 2. Improved 'limited stop' bus services to key hubs (as defined in the RDS 2035)
- 3. Integration of passenger transport services including innovative transport models such as 'ride-share'
- 4. Maintained and improved rail services and connections
- 5. New urban road links and supporting sustainable transport infrastructure to facilitate key development funded by developer
- 6. Town Centre Parking Strategies including integrated management of long and short-stay spaces
- 7. Provision of improved walking facilities in towns
- 8. Improvements to existing cycle network and provision of a new network of attractive radial cycling routes in towns and greenways between towns
- 9. Traffic management schemes in urban areas to re-balance modal hierarchy
- 10. Implement safety measures to reduce collisions
- 11. Transport infrastructure to be designed, provided and maintained to 'best practice' standards to maximise performance at all times.

Chapter 8

4.8 This section concludes confirming the eleven measures as identified above.

5.0 Local Transport Study for Lisburn & Castlereagh (Dfl)

LOCAL TRANSPORT PLAN TRANSPORT STUDY



Lisburn & Castlereagh: Local Transport Study

Contents

1.	Intro	oduction	1
	1.1.	Purpose of Local Transport Study	1
	1.2.	Study Approach and Document Structure	2
	1.3.	The Study Area	4
	1.4.	Report Structure	7
2.	Poli	cy Context	9
	2.1.	Introduction	9
	2.2.	Planning Policy Context	9
	2.3.	Draft Programme for Government	11
	2.4.	The Regional Development Strategy 2035 – Building a better Future (RDS 2035)	12
	2.5. Approa	Ensuring a Sustainable Transport Future: A New Approach to Regional Transportation (New ach)	/ 13
	2.6.	Northern Ireland Changing Gear – A Bicycle Strategy for Northern Ireland	14
	2.7.	Exercise Explore Enjoy: A Strategic Plan for Greenways	14
	2.8.	Belfast Metropolitan Area Plan 2015	15
	2.9.	Belfast Metropolitan Transport Plan 2015	15
	2.10.	Interim Belfast Metropolitan Transport Plan	16
	2.11.	Lisburn and Castlereagh City Council Context	16
3.	Tran	sport Evidence Baseline	19
	3.1.	Transport Evidence Baseline	19
	3.2.	Integrated Land Use and Transport Planning	20
4.	Gro	wth and Development proposals	21
5.	Tran	sport Issues and Opportunities	23
	5.1.	Introduction	23
	5.2.	Regional Connectivity	23
	5.3.	Accessibility to Essential Local Services	24
	5.4. Moira,	Urban Sustainable Transport Infrastructure in Lisburn City, Castlereagh Greater Urban Area Carryduff and Hillsborough	a, 25
	5.5.	Modal Choice for Journeys to Work and Education	26
	5.6.	Road Network Speeds	28
	5.7.	Urban Road Collision History	29
	5.8.	Parking provision in Lisburn City, Moira, Carryduff and Hillsborough	30
	5.9.	Legacy Road Alignments and Other Protected Land	32
6.	Tran	sport Objectives	33
	6.1.	Introduction	33

	6.2.	Objectives	33
	6.3.	Alignment with Wider Strategy Aims and Objectives	37
7.	Asse	embly of the Transport Study	39
	7.1.	Introduction	39
	7.2.	General approach to assessment	39
	7.3.	Development of Options	39
	7.4	Assessment of options and selection of recommended Transport Measures	42
	7.5	Confirmation of Transport Measures Assessment against the Objectives	44
8	Con	clusion – the Transport Study	59
Α	. ANI	NEX – Transport Evidence Base	61
	Section	n 1 — Regional Connectivity by Road and Public Transport	64
	Section	n 2 – Urban Walking and Cycling Infrastructure and Bus Service	79
	Section	n 3 – Travel to Work Destinations	90
	Section	n 4 – Modal Choice for Journeys to Work and Education across the Council Area	93
	Section	n 5 – Road network speeds at peak and off-peak time periods	98
	Section	n 6 – Road Collision History	105
	Section	n 7 – Parking Provision	110

Lisburn City and Castlereagh Council Draft Transport Study

Figures

Figure 1-1 – BMTS Study Methodology Showing Approaches for BMUA and Outer Areas	3
Figure 1-2 – Lisburn & Castlereagh City Council Area	5
Figure 1-3 – Lisburn and Castlereagh City Council Key Characteristics Compared to NI Average	7
Figure 2-1 - Community Planning Vision, Themes and aims (Source: Lisburn and Castlereagh City	
Council – Community Plan)	18
Figure A-1 – OSNI Map of NI Road and Rail Transport Network	65
Figure A-2- Travel Time by Car from Lisburn City at AM Peak Speed	66
Figure A-3 – Travel Time by Car from Castlereagh Greater Urban Area at AM Peak Speed	67
Figure A-4 – Travel Time by Car from Dundonald at AM Peak Speed	68
Figure A-5 – Travel Time by Car from Moira at AM Peak Speed	69
Figure A-6 – Travel Time by Car from Carryduff at AM Peak Speed	70
Figure A-7 – Travel Time by Car from Hillsborough at AM Peak Speed	71
Figure A-8 – Travel Time by Public Transport from Lisburn City from 7:00am	72
Figure A-9 – Travel Time by Public Transport from Castlereagh Greater Urban Area from 7:00am	73
Figure A-10 – Travel Time by Public Transport from Dundonald from 7:00am	74
Figure A-11 – Travel Time by Public Transport from Moira from 7:00am [DN: Check map. It doesn'	't
look right] 75	
Figure A-12 – Travel Time by Public Transport from Carryduff from 7:00am	76
Figure A-13 – Travel Time by Public Transport from Hillsborough from 7:00am	77
Figure A-14 – Map of Travel Time by Public Transport from Lisburn and Castlereagh City Council to	O
Health Facilities during AM Peak	78
Figure A-15 – Pedestrian Infrastructure in Lisburn – Key Radial Footways by Width and Type	80
Figure A-16 – Pedestrian Infrastructure in Moira – Key Radial Footways by Width and Type	81
Figure A-17 – Pedestrian Infrastructure in Carryduff – Key Radial Footways by Width and Type	82
Figure A-18 – Pedestrian Infrastructure in Hillsborough – Key Radial Footways by Width and Type.	83
Figure A-19 – Cycling Infrastructure in Lisburn	84
Figure A-20 – Cycling Infrastructure in Moira	85
Figure A-21 – Cycling Infrastructure in Carryduff	86
Figure A-22 – Cycling Infrastructure in Hillsborough	87
Figure A-23 – Map of Town Bus Services in Lisburn	88
Figure A-24 – Map of Town Bus Services in Hillsborough	89
Figure A-25 – Percentage of Travel to Work Journeys from Lisburn City to other LGDs in 2011	91
Figure A-26— Percentage of Travel to Work Journeys from Metropolitan Castlereagh to other LGD:	s in
2011	92
Figure A-27 – Modal Choice for Journey to Work in Lisburn City and Metropolitan Castlereagh	94
Figure A-28– Modal Choice for Journey to Work by distance in Lisburn City and Metropolitan	
Castlereagh	95
Figure A-29 – Modal Choice for Journey to Education in Lisburn City and Metropolitan Castlereagh	.96
Figure A-30– Modal Choice for Journey to Education by distance in Lisburn City and Metropolitan	
Castlereagh	97
Figure A-31 –Average Off Peak Speeds (mph) for Roads in Lisburn and Castlereagh City Council	
Figure A-32 – Average Peak Speeds (mph) for Road in Lisburn	100
Figure A-33 – Average Peak Speeds (mph) for Road in Castlereagh Greater Urban Area	101

Figure A-34 – Average Peak Speeds (mph) for Road in Moira
Figure A-35 – Average Peak Speeds (mph) for Road in Carryduff103
Figure A-36— Average Peak Speeds (mph) for Road in Hillsborough104
Figure A-37 – Parking Provision Locations in Lisburn
Figure A-38 – Parking Provision Locations in Moira112
Figure A-39 – Parking Provision Locations in Carryduff113
Figure A-40 – Parking Provision Locations in Hillsborough
Tables
Table 1-1 - Lisburn & Castlereagh City Council Settlements and 20116
Table 1-2 – Lisburn and Castlereagh City Council Key Characteristics Compared to NI Average7
Table 6-1 - Alignment with Wider Strategy Aims and Objectives
Table A-1– Number of Road Traffic Casualties by Severity and Road User Type in Lisburn City, 2007-
2016
Table A-2– Number of Road Traffic Casualties by Severity and Road User Type in Metropolitan
Castlereagh, 2007-2016
Table A-3– Number of Road Traffic Casualties by Severity and Road User Type in Moira, 2007-2016
Table A-4– Number of Road Traffic Casualties by Severity and Road User Type in Carryduff, 2007-
2016
Table A-5 – Off-street Parking Provision by Spaces and Type in Lisburn City115
Table A-6 – Off-street Parking Provision by Spaces and Type in Moira117
Table A-7 – Off-street Parking Provision by Spaces and Type in Carryduff117
Table A-8 – Off-street Parking Provision by Spaces and Type in Hillsborough117
Table A-9 – On-street Parking Provision by Spaces and Type in Lisburn City118
Table A-10 – On-street Parking Provision by Spaces and Type in Moira118
Table A-11 – On-street Parking Provision by Spaces and Type in Hillsborough119

1. Introduction

Note: This Study is part of the Belfast Metropolitan Transport Plan Local Transport Study (BMTS). The BMTS has yet to be completed and therefore this study is provided in draft form. It will remain as a draft until the BMTS is finalised and until then it is subject to change. The Department has agreed that the Lisburn and Castlereagh City Council (LCCC) may use the Draft LCCC LTS as a technical supplement to the LCCC LDP Plan Strategy.

1.1. Purpose of Local Transport Study

- 1.1.1. The Department for Infrastructure (DfI) is working co-operatively with Councils across Northern Ireland to produce a new family of Local Transport Plans (LTP) to integrate with their Local Development Plans (LDP). These plans move through different stages, and increase in detail from an overall strategic direction, through to specific local policies and schemes.
- 1.1.2. The Belfast Metropolitan Transport Plan (BMTP) will be prepared by DfI in collaboration with the Councils that fall, at least in part within the Belfast Metropolitan Urban Area (BMUA) to inform their LDP Local Policies Plan (LPP). An initial BMTP Local Transport Study (BMTS) has been developed by DfI in collaboration with the BMTP Councils to inform their LDP Draft Plan Strategy stage.
- 1.1.3. As Lisburn and Castlereagh City Council (LCCC) falls within the BMTP area, the draft Lisburn and Castlereagh Local Transport Study (LTS) has been prepared by the Department for Infrastructure (Dfl) as part of the BMTS. The section of the LCCC area that falls within the BMUA is considered in more detail within the main body of the BMTS.
- 1.1.4. Throughout the development of the study, DfI has shared the evidence and drafts of the study at the earliest possible opportunity so that consideration of the emerging study could inform the Lisburn and Castlereagh Council Local Development Plan (LDP) Draft Plan Strategy stage.
- 1.1.5. The purpose of the BMTS is to set out an objective evidence-based assessment in relation to current and future transport issues in the context of the strategic direction set for transport in the draft PfG, the Councils' growth ambitions and future indicative transport measures required to facilitate Council growth ambitions during the LDP period to 2032 in the BMTP area. It will also ensure that the transport network and transport needs of the area are taken into account when planning for its future development. Whilst the transport elements are quite distinct in terms of the services they offer and benefits they bring, the key linkages with land-use planning will collectively help deliver on shared regional and local ambitions and outcomes.
- 1.1.6. The purpose of the LCCC LTS is to provide clarity on the transport measures that Dfl expect to deliver during the LDP period to 2032 in the Lisburn and Castlereagh area and to ensure

- that the transport network and transport needs of the Lisburn and Castlereagh area are taken into account in planning for its future development.
- 1.1.7. These transport measures are developed in the LTS in line with the draft Programme for Government, current government policies and with the direction of the Lisburn and Castlereagh City Council Community Plan, LDP Preferred Options Paper and emerging Draft Plan Strategy.
- 1.1.8. The LTS presents the range of measures for walking, cycling, public transport and roads for the period up to 2035.
- 1.1.9. At this point, in line with the LDP Plan Strategy stage, the location of the transport measures are not described in detail. Rather, the detail and specific schemes will be added at the later LDP Local Policies Plan stage, when land use zonings are identified. However in this LTS, it should be noted that the measures are illustrative only and do not represent a commitment to any particular scheme by the Department. In general terms the measures have been selected in order to ascertain the likely strengths and weaknesses of the modes of transport.

1.2. Study Approach and Document Structure

Approach

1.2.1. The methodology approach adopted by the BMTS is summarised in Figure 1.1 as a sequence of tasks.

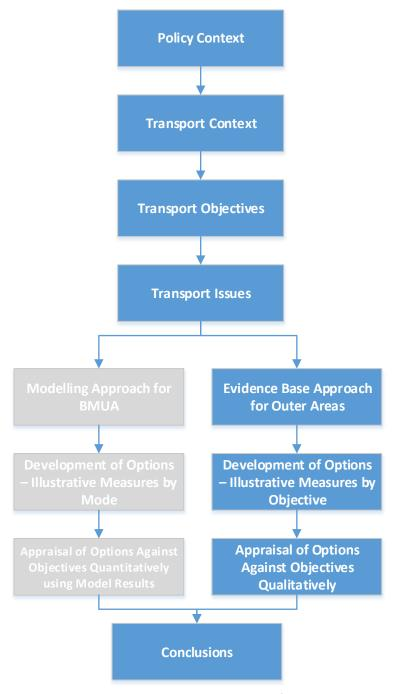


Figure 1-1 – BMTS Study Methodology Showing Approaches for BMUA and Outer Areas

- 1.2.2. The BMTP study area encompasses five councils that fall, at least in part within the BMUA. The councils that make up the BMTP area are:
 - Antrim and Newtownabbey Borough Council (ANBC);
 - Ards and North Down Borough Council (ANDBC);
 - Belfast City Council (BCC);
 - Lisburn and Castlereagh City Council (LCCC); and,
 - Mid and East Antrim Borough Council (MEABC).

1.2.3. Two separate approaches have been used in the BMTS depending on where the transport measures occur. Within the BMUA, a modelling approach has been taken as shown in grey in Figure 1.1. As this LTS relates primarily outside the BMUA, a transport evidence base has been produced and an objective review of the evidence provides a qualitative narrative on the potential transport options.

Technical Annex

- 1.2.4. This document includes by a technical annex which includes detail relating to the towns within the Council area.
- 1.2.5. The remainder of this chapter considers the general characteristics of the council area before outlining the structure of the report.

1.3. The Study Area

Lisburn & Castlereagh City Council

1.3.1. The Lisburn & Castlereagh City Council LTS is aligned to the Lisburn & Castlereagh City Council area, as shown in Figure 1.2.

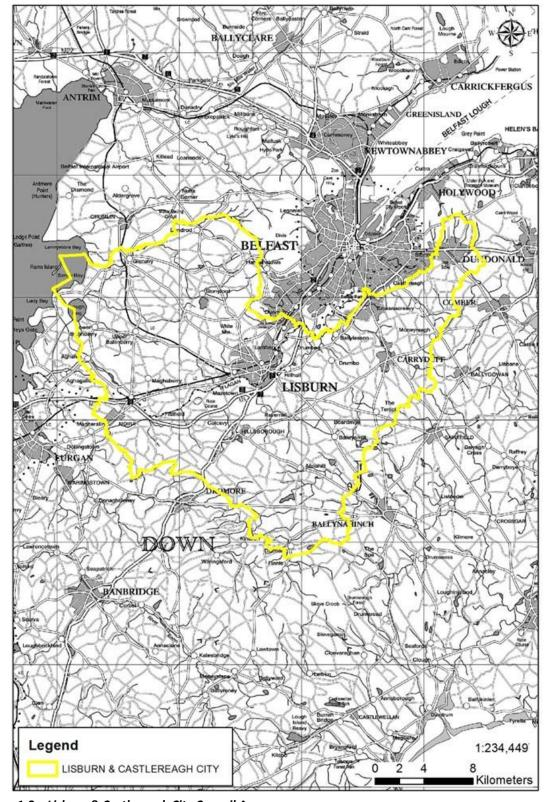


Figure 1-2 – Lisburn & Castlereagh City Council Area

1.3.2. Lisburn & Castlereagh City Council has several settlements with Castlereagh Greater Urban Area³, Lisburn City and Lisburn Greater Urban Area comfortably the largest among them. The next largest settlements of Carryduff, Moira and Hillsborough and Culcavy are much smaller. Further detail on the settlements within the council area are summarised in Table 1.1.

Table 1-1 - Lisburn & Castlereagh City Council Settlements and 2011

SETTLEMENT	USUAL RESIDENTS			
SETTLEWIENT	2011			
Castlereagh Greater Urban Area	55,857			
Lisburn City	45,370			
Lisburn Greater Urban Area	31,186			
Carryduff	6,961			
Moira	4,591			
Hillsborough and Culcavy	3,952			
Maghaberry	2,450			
Glenavy	1,784			
Milltown	1,499			
Moneyreagh	1,384			
Annahilt	1,051			
Dromara	1,006			
Lower Ballinderry	917			
Aghalee	873			
Drumbeg	817			
Stoneyford	605			
Ravernet	554			
Other	26016			
Total	134841			

1.3.3. Figure 1.3 summarises a number of the area's key demographic and transport- related characteristics and expresses these in terms of their percentage variation from Northern Ireland (NI) average. The full details are provided in Table 1.2.

³ Castlereagh Greater Urban Area refers to the former Metropolitan area south east of Belfast City Council area stretching from Dundonald to Newtownbreda.

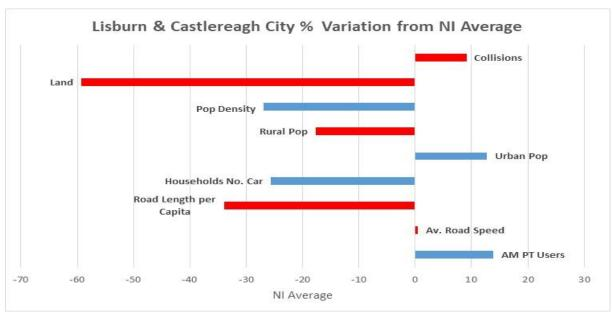


Figure 1-3 – Lisburn and Castlereagh City Council Key Characteristics Compared to NI Average

	Council	NI Average	% Variation from Average
Pop 30 mins of Town AM PT (%)	78	68	14
Average Road speed (km per hr)	62.09	61.79	0
Road length per capita (km)	0.01	0.02	-34
Households No Car (%)	15.26	20.51	-26
Urban Population (%)	65.41	58.01	13
Rural Population (%)	34.59	41.99	-18
Pop Density	2.68	3.66	-27
Land in Hectares	50279	123,294	-59
Fatal and Serious Collision Rate Per 100k	48.9	44.8	9

1.3.4. Lisburn & Castlereagh City Council is a geographically small council as measured by area and measures 50,279 ha in area compared to the NI average of 123,294 ha. Its population density is approximately 2.7 persons per hectare compared to the NI average of 3.7 and 65% of the population live in towns of 5,000 or more compared to the NI average of 58%. The Council area has therefore a predominately urban population and as a result only 35% of the population live in rural areas. The small area is related to the low road length per capita which is 0.01km compared the NI average of 0.02km. The urban nature of the roads leads to road speeds which are in line with the NI average. Settlements within the Council area are highly accessible by public transport, with 78% of the population within a 30 minute bus/rail journey, compared to the NI average of 68%. Only 15% of households in the Council area do not own a car compared to the NI average of 21%.

1.4. Report Structure

1.4.1. The structure of the LTS is as follows:

- Chapter 2 provides the Policy Context that outlines the principal policies and strategies that have informed the preparation of the LTS;
- Chapter 3 outlines the Transport Evidence Baseline in the form of regional connectivity, accessibility and transport networks;
- Chapter 4 outlines population growth and development proposals;
- Chapter 5 outlines a summary of the Transport issues and opportunities as developed from an interpretation of the Transport Evidence baseline;
- Chapter 6 presents the Transport Objectives which have been developed in light of the strategic policy context and local LCCC issues and direction as set by the Community Plan, the Preferred Option Paper and the emerging Draft Plan Strategy;
- Chapter 7 commences with a discussion of transport options and assesses their merits before presenting the recommended Transport Measures.
- Chapter 8 summarises the conclusions of the Transport Study and the recommended measures.

2. Policy Context

2.1. Introduction

- 2.1.1. The LCCC Council's Community Plans set out the Council's ambitions and the LDP process aims to map out the delivery of these ambitions. The Council has published a Preferred Options Paper (POP), an initial plan preparation consultation paper designed to stimulate debate and encourage feedback on key issues of strategic significance which are likely to influence the direction of the LDP.
- 2.1.2. The LDP Plan Strategies (LDP PS) will set out a vision and strategic objectives of the councils with the expectation of being achieved by 2032, for the benefit of the entire community. The LDP PS will go through Independent Examination by the Planning Appeals Commission (PAC).
- 2.1.3. Similarly, the PfG sets out the former Northern Ireland Executive's wider ambitions to address the major social, economic and environmental issues affecting all sections of society.
- 2.1.4. In addition to the PfG, there are a number of strategic planning and transport policies developed by DfI which set the context for this LTS, namely:
 - The Regional Development Strategy 2035 Building a Better Future;
 - Ensuring a Sustainable Transport Future: A New Approach to Regional Transportation; and
 - Northern Ireland Changing Gear A Bicycle Strategy for Northern Ireland.
- 2.1.5. These strategic documents are NI-wide and all Council areas are required to take full cognisance of their content and to plan accordingly.
- 2.1.6. This LTS has been developed to support the achievement of both the objectives set out in the above documents, and also the objectives of the Council's Community Plan.

2.2. Planning Policy Context

Reform of local government & development planning

- 2.2.1. Reform of the Northern Ireland planning system came into operation on 1st April 2015. The unitary system where all planning powers rested with the Department of the Environment was replaced by a new two-tier systems model of delivery, with Local Government District Councils being made responsible for a number of planning functions including local planmaking, development management and planning enforcement.
- 2.2.2. Within this system central government (DfI) has responsibility for regional planning policy, the determination of regionally significant planning applications, called-in applications, and planning legislation. It also provides oversight, guidance for councils, audit, governance and

performance management functions. In addition to this DfI continues to be the competent authority for transport.

Strategic Planning Policy Statement for Northern Ireland – Planning for Sustainable Development (SPPS)

- 2.2.3. The SPPS was published in September 2015 and is a statement of the government's policy on important planning matters that should be addressed across Northern Ireland. It reflects expectations for delivery of the planning system.
- 2.2.4. The document consolidates the 20 separate Planning Policy Statements (PPSs) into one document, and sets out strategic subject planning policy for a wide range of planning matters. It sets out the core planning principles to underpin delivery of the two-tier planning system with the aim of furthering sustainable development.
- 2.2.5. The SPPS identifies a number of regional strategic objectives for transportation and land-use planning as follows:
 - promote sustainable patterns of development which reduce the need for motorised transport, encourages active travel, and facilitate travel by public transport in preference to the private car;
 - ensure accessibility for all, with the needs of people with disabilities and others whose mobility is impaired given particular consideration;
 - promote the provision of adequate facilities for cyclists in new development;
 - promote parking policies that will assist in reducing reliance on the private car and help tackle growing congestion;
 - protect routes required for new transport schemes including disused transport routes with potential for future reuse;
 - restrict the number of new accesses and control the level of use of existing accesses onto Protected Routes; and
 - promote road safety, in particular for pedestrians, cyclists and other vulnerable road users.
- 2.2.6. Transport accessibility is considered to be a key strand throughout the SPPS. The SPSS must be taken into account in the preparation of LDPs and in the determination of planning applications. The SPPS also recommends that councils undertake local transport studies to identify transportation and land use planning issues to be addressed through the delivery of LDPs. This is to have consideration of transport infrastructure (as related to development proposals / land use zoning) such as new transport schemes, walking, cycling and car parking.
- 2.2.7. This approach is in accordance with the stated aim of the SPPS contained within the Regional Development Strategy 2035 (RDS 2035) with regard to transportation "to secure improved integration with land-use planning". In addition, Section 3 of Part 2 of the Planning Act (Northern Ireland) 2011 (the Act) refers to the "survey of the district" and the requirement from councils to keep under review matters which may be expected to affect the

development of its district or the planning of that development, including "the communications, transport system and traffic of the district" (Section 3 (2) (d)).

Local Development Plans

- 2.2.8. Part 2 of the Act places a statutory requirement on each council to prepare an LDP for its district. An LDP consists of two separate development plan documents, covering the council district:
 - a Plan Strategy (PS) which will set out the council's vision, objectives and growth strategy for the area along with strategic policies; and
 - a Local Policies Plan (LPP) which will set out the council's detailed policies in relation to the development and use of land in its district.
- 2.2.9. The PS is produced first with scrutiny at the independent examination stage. The LPP is prepared subsequently to be consistent with the PS. As an initial task, each council is also required to prepare and publish a Preferred Options Paper (POP) which sets out for consultation purposes:
 - a series of options for dealing with the key issues in the plan;
 - evidence to appraise the different issues and options; and
 - the council's preferred options and its justification for selecting/recommending its preferred approach.
- 2.2.10. The BMTP councils have all completed this initial task by publishing their POPs. Each of the POPs include direct references to transport in the documents' objectives. The objective can be categorised as economic, social or environmental.
- 2.2.11. Common transport themes run through the five POPs including the promotion of sustainable transport including public transport and active travel as well as forms of management the city/town centre demand for private vehicles such as parking restraints. In addition, there is an acceptance within the documents that growth should be focused within the existing cities/towns where levels of sustainable transport provision is infrastructure is generally higher.
- 2.2.12. In terms of sustainability, the growth aspirations across the BMTP area have the potential to produce a greater number of trips and careful mitigation will be needed to reduce the number undertaken by private car. The complementary investment in green transport and Active Travel would be critical in ensuring sustainable long-term development.

2.3. Draft Programme for Government⁴

2.3.1. The Draft PfG framework of the former NI Executive focuses on improving wellbeing for all through tackling disadvantage and driving economic growth. The draft PfG is outcomesbased and is focused on impact at a whole population level, rather than a list of activities or

⁴ Outgoing Ministers have given cover to proceed with the policy direction set by the last Executive in the draft PfG, consequently, Departments are continuing to deliver public services in line with the policy direction in the draft PfG.

- inputs. The ambitions contained in the PfG will only be realised through sustained collaboration, across organisational and sectoral boundaries.
- 2.3.2. The PfG identifies 12 strategic outcomes of societal wellbeing, supported by 49 indicators. Outcomes Delivery Plans have been developed for each of these, setting out the key actions to support delivery of PfG outcomes.
- 2.3.3. In respect of transport infrastructure and connectivity the Dfl's main contribution to the PfG is through:
 - Outcome 11: We connect people and opportunities through our infrastructure; and
 - Outcome 2: We live and work sustainably protecting the environment.
- 2.3.4. The key focus of Outcome 11 is the importance of physical connectivity as a key enabler of economic growth and social cohesion. Outcome 2 has a focus on protecting the environment while supporting wider economic growth and social cohesion objectives. Under this framework Dfl is directly responsible for delivery of two transport related PfG indicators: Dfl's key priorities and the focus of delivery plans under this outcome is improving journey time on key economic corridors and increasing use of public transport, walking and cycling.
- 2.3.5. In delivering progress towards this PfG outcome DfI seeks to ensure that investment in our transport infrastructure supports economic and social progress while seeking to minimise the harmful effects generated by motorised traffic through congestion and pollution on the environment and on health. Enhancing the flow of traffic on key routes between population centres is a key enabler of economic growth, reduces environmental hotspots as result of traffic congestion and benefits individual road users. In isolation, however, road improvements will also drive an increase in road traffic, generating further congestion and poorer air quality. Incentivising more sustainable and efficient ways of travelling such as walking, cycling and public transport will reduce traffic congestion and encourage healthier, more environmentally sustainable lifestyles which will be of wider benefit.
- 2.3.6. It is understood that variations in the rural / urban settlement balance across NI will provide variations in the challenges and opportunities for Councils in delivering progress towards PfG outcomes. Nevertheless, the ability of DfI to contribute to the successful delivery of PfG will be reliant on the concerted and collaborative efforts of delivery partners working in partnership with DfI.
- 2.4. The Regional Development Strategy 2035 Building a better Future (RDS 2035)
- 2.4.1. The RDS 2035, published March 2012, is a long-term plan to deliver the spatial aspects of the PfG. The RDS 2035 recognises the need for balanced sub-regional growth and importance of key settlements as centres for growth and investment.

- 2.4.2. The RDS 2035 includes Regional Guidance (RG) to "deliver a balanced approach to transport infrastructure" and Regional Guidance 2 (RG2) which will allow the region to remain competitive in the global market in a sustainable manner. The focus of this guidance is on managing the use of road and rail space and how we can use our network in a better, smarter way.
- 2.4.3. In particular, the RDS 2035 recognises the need to maximise the potential of the Regional Strategic Transport Network (RSTN) to enhance accessibility to towns; to help build an integrated regional economy; facilitate tourist travel including improving connections to key tourism sites; and reduces where possible, unsuitable traffic into towns.
- 2.4.4. The RDS 2035 contains a Spatial Framework and Strategic Planning Guidelines based on focusing development in gateways (such as ports and airports), hubs and clusters (such as key towns and cities), and prioritising the improvement of the main transport corridors that form the regional transportation network. The RDS identifies Lisburn City as part of the Belfast Metropolitan Urban area. It recognises the benefits Lisburn gains from its geographical location at the meeting point of the Belfast/Dublin economic corridor and the East/West transport corridor.
- 2.5. Ensuring a Sustainable Transport Future: A New Approach to Regional Transportation (New Approach)
- 2.5.1. The New Approach, published April 2012, sets out proposals for regional transportation beyond 2015. It was developed to complement the RDS 2035.
- 2.5.2. The New Approach sets out three High Level Aims for transportation, each of which is supported by a number of Strategic Objectives these are outlined below:

A. Support the Growth of the Economy

1: Improve connectivity within the region
2: Use road space and railways more efficiently
3: Better maintain transport infrastructure
4: Improve access in our towns and cities
5: Improve access in rural areas
6: Improve connections to key tourism sites

B. Enhance the quality of life for all

7: Improve Safety 8: Enhance Social Inclusion 9: Develop transport programmes focused on the user

C. Reduce the Environmental Impact of Transport

10: Reduce Greenhouse gas emissions from transport 11: Protect biodiversity 12: Reduce water, noise and air pollution

2.6. Northern Ireland Changing Gear – A Bicycle Strategy for Northern Ireland

2.6.1. The bicycle strategy, published August 2015, outlines the ambition to transform cycling in Northern Ireland over a 25 year period. The strategy's vision for cycling in Northern Ireland is for:

"A community where people have the freedom and confidence to travel by bicycle for every day journeys"

- 2.6.2. The document identifies a number of objectives which have been set to guide the delivery of the bicycle strategy. These are:
 - Making urban areas in Northern Ireland more accessible for people using the bicycle improvements to cycling infrastructure will enable more people to access facilities in our urban centres by bicycle or by multi modal journeys.
 - Improve opportunities for social interaction 22% of households in Northern Ireland do not have access to a car/van. Improved cycling infrastructure enhances the travel opportunities for those who don't have access to a car/van. Perhaps more importantly, cycling is a social form of transport. It allows people to interact and engage with their surroundings, their community and their neighbours. This can help build a sense of community and contribute to personal well-being and social inclusion.
 - Improvements in public health increased levels of bicycle use have both direct (personal fitness) and indirect (improvements to air quality) benefits for public health.
 - Increase safety for people using the bicycle this includes reducing the proportion involved in collisions and increasing the 'feel safe' factor for people riding a bicycle.
- 2.6.3. The bicycle strategy outlines how a comprehensive network of bicycle facilities should be developed, including a focus on urban networks where detailed proposals for infrastructure should be outlined and delivered alongside specific behaviour change initiatives and campaigns. In the urban areas, radial routes (primary routes) and quiet routes should be developed to form a comprehensive hierarchical network. The bicycle strategy also highlights the role that greenways can play in a comprehensive network.
- 2.6.4. The Bicycle Strategy outlines a 3 Pillar Approach, based around Build (infrastructure, design, cycle parking and safety), Support (education and training, safety and security, legibility and mapping), and Promote (respect and understanding, marketing and flagship events and schemes).

2.7. Exercise Explore Enjoy: A Strategic Plan for Greenways

2.7.1. In November 2016 Dfl published it greenways strategy entitled "Exercise Explore Enjoy: A Strategic Plan for Greenways". The documents provides a vison for "A region where people have ready access to a safe traffic free environment for health, active travel and leisure".

- 2.7.2. The strategy sets out the plans for a network of greenways, connecting towns and cities to the villages and countryside from east to west and north to south across all eleven councils.
- 2.7.3. The document identifies 3 classifications of greenway routes that should be explored;
 - Primary Greenway Network to provide long distance connectivity;
 - Secondary Greenway Network to provide wider access to greenways; and,
 - Community Paths to provide doorstep opportunities to connect local communities to their local green space and neighbouring communities.

2.8. Belfast Metropolitan Area Plan 2015

- 2.8.1. The Belfast Metropolitan Area Plan 2015 (BMAP) remains unadopted. The Draft Belfast Metropolitan Area Plan is therefore referred to here as the most relevant land use plan. The Draft BMAP was prepared in parallel with the (non-statutory) Belfast Metropolitan Transport Plan (BMTP) to ensure that as far as possible the plans are mutually supportive. In this respect the land use locations in the Plan were closely linked with the priorities and proposed transport investment in BMTP, outlined separately below.
- 2.8.2. In developing BMTP attention was paid to improving accessibility to key strategic sites and regeneration areas identified by the RDS and progressed by the draft Plan. In addition the Plan took into account the land use requirements of transportation infrastructure by identifying protection lines for planned transport schemes and abandoning protection for schemes which were no longer to be implemented
- 2.8.3. The Draft Plan includes two Transport Policies:
 - TRAN 1 Parking Standards within Areas of Parking Restraint. These standards were expected to be varied only in appropriate circumstances and on the basis of empirical evidence.
 - TRAN 2 Publicly Owned Off-street Surface Car Parks within City and Town Centres. This effectively required parking supply levels to be maintained following the re-use of existing central car parks.

2.9. Belfast Metropolitan Transport Plan 2015

- 2.9.1. The Belfast Metropolitan Transport Plan 2015 (BMTP 2015) is non statutory and was prepared by the then Department for Regional Development as a technical supplement for the Draft BMAP and unadopted BMAP 2015. The BMTP 2015 includes a phased and costed implementation programme of transport schemes to 2015. The implementation of these proposals was subject to detailed economic appraisal, funding availability and statutory processes.
- 2.9.2. BMTP included schemes arranged along four modal themes:
 - Walking and Cycling such as walking corridors and cycle routes;
 - Public Transport such as bus and rail schemes;

- Highway such as road schemes; and
- Management measures such as parking controls or traffic management used to control traffic and influence travel demands and patterns.
- 2.9.3. Whilst many of the core objectives of the BMTP 2015 remain relevant, the wider strategic framework has changed with the publication of the RDS 2035 and a new RTS and therefore BMTP 2015 is considered outdated. Therefore schemes and transportation initiatives included in the BMTP 2015 will require further consideration as part of the development of the new Belfast Metropolitan Transport Plan which will accompany the Local Policies Plan

2.10. Interim Belfast Metropolitan Transport Plan

- 2.10.1. The Interim Belfast Metropolitan Transport Plan set out a short term framework for the planning and delivery of transport infrastructure in and providing access to Belfast City Centre covering the period from 2017 to 2020. The framework was prepared by the Department in consultation with Belfast City Council with the aim of ensuring an integrated approach in the development of transport infrastructure and services supporting the regeneration of Belfast City Centre in line with wider strategic objectives as set out in the draft PfG and supported by the Belfast Agenda. In this context, the framework presented a 'refresh' of the policies and schemes set out in the BMTP.
- 2.10.2. The Framework aimed to ensure a joined-up approach between the Department as the transport authority and Belfast City Council as the planning authority in the development of Belfast City Centre. In particular it seeked to ensure clarity as to both the major transport priorities and the strategic focus of transport policy and investment.
- 2.10.3. While the Interim BMTP was concerned with developments and transport infrastructure within Belfast City Centre, in order to influence travel choices to the city centre, the framework also commented on the balance of commuter priorities on the major radial corridors which deliver commuters to and from the City Centre.

2.11. Lisburn and Castlereagh City Council Context

POP

- 2.11.1. Lisburn & Castlereagh City Council published their Preferred Options Paper (POP) in March2017. The Council proposed a concise vision, shared with the Community Plan:
 - "An empowered, prosperous, healthy and inclusive community."
- 2.11.2. The POP identifies six Strategic Objectives that clearly encompass the areas of economy, environment and social advancements:
 - Enabling Sustainable Communities & Delivery of New Homes;
 - Driving Sustainable Economic Growth;
 - Growing our City, Town Centres, Retailing & Offices;
 - Promoting Sustainable Tourism, Open Space & Recreation;

- Supporting Sustainable Transport and Other Infrastructure; and,
- Protecting and Enhancing Built and Natural Environment.
- 2.11.3. The objective, Supporting Sustainable Transport and Other Infrastructure includes direct support for specific road schemes such as the Knockmore to M1 link and the M1 to A1 link. It also states that the LDP should provide the means to promote, influence and deliver a shift to more sustainable travel modes. The objective gives rise to a number of specific Preferred Options:
 - Retain a number of key transportation infrastructure schemes;
 - Retain a number of Key Park & Ride and identify new Park & Ride / Park & Share sites;
 - Promote Active Travel in new development; and,
 - Protect and develop safe, shared and accessible Greenways.
- 2.11.4. Other transport-related options are found within the other Strategic objectives:
 - Enabling Sustainable Communities & Delivery of New Homes
 - Focus future housing growth in Lisburn City and retain the existing settlement hierarchy – hence maximising the use of existing transport infrastructure
 - Driving Sustainable Economic Growth
 - Redesignate the Blaris Major Employment Zoning as a Mixed Use site –
 potentially providing short distance journeys but also creating significant
 additional commuting traffic on the M1 to Belfast; and,
 - Retain designation of the Maze Lands as a Strategic Land Reserve of Regional Importance – providing the potential for significant additional commuting and goods vehicle flows on the M1.
 - Growing our City, Town Centres, Retailing and Offices
 - Extend the existing City Centre Boundary of Lisburn City Centre providing additional potential for growth in the most accessible locations; and,
 - Extend District and Local Centre Boundaries of Forestside and Dundonald providing additional potential for growth in currently accessible locations.
 - Enhancing the Built & Natural Environment
 - Retain the existing policy-led approach with regards to the protection and enhancement of Built Heritage Assets and Natural Assets and identify new Assets and designations – possibly impacting on the assessment of new physical infrastructure.

Community Plan

- 2.11.5. The Lisburn & Castlereagh City Council 2030 Community Plan sets out the vision for "an empowered, prosperous, healthy, safe and inclusive community."
- 2.11.6. The shared values and principles which underpin this vision are sustainable development, equality and participation. These themes are fundamental in guiding the emerging vision and strategic objectives of the Local Development Plan and the Local Transport Study.



Figure 2-1 - Community Planning Vision, Themes and aims (Source: Lisburn and Castlereagh City Council – Community Plan)

3. Transport Evidence Baseline

3.1. Transport Evidence Baseline

- 3.1.1. Figure 1.3 and Table 1.2 in Section 1 Introduction, have provided a demographic and transport context for the Lisburn & Castlereagh City Council area, noting in particular its mix of urban and rural areas. This section introduces a more detailed transport evidence baseline for the Lisburn & Castlereagh City Council area.
- 3.1.2. The evidence is presented in the form of maps, diagrams and tables provided in Annex 1. The evidence has been gathered from a range of standard published sources including the 2011 Census, Translink public transport timetables, and Police Service NI statistics, in addition to analytical analyses undertaken by the Department and fieldwork surveys on behalf of the Department. The evidence baseline focuses on the performance of the transport networks and features accessibility and modal choice.

3.1.3. Annex 1 presents the following in turn:

- Regional connectivity from Lisburn City, Castlereagh Greater Urban Area, Moira, Carryduff and Hillsborough by road and public transport what time is required to travel to the economic centres and travel gateways of Northern Ireland?
- Accessibility to health services by public transport from across the Council area to what degree do current rural bus services allow residents of the rural areas to reach essential health facilities?
- Urban walking and cycling infrastructure in Lisburn City, Castlereagh Greater Urban Area, Moira, Carryduff and Hillsborough how well developed are the current networks?
- Local urban bus services in Lisburn City, Castlereagh Greater Urban Area, Moira, Carryduff and Hillsborough to what degree do they provide coverage for urban residents?
- Travel to work journeys where do residents of Lisburn & Castlereagh City Council work?
- Modal choice for journeys to work and education across the Council area how far do people travel to work and school / college and what mode of travel do they use?
- Road network speeds at peak and off-peak time periods to what degree is the road network congested?
- Road collision history in Lisburn City, Castlereagh Greater Urban Area, Moira, Carryduff and Hillsborough how many people are injured or killed on roads and streets in the towns and which modes are most vulnerable?
- Parking provision in Lisburn City, Castlereagh Greater Urban Area, Moira, Carryduff and Hillsborough how many parking spaces are there in the town centres, where are they located, whether they are in public or private ownership, what tariffs are in place and how many spaces are designated for disabled use?

3.1.4. Interpretation of the evidence and identification of transport issues and opportunities are described in the Section 5 – Transport Issues and Opportunities.

3.2. Integrated Land Use and Transport Planning

- 3.2.1. The integration of land-use and transport planning processes provides a unique opportunity to combine the shared regional and local ambitions which are set out in the PfG and also in the Community Plan and LDP.
- 3.2.2. The integration of land use and transport planning has the potential to reduce the need for travel, make better use of existing transport infrastructure and ensure that new transport infrastructure and services are effective, efficient and minimise their impacts on the environment.
- 3.2.3. Integration is especially important in urban areas where there are practical choices to be made in terms of the location and type of development that may have substantial knock-on impacts on local environments and hence travel behaviour. In general terms, stronger city centres and greater development densities along public transport corridors can increase the use of sustainable and active travel modes. Conversely, dispersed development and low densities, whilst generally not adding to city centre traffic congestion, tend to further increase car dependency.

4. Growth and Development proposals

- 4.1. The LCCC POP foresees a population increase of 18,413 and approximately 13,300 new houses required over the period 2015 2030. The proposed allocation of housing would locate the majority of the new houses in the main settlement of Lisburn City, with the remainder allocated between the smaller towns, villages, small settlements and the countryside. Additional population, new houses and households will lead to increases in the demand for travel. This gives rise to the following transport issues:
 - Addressing additional congestion which would be created by an increase in private cars.
 Our urban road network is already congested at peak times whilst relatively few people choose to walk, cycle or use public transport.
 - Additional demand for travel needs to be minimised through land-use planning and sustainable infrastructure provided to reduce growth in road traffic. In all cases the consideration of safety for all road users will be a primary concern.
 - Housing growth within the main towns is the most integrated land-use and transport
 planning solution. It offers the greatest opportunity to minimise congestion, social
 exclusion, air quality problems and increase walking and cycling. However, it is recognised
 that where there are committed housing sites which have planning permission or where
 development is ongoing, the ability to provide alternative modes of travel as part of any
 current development control process may be more difficult to achieve.
 - Outside Lisburn City and Castlereagh Greater Urban Area, most settlements are located
 on the public transport network. Those that have frequent and direct bus services to
 Lisburn City or Belfast offer the best locations for sustainable transport opportunities,
 offering people an alternative to the private car. These should be the focus of most new
 housing (and taking into account the Housing Evaluation Framework, RDS) outside
 Lisburn City and Castlereagh Greater Urban Area.
 - Houses in the countryside are unlikely to contribute to a meaningful shift towards alternative transport modes. However, where houses can be located within easy walking distance of existing bus routes, this may help minimise the potential for social exclusion.
- 4.2. The potential for increasing social inclusion is magnified by the predicted differential ageing effect and the growth in people living alone. The proportion of over 65's is expected to increase to 22% by 2030.
- 4.3. The Preferred Options Paper proposes that 6,500 new jobs may be required over the Plan period. Employment land would be allocated primarily to Lisburn with the balance in the urban centres of Castlereagh Greater Urban Area and Carryduff.

- 4.4. The transport impacts differ according to the type of employment and are generally as follows:
 - Service industry, such as a business park, would generate a relatively high number of people movements and a primary concern should be its accessibility by public transport, walking and cycling.
 - Manufacturing would require a balance concerning accessibility for employees and the traffic impacts of heavy goods vehicles carrying materials and finished goods to and from the site.
- 4.5. However, in both cases it should be noted that the location, and in particular its distance from residential areas will dictate whether accessibility by walking and cycling is practical and whether public transport becomes the primary consideration for employee accessibility. In all cases the consideration of safety for all road users will remain a primary concern.

5. Transport Issues and Opportunities

5.1. Introduction

- 5.1.1. This section provides an interpretation of the Evidence Baseline and proposes issues and opportunities for transport measures to be considered for inclusion in the Draft Transport Study.
- 5.1.2. The following are dealt with in turn:
 - Regional connectivity from Lisburn City, Castlereagh Greater Urban Area, Moira, Carryduff and Hillsborough by road and public transport
 - Accessibility to essential local services by public transport from across the Council area
 - Urban walking and cycling infrastructure and bus services in Lisburn City, Castlereagh Greater Urban Area, Moira, Carryduff and Hillsborough
 - Modal choice for journeys to work and education across the Council area
 - Road network speeds at peak and off-peak time periods
 - Road collision history in Lisburn City, Castlereagh Greater Urban Area, Moira, Carryduff and Hillsborough
 - Parking provision in Lisburn City, Castlereagh Greater Urban Area, Moira, Carryduff and Hillsborough
 - Legacy Road Alignments

5.2. Regional Connectivity

- 5.2.1 Lisburn City, Castlereagh Greater Urban Area, Dundonald, Moira, Carryduff and Hillsborough are well connected by road to Belfast, Newry, Larne and Warrenpoint by the Key Transport Corridors. The settlements are also relatively well connected by road to western transport gateways such as Enniskillen and Londonderry. Journey times are reasonable on account of the settlements' locations and the provision of dual carriageway roads.
- 5.2.2 Widening and an upgrade to the A26 between Moira and Nutts Corner would improve travel times from Moira and other settlements to Belfast International Airport.
- 5.2.3 Public transport travel times are dependent on the bus network coverage and timetable integration. The Goldline 'limited-stop' bus network is important in providing attractive travel times across the Council area. The M1, A1 (Belfast Newry) and A3 (Lisburn Moira) corridors improve connectivity to Lisburn City and Belfast. The A24 (Saintfield Road) and A55 (Knock Dual Carriageway) corridors improve connectivity to Castlereagh Greater Urban Area and Belfast. The A3 corridor improves connectivity to Moira and the A7 and A24 corridors improve connectivity to Carryduff. Unlike car travel times, the pattern of public transport travel times are unevenly distributed. Journey times to northerly and westerly locations in Northern Ireland are relatively long due to the need for interchange in central Belfast.

- 5.2.4 From Lisburn City, Castlereagh Greater Urban Area, Dundonald, Moira, Carryduff and Hillsborough, journeys of up to 1 hour extend throughout the Council area and also to neighbouring Council areas. Travel times to Belfast from each of these settlements are up to 1 hour. By comparison, travel times to Londonderry are 2.5 3.0 hrs hours, as shown in Figures A.8 A.13 (Annex 1).
- 5.2.5 In Lisburn City, Castlereagh Greater Urban Area, Dundonald, Moira, Carryduff and Hillsborough, and at strategic locations along the routes, park and ride facilities have a role to play in encouraging the use of Goldline bus services for longer journeys into Belfast. These facilities may be especially important for residents of smaller towns and villages and outlying rural areas.

5.3. Accessibility to Essential Local Services

- 5.3.1 Figure A.14 shows accessibility by public transport to health facilities. The maps show that there is reasonably good accessibility to health services in the morning peak period.
- 5.3.2 Figure A.14 shows that people living on the bus and rail routes have travel times of less than 20 minutes. Accessibility is provided by bus services scheduled to provide access to work and education in Lisburn City, Castlereagh Greater Urban Area, Moira, Carryduff and Hillsborough settlement centres, and to a lesser degree, the smaller settlements.
- 5.3.3 The frequency of bus and rail services from towns/villages to the main urban centres of Lisburn City, Castlereagh Greater Urban Area, Moira, Carryduff and Hillsborough varies. Bus services from some settlements are good and operate throughout the day on a regular basis, whereas services to other smaller or outlying settlements are generally limited to peak periods and the midday. In addition, the public transport catchment area is reasonably good, with only the more outlying areas of the Council having no access to health services.
- 5.3.4 Any rationalisation of health facilities could result in substantial increases in journey time which may effectively put these services out of reach for residents outside the main towns, without access to private car. Also any reductions in rural bus services could have a direct detrimental impact on these residents. Any additional residential development in rural areas not currently on a bus route will add directly to the number of people who have no access to essential local services except by private car.
- 5.3.5 It is important to note that the viability of rural bus networks is an NI-wide policy issue for DfI and other statutory transport providers and is the subject of separate current work. The findings and recommendations will be fed back to the Local Transport Plan and LDP processes.

5.4. Urban Sustainable Transport Infrastructure in Lisburn City, Castlereagh Greater Urban Area, Moira, Carryduff and Hillsborough

Lisburn City

- 5.4.1 Figure A.15 shows details of the pedestrian infrastructure in Lisburn. The length of radial road within the development limit in Lisburn totals 47.3 km. A length totalling 4.2 km does not have footways. There is consistent provision of dropped kerbs at breakpoints and approximately half of the footway exceeds 2.5 m in width.
- 5.4.2 Within Lisburn town centre there are 177 crossing facilities for pedestrians and cyclists. The most common form of provision are pedestrian signals (50%) followed by pedestrian refuges islands (23%).
- 5.4.3 Figure A.19 shows cycling infrastructure in Lisburn. 13.9 km of cycle network is provided, of which 5.1 km is traffic free cycle route. There are 41 advance cycle stop lines and 44 cycle parking spaces.
- 5.4.4 There would appear to be gaps in the provision of sustainable transport infrastructure in Lisburn, particularly a lack of cycle network.
- 5.4.5 There are 9 town centre bus services operating in Lisburn as shown in Figure A.23. They operate on a frequency of 2-6 per weekday and 1-2 per day at the weekend.

Moira

- 5.4.6 Figure A.16 shows details of the pedestrian infrastructure in Moira. The length of radial road within the development limit in Moira totals 2.8 km. A length totalling 0.3 km does not have footways. Whilst there is consistent provision of dropped kerbs at breakpoints, only a small length of footway exceeds 2.5 m in width.
- 5.4.7 Within Moira town centre there are 11 crossing facilities for pedestrians and cyclists. The most common form of provision are pedestrian refuges. There are also 3 signalised pedestrian crossings.
- 5.4.8 Figure A.20 shows cycling infrastructure in Moira. No cycle network is provided, however 4 cycle parking facilities provide a total of 8 cycle parking spaces.
- 5.4.9 There would appear to be significant gaps in the provision of sustainable transport infrastructure in Moira including missing footway sections and a lack of cycle network.

Carryduff

5.4.10 Figure A.17 shows details of the pedestrian infrastructure in Carryduff. The length of radial road within the development limit in Carryduff totals 19.2 km. A length totalling 11.1 km does not provide footways. The provision of dropped kerbs at breakpoints is largely consistent, and only a small length of footway does not exceed 2.5 m in width.

- 5.4.11 Within Carryduff town centre there are over 11 crossing facilities for pedestrians and cyclists. The most common form of provision is at signal controlled traffic junctions. There are also 5 pedestrian refuges.
- 5.4.12 Figure A.21 shows details of the cycling infrastructure in Carryduff. There is 3.44 km of cycle network infrastructure in Carryduff as follows:
 - 3.3 km shared cycleway / pedestrian footway
 - 0.14 km advisory cycle lane.
- 5.4.13 There would appear to be gaps in the provision of sustainable transport infrastructure in Carryduff, particularly in terms of the lack of footways provided for pedestrians. Also the cycle network provided is predominantly (96%) shared cycle way / pedestrian footway.

Hillsborough

- 5.4.14 Figure A.18 shows details of the pedestrian infrastructure in Hillsborough. The length of radial road within the development limit in Hillsborough totals 11.4 km. A length totalling 3.1 km does not have footways. Whilst there is consistent provision of dropped kerbs at breakpoints, only 2.5 km of footway exceeds 2.5 m in width.
- 5.4.15 Within Hillsborough town centre there are only 2 crossing facilities for pedestrians and cyclists. Both of which take the form of pedestrian refuges.
- 5.4.16 Figure A.22 shows cycling infrastructure in Hillsborough. No cycle network is provided, however 6 cycle parking facilities provide a total of 12 cycle parking spaces.
- 5.4.17 There would appear to be significant gaps in the provision of sustainable transport infrastructure in Hillsborough including missing footway sections and a lack of cycle network.
- 5.4.18 One town centre bus service operates in Hillsborough as shown in Figure A.24. The service operates 3 times per weekday and once per day at the weekend

5.5. Modal Choice for Journeys to Work and Education

Introduction

- 5.5.1 The 2011 census results for journey to work present a summary of movements between Council areas. As reported at 2011, it is possible to inspect the results for the old Lisburn and Castlereagh Council areas separately, as shown in Figures A.25 and A.26 respectively. These show that a high proportion of employed residents in both Lisburn (40.8%) and Castlereagh (58.9%) work in Belfast. Whilst Castlereagh is a relatively small employment centre, a high proportion of Lisburn residents (40.2%) work within the Lisburn area.
- 5.5.2 The 2011 census results also allow contrasts to be drawn between Lisburn & Castlereagh City Council and Northern Ireland (NI) in terms of travel behaviour, differentiating between working adults and school children and students.

Results

- 5.5.3 Figure A.27 shows that the use of sustainable modes in Lisburn & Castlereagh is below the NI average for journeys to work with 14% walking, cycling or using public transport compared to 16% across NI. It is notable that the number of short journeys (less than 2km) in Lisburn & Castlereagh that use active modes (walking and cycling) matches the NI average of 36%, as shown in Figure A.28.
- 5.5.4 As shown in Figure A.29, Lisburn & Castlereagh the use of sustainable modes for journeys to education is below the NI average with 43% walking, cycling or using public transport compared to 52% across NI. It was notable that the number of short journeys completed using active travel was 43% which is almost the same as the NI average of 44%, as shown in Figure A.30. This differential is repeated for the next shortest journeys (2km to less than 5km) where 7% use active modes compared to 9% in NI. This may be explained in part by the area's urban nature having a higher proportion of shorter journeys.
- 5.5.5 Comparing journeys to education and work presents a stark contrast in terms of use of public transport. Public transport accounts for 27% of journeys to education, but only 7% to work. It is notable that 43% of the shortest (less than 2km) education journeys are made by active travel whilst the greatest share is car passenger (48%). This suggested that there is potential for a significant reduction in car "drop-off" journeys to school.

Conclusions

- 5.5.6 The 2011 census concludes that Lisburn & Castlereagh has similar levels of active travel modes compared to NI averages and these apply even when comparisons are limited to short journeys to education. In Lisburn & Castlereagh 45% of journeys to work less than 2km are made by single occupancy cars. Therefore there appears to be considerable potential to increase the number of journeys made by walking and cycling to work. This may require new improved infrastructure, picking up on the conclusions of the previous section and a continued emphasis on road safety for vulnerable road users. Land-use planning should therefore seek to encourage residential development within the existing urban area to reduce travel distances. Ideally residential development should be located in proximity to existing centres of employment and schools and convenient to existing radial routes and existing walking and cycling infrastructure.
- 5.5.7 The 2011 census for Lisburn & Castlereagh also shows that public transport is popular for children and student journeys to place of education, presumably where it is provided on a statutory and subsidised basis to a small number of largely centralised locations. However, public transport is low for adult journeys to work which tend to be more widely distributed and where fares are generally not subsidised. Therefore there appears to be potential for additional use of buses for journeys to work to town centre locations provided fares can be made attractive. Land-use planning should therefore seek to encourage employment development in town centres where practical.

5.6. Road Network Speeds

Introduction

5.6.1 An investigation of road network efficiency has been undertaken by inspection of estimates of actual vehicular speeds calculated from global positioning system data sourced by commercial telematics sources (INRIX). The data was collected between October 2013 and 2015 and is available for peak (7 – 9am and 4 – 7pm) and offpeak (9am – 4pm) periods.

Results

- 5.6.2 The off-peak speeds have been inspected for the road network which extends over the Lisburn & Castlereagh City Council area as this is considered most appropriate for most interurban journeys including commercial traffic. Figure A.31 shows that in general terms the A road network, consisting of the A3 Lisburn Road, A24 Saintfield Road, A7 Belfast Road between the principal towns operates at speeds between 31 and 50mph except where it passes through settlements.
- 5.6.3 Peak period speeds have been considered in the urban areas of Lisburn City, Castlereagh Greater Urban Area, Moira, Carryduff and Hillsborough as this will highlight congestion on journeys to and from work.
- 5.6.4 Speeds in the urban area of Lisburn City, in Figure A.32, show speeds along some sections of the main radials exceed 31mph and generally reflect the 40mph or 50mph speed restrictions which are in place along each radial while some other sections of the main radial routes are less than 30mph. Speeds decrease to 30pmh or less along the inner lengths of the radial routes. Speeds at the principal junctions within the development limit then decrease to 20mph or less.
- 5.6.5 Figure A.33 shows peak speeds in the urban area of Castlereagh. Within the development limit, speeds along the A55 corridor generally between 31 and 51mph and reflect the 50mph speed restriction in place along this dual carriageway. Speeds along the outer length of the A20 are 35 40mph and then decrease to less than 30mph towards in the inner lengths of the radial route in line with the speed restrictions. Speeds at the principal junctions are 20mph or less. Speeds along the A20 at the primary accesses to the Ulster Hospital are 20mph or less.
- 5.6.6 Speeds in the urban area of Moira, in Figure A.34, show a general pattern of decreasing speed toward the centre of the town. Speeds along the A3 corridor approaching Moira exceed 30mph and speeds along the A3 corridor to the north are less than 30mph. In general terms, speeds drop to less than 30mph on the inner lengths relating approximately to the 30mph speed restricted area and drop further to 20mph or less at the principal junction in the town centre. There is only one radial route in Moira connecting the north east and south west of the town centre.

- 5.6.7 Speeds in the urban area of Carryduff, in Figure A.35, show a general pattern of decreasing speed toward the centre of the town. Speeds on the main radials are less than 51mph. Also speeds along some sections of the A24 Saintfield Road exceed 40mph and this mirrors the 50mph speed restriction along the northern portion of the A24 Saintfield Road. In general terms, speeds drop to less than 30mph in the 30mph speed restricted zone. At the principal junctions in the town centre, speeds drop further to 20mph or less.
- 5.6.8 Speeds in the urban area of Hillsborough, in Figure A.36, show a general pattern of decreasing speed toward the centre of the town. In general terms, speeds within the Hillsborough area are fall between 16 30mph which reflects the 30mph speed restriction. At some junctions in the town centre, speeds drop further to 20mph or less.

Conclusions

- 5.6.9 In general terms traffic speeds are consistent with the road class and level of development. On the principal inter-urban network roads are generally either dual or single-carriageways. Recorded average speeds typically exceed 51mph, except where roads pass through settlement centres. In these instances average road speeds generally reflect the speed restrictions in place.
- 5.6.10 In the urban areas of Moira and Carryduff speeds reduce in line with the urban restrictions of 30mph. Traffic progression is controlled by the throughput of the principal junctions in the town centre which reduces peak speeds to less than 20mph. The A3 in Moira and the convergence of the A7, A24 and B178 in Carryduff are a focus for traffic in both settlements.

5.7. Urban Road Collision History

Introduction

5.7.1 An investigation of road collision history has been undertaken of the urban areas of Lisburn City, Castlereagh Greater Urban Area, Moira and Carryduff using PSNI records dated between 2007 and 2016, with particular attention given to latest period 2012 - 2016. Consideration has been given to the type of road user, the severity of the casualties and the location of the collision in seeking to draw general conclusions. The results are presented in Table A.1 – A.4 for the four settlements.

Results

5.7.2 In Lisburn City between 2012 and 2016, there were a total of 62 people seriously injured of which 22 were pedestrians and 4 were cyclists. Of the 6 Lisburn City fatalities, 1 was a pedestrian and 1 was a cyclist. The pattern is similar in Castlereagh Greater Urban Area, where a total of 51 people were seriously injured of which 15 were pedestrians and 6 were cyclists. Of the 3 Castlereagh Greater Urban Area fatalities, 1 was a pedestrian. The pattern is similar in Moira, where a total of 2 people were seriously injured of which 1 was a cyclist. The 1 fatality in Moira was a pedestrian. By comparison in Carryduff, where a total of 14 people were seriously injured only 1 was a pedestrian. The 1 fatality in Carryduff was neither a pedestrian nor a cyclist but rather a motor vehicle user.

5.7.3 The collisions are predominately distributed on the rural road network in Lisburn City, Castlereagh Greater Urban Area, Moira and Carryduff. There is also a focus at the road junctions where conflicts between traffic flows and with crossing pedestrians and cyclists naturally occur.

Conclusions

- 5.7.4 Collisions in Lisburn City, Castlereagh Greater Urban Area, Moira and Carryduff predominately involve motor vehicles. In general, these collisions result in slight injuries to the driver or passengers.
- 5.7.5 The application of engineering, enforcement and education methods all have a role in minimising urban road casualties. It is of particular importance that there is mutual respect between all road users.

5.8. Parking provision in Lisburn City, Moira, Carryduff and Hillsborough

Introduction

5.8.1 An investigation of existing public car parking provision has been undertaken by surveying and recording the location of all on-street and off-street spaces in the town centres of Lisburn City, Moira and Carryduff in 2017.

Results

- 5.8.2 The results for Lisburn City are shown in Figure A.37 and Tables A.5 and A.9. The surveys show that Lisburn City centre provides a total of 3,680 off-street parking spaces of which 1,324 spaces are publicly owned and 2,356 spaces are privately managed. Of the 13 public car parks, 6 are free and 7 require payment. Of the 11 privately operated car parks, 6 are free and 5 require payment. Overall in Lisburn City, 44 47% of all off-street spaces are occupied during the weekday and 35% during the weekend (Saturday). A number of public and privately operated car parks are typically full during the weekday which shows there are a lack of available spaces for parking users in these car parks.
- 5.8.3 The results for Moira are presented in Figure A.38 and Tables A.6 and A.10. The town centre of Moira has a total of 92 public on-street parking spaces. All of the on-street spaces are free, however 48 have day time restrictions (generally 1 hour no return in 1 or 2 hours) and 44 are unrestricted. The on-street spaces are generally the most conveniently located to town centre services. A total of 59 free off-street parking spaces are provided at 1 publicly owned car park in Moira. A further 185 off-street spaces are provided at 2 privately operated car parks near to Moira rail station. Occupancy surveys showed that overall 98 102% of all off-street spaces in Moira are occupied during the weekday.
- 5.8.4 The results for Carryduff are presented in Figure A.39 and Table A.7. The town centre of Carryduff has a total of 404 privately owned off-street parking spaces; it was noted no onstreet parking is provided in the town centre. Of the off-street spaces, all are free.
- 5.8.5 The results for Hillsborough are presented in Figure A.40 and Tables A.8 and A.11. The town centre of Hillsborough has a total of 174 public on-street parking spaces. All of the on-street

spaces are free, however 65 have day time restrictions (generally 1 hour no return in 1 or 2 hours) and 109 are unrestricted. The on-street spaces are generally the most conveniently located to town centre services. A total of 48 free off-street parking spaces are provided at 1 publicly owned car park in Hillsborough. A further 56 off-street spaces are provided at 1 privately operated car parks at Ballynahinch Street.

Conclusions

- 5.8.6 In Lisburn City, short stay car parks are located in the city centre with long stay car parks situated towards the periphery of the city centre. This encourages all day/long stay parkers to park in peripheral sites, whilst maintaining space availability in central parking areas for retail users, visitors etc.
- 5.8.7 Public parking provision in Moira is typically full during the weekday. Parking provision at the rail station is also full. There are proposals to expand parking provision at the rail station which would increase space availability at the station and potentially reduce parking problems experienced in the town centre.

5.9. Legacy Road Alignments and Other Protected Land

- 5.9.1. Legacy Road Alignments and other transport related schemes with associated protected lands exist in the extant Local Development Plans within the study area. They are regarded as undeveloped alignments/areas identified in previous Local Development Plans that have been protected from development. While not all alignments/schemes will be retained in the future, they should remain protected until more detailed consideration is given to each alignment at the LDP Policy Plan/LTP stage when zoning and scheme level detail will be provided.
- 5.9.2. In some cases these alignments may first appear out of line with current policy and some schemes will not progress in the form previously planned or not at all. However, these alignments will be retained until the Local Policies Plan when they will be reviewed in conjunction with individual zoning considerations and consequently dropped or retained as they could have potential alternative uses such as for active travel routes.

6. Transport Objectives

6.1. Introduction

- 6.1.1 This chapter sets out the transport objectives. This has been undertaken following careful consideration of the existing strategic policy context and the preferred options identified in the LCCC POP, as outlined in Chapter 2.
- 6.1.2 It is important that Lisburn City, Castlereagh Greater Urban Area, Dundonald, Moira, Carryduff and Hillsborough are developed in a way which enables people to have options, other than driving, to access key services such as work, education, health or leisure. This requires a rebalancing of transport provision in conjunction with the new Local Development Plan to ensure that all modes of transport play their part.
- 6.1.3 This rebalancing must recognise the need for long-term stability and maintenance of the network and hence must play to the natural strengths of each mode of transport. For example, in general, public transport must focus on travel to and from urban centres where there is a 'critical mass' of key services and travel demand. Similarly walk and cycle must provide safe and attractive local connectivity to challenge the presumption of car travel for short journeys. Roads standards should be in balance with the economic role of the traffic carried whilst care should be taken to ensure vehicles do not dominate town centres and hence reduce vital place-making opportunities.

6.2. Objectives

6.2.1 The development of the Transport Objectives has considered strategic policy documents (PfG, RDS, RTS and NI Changing Gear) whilst also reflecting LCCC's themes emerging from the POP and Community Plan.

Draft Transport Study Objectives

Objective 1	
Enhance accessibility by road and public transport from the urban centres of Lisburn City, Castlereagh Greater Urban Area, Moira, Carryduff and Hillsborough to Belfast, Londonderry, gateways and hubs.	Social (i), (iv) Economic (ii), (iii) Environment (v)

6.2.2 One of the Programme for Government high level indicators for transport is to improve travel times on key inter-urban economic corridors. The outworking of this will be to provide attractive limited-stop bus services focused on inter-urban journeys made on the key

economic corridors linking the gateways and hubs identified in the Regional Development Strategy. Further identification of these services will be developed as part of the Local Policies Plan.

Objective 2	
Ensure viable public transport accessibility to	Link to POP
essential services for people living in the Lisburn &	Social (i)
Castlereagh Council Area.	Economic (ii), (iii)
	Environment (v)

6.2.3 It is important that everyone can access essential services such as work, education, health or food shops. Whilst private car may be the preferred mode of travel for those people who own one, it should be possible to access these services without a private car However, standard bus services are not financially viable where there is not a 'critical mass' of passengers. The Transport Study and Plan will therefore seek to identify a range of possible innovative public transport options for the area, which although not currently developed, may be deliverable within the lifetime of the plan, subject to NI-wide transport policy. This will take account of the location of current and future essential services.

Objective 3	
Ensure there are attractive and safe active travel networks (walking and cycling) linking all existing	Link to POP
and new residential, employment, retail and leisure developments in the urban areas of Lisburn City, Castlereagh Greater Urban Area, Dundonald, Moira,	Social (i), (iv) Economic (ii), (iii) Environment (v), (vi)
Hillsborough and Carryduff.	

- 6.2.4 Creating higher density, mixed use places will require transport investment to be fully aligned with the Growth Strategy set out by Lisburn & Castlereagh City Council.
- 6.2.5 Although still in the development stages, by working closely with the Council it is intended that growth will focus on the large urban centres of Lisburn City, Castlereagh Greater Urban Area, Moira, Carryduff and Hillsborough. This will effectively maximise the capacity of the existing urban bus services and enhance the development of active travel networks and will facilitate the improvement of these networks.
- 6.2.6 It is considered that development should be located in areas which have good accessibility.

 This will enable residents to access facilities which are within walking and cycling distances

and have the option to use bus services for longer journeys. In general the scale of Lisburn City, Castlereagh Greater Urban Area, Moira, Carryduff and Hillsborough are such that the full development area is within a convenient cycling distance (approximately 2 miles or 10 minutes) to the respective urban centre. Similarly almost all residential areas within the development limits are within walking range of the centre of the town (approximately 1 mile or 20 minutes).

6.2.7 In finalising planning permission for all new development it will remain a requirement to ensure the provision of safe transport infrastructure for all users.

Objective 4

Deliver high quality public realm in the centres of Lisburn City, Castlereagh Greater Urban Area, Moira, Carryduff and Hillsborough, with reduced vehicle dominance, to make the towns attractive places to live and work and to improve safety for active travel modes.

Link to POP

Social (i), (iv) Economic (ii), (iii) Environment (v), (vi)

6.2.8 Indicator 25 of the Programme for Government focuses on increasing the proportion of journeys made by walking, cycling and public transport. This will a require a change in modal demands in urban areas by reducing private car travel whilst providing safer infrastructure which will encourage and support an increase in walking, cycling and public transport use. Journeys to and within the town centre, where there is critical mass of demand, offer the greatest potential for walking and cycling and public transport. The transport infrastructure in town centres also merit special priority in terms of place-making.

Objective 5

Enhance accessibility by sustainable modes of transport to the centres of Lisburn City, Castlereagh Greater Urban Area, Moira and Carryduff and Hillsborough to safeguard their viability. **Link to POP**

Social (i), (iv) Economic (ii), (iii) Environment (v), (vi)

6.2.9 Lisburn City, Castlereagh Greater Urban Area, Dundonald, Moira, Carryduff and Hillsborough settlement centres offer a broad range of services such as health, banking, shopping and leisure which meet the needs of their residents and the Lisburn & Castlereagh City Council area. By improving transport infrastructure and hence accessibility between and within our towns it is considered that the role of these town centres will be strengthened, supporting their development and vitality. Development in close proximity to town centres should be

focussed on walking and cycling networks and public transport, reducing the need for car use and contributing to the place making responsibilities placed on the council.

Objective 6	
Enhance safety for all modes of transport and	Link to POP
reduce the number and severity of casualties.	Social (i)
	Environment (v)

6.2.10 By improving transport infrastructure and encouraging a greater awareness of road safety and other road users it is considered that the number and severity of collisions and casualties can be reduced.

Objective 7	
	Link to POP
Ensure our transport systems are resilient to	
climate change and are well maintained.	Social (i)
	Economic (iii)
	Environment (v), (vi)

6.2.11 The Programme for Government focuses on improving transport connections for people, goods and services whilst protecting our natural environment. This will require a shift to more sustainable modes of transport such as walking, cycling and public transport, particularly for longer journeys, and a reduction in private car usage. Reduced demand on the road network will improve journey times, reduce emissions, increase efficiency and improve the health of residents living in the Council area through increased levels of exercise.

6.3. Alignment with Wider Strategy Aims and Objectives

- 6.3.1 Table 6.1 shows how the LTS Objectives align with Wider Strategy Aims and Objectives of the following documents;
 - Draft Programme for Government (PfG)
 - The Regional Development Strategy 2035 Building a better Future (RDS)
 - Ensuring a Sustainable Transport Future: A New Approach to Regional Transportation (New Approach)
 - Northern Ireland Changing Gear A Bicycle Strategy for Northern Ireland (NI Bicycle Strategy)
 - The Lisburn & Castlereagh City Council 2030 Community Plan (LCCC Community Plan)
 - Lisburn & Castlereagh City Council published their Preferred Options Paper (LCCC POP)

Table 6-1 - Alignment with Wider Strategy Aims and Objectives

LTS Objective	PfG	RDS	New Approach	NI Bicycle	LCCC	LCCC POP
				Strat	Commu	
				egy	nity	
					Plan	
Objective 1: Enhance accessibility by road and	Outcome 13	RG2	Objective 1	Objective 2	Objective 2	Objective 1
public transport from the centre of Lisburn City,	Indicator 23		Objective 2			Objective 2
Castlereagh Greater Urban Area, Moira,	Indicator 25		Objective 5			Objective 3
Carryduff and Hillsborough to Belfast,			Objective 6			Objective 4
Londonderry, gateways and hubs.			Objective 8			Objective 5
Londonderry, gateways and mass.			Objective 9			
			Objective 12			
Objective 2: Ensure viable public transport	Outcome 13	RG2	Objective 1	Objective 2	Objective 1	Objective 1
accessibility to essential services for people	Indicator 23		Objective 5	Objective 3	Objective 2	Objective 2
living in Lisburn & Castlereagh Council Area.	Indicator 25		Objective 8		Objective 3	Objective 3
			Objective 9			Objective 5
Objective 3: Ensure there are attractive and safe	Outcome 2		Objective 1	Objective 1	Objective 1	Objective 1
active travel networks (walking and cycling)	Indicator 25		Objective 4	Objective 2	Objective 3	Objective 2
linking all existing and new residential,			Objective 6	Objective 3	Objective 4	Objective 3
employment, retail and leisure developments in			Objective 7	Objective 4	Objective 5	Objective 4

the urban areas of Lisburn City, Castlereagh			Objective 8			Objective 5
Greater Urban Area, Dundonald, Moira,			Objective 9			Objective 6
Carryduff and Hillsborough.			Objective 10			
			Objective 11			
			Objective 12			
Objective 4: Deliver high quality public realm in	Outcome 2	RG2	Objective 2	Objective 1	Objective 1	Objective 1
the centres of Lisburn City, Castlereagh Greater	Indicator 25		Objective 6	Objective 2	Objective 2	Objective 2
Urban Area, Moira, Carryduff and Hillsborough,			Objective 7	Objective 3	Objective 3	Objective 3
with reduced vehicle dominance, to make the			Objective 8	Objective 4	Objective 4	Objective 4
towns attractive places to live and work and			Objective 9		Objective 5	Objective 5
improve safety for active modes.			Objective 10			Objective 6
improve safety for active modes.			Objective 11			
			Objective 12			
Objective 5: Enhance accessibility by sustainable	Outcome 13	RG2	Objective 1	Objective 1	Objective 1	Objective 1
modes of transport to the centres of Lisburn	Indicator 23		Objective 2	Objective 2	Objective 2	Objective 2
City, Castlereagh Greater Urban Area, Moira,	Indicator 25		Objective 4		Objective 4	Objective 3
Carryduff and Hillsborough to safeguard their			Objective 6		Objective 5	Objective 4
viability.			Objective 10			Objective 5
Objective 6: Enhance safety for all modes of	Outcome 7		Objective 7	Objective 4	Objective 6	Objective 1
transport and reduce the number and severity	Indicator 23					Objective 5
of casualties.						
		200				
Objective 7: Ensure our transport systems are	Outcome 2	RG2	Objective 2		Objective 2	Objective 1
resilient to Climate Change and are well	Indicator 23	RG9	Objective 3		Objective 4	Objective 3
maintained.	Indicator 25		Objective 10			Objective 5
			Objective 11			Objective 6
			Objective 12			

7. Assembly of the Transport Study

7.1. Introduction

- 7.1.1 This section presents the assessment of transport options and the conclusions of the Transport Study for Lisburn & Castlereagh City Council. The conclusions have been reached by comparing a number of different Transport Measures using a standard objectives-based approach. Alternative transport options are assessed against the objectives identified earlier in order to identify a recommended set of Transport Measures. The following sequence of processes are described in turn:
 - General approach to assessment
 - Development of options
 - Assessment of options and selection of Indicative Transport Measures
 - Confirmation of Transport Measures Assessment against the objectives

7.2. General approach to assessment

- 7.2.1 The previous sections have presented the context and provided a set of objectives for local transport development in Lisburn & Castlereagh City consistent with the Community Planning and LDP processes. These objectives are used to assess alternative options and recommend a set of Indicative Transport Measures.
- 7.2.2 This objectives-based approach is considered consistent with the "New Approach to Regional Transportation" and suited to the outcome-based approach being applied across policy making in NI, particularly as the objectives have been formulated to take account of the draft PfG Outcomes. The approach is also preferred to a "problems- based" approach that might tend to simply replicate past strategies and measures and make the achievement of new objectives and outcomes particularly difficult.

7.3. Development of Options

- 7.3.1 The development of options is initiated by the consideration of the objectives:
 - Objective 1: Enhance accessibility by road and public transport from the centres of Lisburn City, Castlereagh Greater Urban Area, Moira, Carryduff and Hillsborough to Belfast, Londonderry, gateways and hubs.
 - **Objective 2:** Ensure viable public transport accessibility to essential services for people living in the Lisburn & Castlereagh Council Area.
 - Objective 3: Ensure there are attractive and safe active travel networks (walking and cycling) linking all existing and new residential, employment, retail and leisure developments in the urban areas of Lisburn City, Castlereagh Greater Urban Area, Moira, Carryduff and Hillsborough.

- Objective 4: Deliver high quality public realm in the centres of Lisburn City, Castlereagh Greater Urban Area, Moira, Carryduff and Hillsborough, with reduced vehicle dominance, to make the towns attractive places to live and work and to improve safety for active modes.
- Objective 5: Enhance accessibility by sustainable modes of transport to the centres of Lisburn City, Castlereagh Greater Urban Area, Moira and Carryduff to safeguard their viability.
- **Objective 6:** Enhance safety for all modes of transport and reduce the number and severity of casualties.
- **Objective 7:** Ensure our transport systems are resilient to climate Change and are well maintained.
- 7.3.2 **Objective 1 summarised as External Accessibility,** is specific in requiring improvements in both road and public transport and in identifying the precise locations which focus improvements on the Key Transport Corridors (KTC). The potential options appear to be:
 - Capacity improvements on inter-urban trunk roads
 - Improved 'limited-stop' bus services to key hubs
 - Park & Ride and Park & Share also have complementary roles in improving local access or increasing vehicle occupancy respectively
 - Maintained and improved rail connections.
- 7.3.3 **Objective 2 summarised as Public Transport Accessibility,** essentially focuses on rural bus services and connections to essential services such as, for example, health, food shops and banks. The potential options deliverable within the lifetime of the plan appear to be:
 - Maintained or improved Ulsterbus rural services
 - Alternative Ulsterbus rural operations including integration with 'limited-stop' services
 - Integrated public transport services including innovative transport models such as 'ride-share'
 - Land-use policy changes which focus residential development in towns
 - New or improved public transport serving new developments funded by the developer
 - Alternative models of delivery of essential services including mobile services and use of the internet which will improve access to services while removing the requirement to make a journey.
- 7.3.4 **Objective 3 summarised as Urban Active Travel Networks,** focuses on safe and attractive walking and cycling connections to areas of residential, employment, retail and leisure uses. The potential options appear to be:
 - Provision of improved walking facilities in towns
 - Provision of improved cycle parking provision in towns
 - Provision of a network of attractive cycling routes in towns
 - o Focus on radial routes
 - Local improvements which together provide longer routes

- 7.3.5 There are other options which relate to how this infrastructure is provided and at additional locations such as:
 - For new developments, walk and cycle infrastructure both within the development and linking to existing or planned networks are provided by the developer
 - Improvements to existing greenways and the provision of new greenways between towns as outlined in the DfI Exercise Explore Enjoy: A Strategic Plan for Greenways document.
 - 7.3.6 **Objective 4 summarised as High Quality Public Realm in town centres,** generates a number of largely complementary transport options:
 - Measures to reduce the volume of traffic, including strategic through traffic, in Lisburn City Centre and the Town Centres
 - City/Town Centre Parking Strategies for each urban centre that reduce circulating traffic searching for parking spaces
 - Traffic management schemes that remove traffic routes through the town centre
 - Priority to be given to pedestrians in moving to and around town centre streets
 - Pedestrianisation of town centres
 - 7.3.7 **Objective 5 summarised as Accessibility to Town Centres,** generates a number of quite different transport options:
 - Measures to reduce the volume of traffic, including strategic through traffic, in Lisburn City Centre and the Town Centres
 - Traffic management measures to reduce travel times to town centres by all sustainable modes
 - Public Transport improvements options and identified against Objective 2
 - Improved walking and cycling options identified against Objective 3
 - City/Town Centre Parking Strategies that encourage short stay parking in central areas
 - New urban road links (and supporting sustainable transport infrastructure) to facilitate key development funded by developer
- 7.3.8 **Objective 6 summarised as Safety.** The potential options appear to be:
 - Implement road safety measures to reduce collisions
 - Improved walking and cycling options identified against Objective 3
 - Priority to be given to pedestrians in moving to and around town centre streets
 - The provision of strategic and community greenways
 - Traffic management schemes that remove traffic routes through the town centre
- 7.3.9 **Objective 7 summarised as Resilience.** The potential options appear to be:
 - Ensure transport infrastructure is designed and provided to current 'best practice' standards regarding extreme weather events
 - Ensure transport infrastructure is maintained to 'best practice' standards to maximise performance at all times and that whole life costs are minimised.
 - Application of modern technology to provide passengers with increased service standards; real time information, integrated ticketing systems, integrated timetable information

7.4 Assessment of options and selection of recommended Transport Measures

Objective 1: External Accessibility

- 7.4.1 The following options **are progressed** as feasible within the LTS time frame of 2032 and consistent with the objectives.
 - Improved inter-urban roads on KTC with complementary Park and Share
 - Capacity improvements on inter-urban trunk roads have the potential to induce further commuting flows by private car which would operate against wider objectives to encourage modal shift to public transport. Therefore these are not currently progressed but will be considered as part of the RSTN Transport Plan and / or using the transport model as part of the wider Belfast Metropolitan Transport Plan.
 - Improved 'limited-stop' bus services to key hubs with complementary Park and Ride
 - Maintained and improved rail connections
 - The Knockmore rail line would appear to have the potential to offer substantial additional transport capacity. However, the rail network has a number of capacity 'bottlenecks' which arise from a combination of infrastructure and operational issues. Consideration of the re-opening and subsequent use of the Knockmore line will therefore be undertaken in the wider Belfast Metropolitan Transport Plan.

Objective 2: Public Transport Accessibility

- 7.4.2 It is proposed that these transport options are considered in the context of NI-wide policy issues for DfI and other statutory transport providers and would be the subject of separate work. It is the intention that the findings and recommendations will be fed back to the Local Transport Plan and LDP processes as and when the next steps for the wider public transport network are identified and agreed. In outline, the proposal is to develop innovative integrated public transport services, using for example transport models such as 'ride-share'
- 7.4.3 It is also recommended however that the options for land-use policy to focus residential development in towns and to consider alternative models of delivery of essential services including mobile services and use of the internet are taken account of in the Lisburn and Castlereagh Plan Strategy and during the subsequent Plan Policies stage.

Objective 3: Urban Active Travel Networks

- 7.4.4 It is proposed that in general all of the options are **progressed** as feasible within the LTS time frame of 2032 as follows:
 - Provision of improved walking facilities in towns
 - Provision of improved cycle parking provision in towns
 - Improvements to existing cycle network and provision of a new network of attractive radial cycling routes in towns and strategic and community greenways between towns
 - For new developments, walk and cycle infrastructure both within the development and linking to existing or planned networks are provided by the developer

7.4.5 It is recommended that there is a focus on radial routes in cities/towns in order to deliver high quality cycle routes which can provide a realistic option for journeys to and through the town centre. The designation of routes also facilitates the proposal to seek developer contributions for infrastructure over and beyond the development site.

Objective 4 High Quality Public Realm in town centres

- 7.4.6 It is proposed that a number of the options are **progressed** as feasible within the LTS time frame of 2032 as follows:
 - Town Centre Parking Strategies that reduce circulating traffic searching for parking spaces
 - Traffic management schemes that remove traffic routes through the town centre
 - Priority to be given to pedestrians in moving to and around town centre streets
- 7.4.7 Further options are for consideration:
 - Measures to reduce the volume of traffic, including strategic through traffic, in Lisburn
 and the town centres will be explored as part of the wider Belfast Metropolitan Transport
 Plan which will consider improved public transport provision for commuting journeys to
 Belfast City Centre. In addition consideration will be given to the improvement of road
 linkages between the A3 and the M1 motorway.
 - 7.4.8 The exceptions which are not progressed are outlined below with reasons:
 - Pedestrianisation of town centres this measure is considered outmoded and likely to fail by removing key servicing access and after-hours animation. The other options seek to deliver the positive points of pedestrianisation relating to reducing vehicle dominance.

Objective 5 Accessibility to Town Centres

- 7.4.9 It is proposed that a number of the options are progressed as feasible within the LTS time frame of 2032 as follows:
 - Public Transport improvements options and identified against Objective 2
 - Improved walking and cycling options identified against Objective 3
 - City/Town Centre Parking Strategies that encourage short stay parking in central areas
 - Traffic management measures to reduce travel times to town centres by all sustainable modes
- 7.4.10 Further options for consideration are:
- 'Measures to reduce the volume of traffic, including strategic through traffic, in Lisburn City Centre and the Town Centres' will be explored as part of the wider Belfast Metropolitan Transport Plan which will consider improved public transport provision for commuting journeys to Belfast City Centre.
- 7.4.11 However it is noted that there are likely to be instances when key development will require essential new urban road infrastructure simply to access and service the development and to facilitate active travel modes. In such instances the urban road infrastructure will be provided by the developer. Therefore the following option is progressed:

• New urban road links (and supporting sustainable transport infrastructure) to facilitate key development funded by developer

Objective 6 Safety

- 7.4.12 All options are **progressed** as feasible within the LTS time frame of 2032 and consistent with the objectives as follows:
 - Implement road safety measures to reduce collisions
 - Improved walking and cycling options identified against Objective 3
 - Priority to be given to pedestrians in moving to and around town centre streets identified against Objective 4
 - The provision of strategic and community greenways between towns identified against Objective 3
 - Traffic management schemes that give priority to pedestrian, cycling and public transport movements to the town centre identified against Objective 4

Objective 7 Resilience

- 7.4.13 All options are **progressed** as feasible within the LTS time frame of 2032 and consistent with the objectives. It is proposed that the options can be combined as follows:
- Transport infrastructure to be designed, provided and maintained to 'best practice' standards to maximise performance at all times. This should include the use of information technology to improve user information and ease of use.

7.5 Confirmation of Transport Measures Assessment against the Objectives

- 7.5.1 The Transport Study for Lisburn & Castlereagh is primarily focused on the principal urban centres of Lisburn City, Castlereagh Greater Urban Area, Moira, Carryduff and Hillsborough where there are opportunities to deliver the most significant impact on the greatest number of residents and employees in conjunction with the Local Development Plan. However the Transport Study also includes two inter-urban measures that also link to the Regional Strategic Network Transport Plan. The Transport Study is purposely composed of measures rather than schemes as this provides flexibility in the definition and design of schemes in order to integrate with land-use opportunities that arise in the plan policies stage of the Local Development Plan. Schemes will be identifies in the BMTP.
- 7.5.2 The Transport Study is proposed as comprising the following 10 measures:
 - 1: Improved inter-urban roads on KTC
 - 2: Improved 'limited-stop' bus services to key hubs (as defined in the RDS 2035)
 - 3: Integration of passenger transport services including innovative transport models such as 'ride-share'
 - 4: Maintained and improved rail services and connections
 - 5: New urban road links and supporting sustainable transport infrastructure to facilitate key development funded by developer

- 6: Town Centre Parking Strategies including integrated management of long and shortstay spaces
- 7: Provision of improved walking facilities in towns
- 8: Improvements to existing cycle network and provision of a new network of attractive radial cycling routes in towns and greenways between towns
- 9: Traffic management schemes in urban areas to re-balance modal hierarchy
- 10: Implement safety measures to reduce collisions
- 11: Transport infrastructure to be designed, provided and maintained to 'best practice' standards to maximise performance at all times.
- 7.5.3 Each of the measures are confirmed against the transport objectives below. The table summarises how each of the 11 measures support the 7 Transport Objectives. A double tick (VV) designates strong or direct support for the objective whilst a single tick (V) designates lesser or indirect support. Each measure is subsequently described separately below.

	Object	ives					
Measure	1: External Accessibility	2: Public Transport Accessibility	3: Urban Active Travel Networks	4: High Quality Public Realm in town centres	5: Accessibility to Town Centres	6: Safety	7: Resilience
1: Improved inter-urban roads on KTC	V V				$\sqrt{}$	$\sqrt{}$	
2: Improved 'limited-stop' bus services to key hubs	V V	V			$\sqrt{}$		
3: Integration of passenger transport services including innovative transport models such as 'rideshare'	V	V V			V		
4: Maintained and improved rail services and connections	V V	V V			V		
5: New urban road links and supporting sustainable transport infrastructure to facilitate key development funded by developer		$\sqrt{}$	$\sqrt{}$		$\sqrt{}$	\checkmark	
6: Town Centre Parking Strategies including integrated management of long and short-stay spaces		V		11	11		
7: Provision of improved walking facilities in towns		V	VV	√	VV	VV	
8: Improvements to existing cycle network and provision of a new network of attractive radial cycling routes in towns and greenways between towns			V V	V	V V	V V	
9: Traffic management schemes in urban areas to re-balance modal hierarchy		V	VV	√	VV	√	

10: Implement road safety measures to reduce collisions		$\sqrt{}$	11	
11: Transport infrastructure to be designed, provided and maintained to 'best practice' standards to maximise performance at all times.				V V

	Objectives									
Measure	1: External Accessibility	2: Public Transport Accessibility	3: Urban Active Travel Networks	4: High Quality Public Realm in town centres	5: Accessibility to Town Centres	6: Safety	7: Resilience			
Improved inter-urban roads	V V				V V	$\sqrt{}$				

1: Improved inter-urban roads

- 7.5.4 New inter-urban road schemes will be identified and prioritised on the Key Transport Corridors to improve external accessibility from the Lisburn and Castlereagh City Council area. These schemes will include the A26 Moira to Nutts Corner scheme and other schemes to be listed in the Regional Strategic Transport Plan which will be prepared in 2019.
- 7.5.5 These roads will improve external accessibility by reducing journey times or improving journey time reliability. This will impact on bus travel time in addition to private car and goods vehicle travel.
- 7.5.6 Improvements to these roads will also improve accessibility to the town centres by reducing journey times from the catchment areas.

	Objecti	ives					
Measure	1: External Accessibility	2: Public Transport Accessibility	3: Urban Active Travel Networks	4: High Quality Public Realm in town centres	5: Accessibility to Town Centres	6: Safety	7: Resilience
Improved 'limited-stop' bus services to key hubs	V V	V			N		

2. Improved 'limited-stop' bus services to key hubs

- 7.5.7 New 'limited-stop' bus services are expected to be identified and prioritised on the Key Transport Corridors to improve external accessibility from the Lisburn and Castlereagh City area. These services will build upon the existing Goldline route network to be listed in the Regional Strategic Transport Network Transport Plan (RSTNTP) to be prepared in 2019. The bus services will capitalise on continued road improvements.
- 7.5.8 These 'limited-stop' bus services will improve external accessibility by reducing journey times by public transport and increasing service frequency between the key hubs.
- 7.5.9 These services will indirectly improve public transport accessibility from the wider rural area as this objective is primarily met by local Ulsterbus services.
- 7.5.10 These services will also directly improve accessibility to the town centres by reducing journey times from the catchment areas, potentially in combination with park and ride sites.

	Objectiv	es					
Measure	1: External Accessibility	2: Public Transport Accessibility	3: Urban Active Travel Networks	4: High Quality Public Realm in town centres	5: Accessibility to Town Centres	6: Safety	7: Resilience
Integration of passenger transport services including innovative transport models such as 'ride-share'	V	$\sqrt{}$			V		

3. Integration of passenger transport services including innovative transport models such as 'ride-share'

- 7.5.11 The integration of passenger transport services has the potential to increase the public transport opportunities for rural communities. These transport options will be considered in the context of NI-wide policy issues for DfI and other transport providers.
- 7.5.12 Increased public transport opportunities for rural communities will have a direct and markedly positive impact on the public transport accessibility objective as residents living beyond the current Translink bus network would be able to use the new services, potentially on a door to door basis.
- 7.5.13 Increased public transport opportunities for rural communities will also have a positive impact on external accessibility as a proportion of rural residents who do not have the use of a car would now be able to travel by public transport to the bus station in Enniskillen or Omagh and then interchange to Goldline services.
- 7.5.14 Increased public transport opportunities for rural communities will also have a positive impact on accessibility to town centres as the new services, though carefully fitted to users travel needs, will invariably include a proportion of journeys to town centres where key services are centred.

	Objectiv	/es					
Measure	1: External Accessibility	2: Public Transport Accessibility	3: Urban Active Travel Networks	4: High Quality Public Realm in town centres	5: Accessibility to Town Centres	6: Safety	7: Resilience
Maintained and improved rail services and connections	V V	V V			$\sqrt{}$		

4. Maintained and improved rail services and connections

- 7.5.15 The Portadown rail line is located within the Lisburn & Castlereagh City Council area and serves Lisburn, Moira, Lambeg and Derriaghy rail stations. It is recommended that service enhancements to the Portadown line should be prioritised in order to enhance the current attractiveness of the line.
- 7.5.16 The Knockmore rail line operating from the Knockmore junction to Antrim serving Glenavy and Crumlin would appear to have the potential to offer substantial additional transport capacity. However, the rail network has a number of capacity 'bottlenecks' which arise from a combination of infrastructure and operational issues. Consideration of the re-opening and subsequent use of the Knockmore line will therefore be undertaken in the wider Belfast Metropolitan Transport Plan.

	Objectives								
Measure	1: External Accessibility	2: Public Transport Accessibility	3: Urban Active Travel Networks	4: High Quality Public Realm in town centres	5: Accessibility to Town Centres	6: Safety	7: Resilience		
New urban road links and supporting sustainable transport infrastructure to facilitate key development funded by developer		V	V V		$\sqrt{}$	V			

5. New urban road links and supporting sustainable transport infrastructure to facilitate key development funded by developer

- 7.5.17 It is highly likely that the LDP Local Policies Plan stage will generate new zonings or developments that will require new infrastructure to enable their delivery. In some cases new urban road links will be needed simply to provide direct access, however walking cycling and public transport infrastructure and services are also likely to be needed. This infrastructure will need to be funded by the developer, with the planning and delivery of such infrastructure provided in conjunction with the transport authority.
- 7.5.18 The new infrastructure will impact directly on the objective to improve urban active travel networks.
- 7.5.19 It is also anticipated that the new infrastructure will improve accessibility to the town centres.
- 7.5.20 Where new public transport services are secured, these should focus on improving public transport access to key town centre services.

	Objectives								
Measure	1: External Accessibility	2: Public Transport Accessibility	3: Urban Active Travel Networks	4: High Quality Public Realm in town centres	5: Accessibility to Town Centres	6: Safety	7: Resilience		
Town Centre Parking Strategies including integrated management of long and short-stay spaces		V		$\sqrt{}$	V V				

6. Town Centre Parking Strategies including integrated management of long and short-stay spaces

- 7.5.21 Town Centre Parking Strategies will be required in Lisburn City, Castlereagh Greater Urban Area, Moira, Carryduff and Hillsborough as stipulated in the SPPS. At this stage it is clear that the parking strategies have a key role to play in improving how the urban transport networks operate as public parking locations represent the ultimate destination for many car journeys. The location of public parking and its designation as long or short-stay using payment controls will be identified in the strategy at the Local Plan Policies stage.
- 7.5.22 In Lisburn City, Castlereagh Greater Urban Area, Moira, Carryduff and Hillsborough parking strategies will have a direct impact on the potential to provide high quality public realm. By removing extraneous traffic which often dominates the town centres it will be possible to design and deliver public realm geared to increase social interaction and animation.
- 7.5.23 The parking strategies will have a direct impact on accessibility to the town centres. It will be important that the strategies improve turnover of parking spaces, and reduce traffic searching for spaces, to improve travel times and safety and to encourage walking and cycling.
- 7.5.24 The parking strategies will have an indirect impact on public transport accessibility as parking management will increase the turnover of spaces and also encourage the use of public transport by making it a financially viable option.

	Objectives						
Measure	1: External Accessibility	2: Public Transport Accessibility	3: Urban Active Travel Networks	4: High Quality Public Realm in town centres	5: Accessibility to Town Centres	6: Safety	7: Resilience
Provision of improved walking facilities in towns		$\sqrt{}$	V V	V	V V	V V	

7. Provision of improved walking facilities in towns

- 7.5.25 The provision of improved walking facilities in Lisburn City, Castlereagh Greater Urban Area, Dundonald, Moira, Carryduff and Hillsborough will be a key measure of the Transport Study. Evidence has shown that the pedestrian networks and local levels of walking could be improved. Whilst improvements to the walking facilities may require retro-fitting work and may impact on traffic capacity, it is clear that the measure has a role in delivering greater walking activity and hence a number of objectives. In addition, attractive local and town-centre routes must be an integral part of any development plan strategy or subsequent plan policy.
- 7.5.26 Improved walking facilities will have a direct impact on urban active travel networks. In particular in designing off-road walking routes, consideration will be given to their potential as shared cycle facilities.
- 7.5.27 Improved walking facilities will have a direct impact on accessibility to the town centres. By making it easier to cross roads and generally making walking routes to the town centre more attractive, it will be more convenient for people without cars to travel to the town centre. Walking routes can provide convenient access to the town centre from residential areas within a range of up to 1 mile (assuming a travel time of 20 minutes); this represents all residential areas within the development area of Lisburn City Centre, Moira, and Hillsborough and the majority of residential areas in Carryduff. In addition, should parking strategies displace long stay parking to the edge of town, the accessibility of the town centre for car users would be largely unaffected as the consequent longer walk access would be improved in quality.
- 7.5.28 Improved walking facilities will have an indirect impact on public transport accessibility as local town centre walk access is often the final component of a public transport journey.
- 7.5.29 Improved walking facilities will have an indirect impact on high quality public realm as they are often designed together in an integrated fashion.

	Objectives								
Measure	1: External Accessibility	2: Public Transport Accessibility	3: Urban Active Travel Networks	4: High Quality Public Realm in town centres	5: Accessibility to Town Centres	6: Safety	7: Resilience		
Improvements to existing cycle network and provision of a new network of attractive radial cycling routes in towns and greenways between towns			$\sqrt{}$	V	V V	√ √			

8. Improvements to existing cycle network and provision of a new network of attractive radial cycling routes in towns and strategic and community greenways between towns

- 7.5.30 The provision of improved cycling facilities in Lisburn City Centre, Castlereagh Greater Urban Area, Dundonald and the 3 towns of Hillsborough, Moira and Carryduff will be a central measure of the Transport Study. Evidence has shown that the cycle networks are far from complete in these locations and serve only a small proportion of the residential areas. Opportunity also exists to improve and expand the existing cycle networks in Carryduff. Whilst the provision of a network of radial cycling routes in the towns may impact on traffic capacity it is clear that the measure has a role in delivering sustainable accessibility across the urban areas. The designation and identification of a network of routes must be an integral part of any LDP Plan Strategy and subsequent Local Policies Plan such that the network can be delivered in co-ordination with development proposals.
- 7.5.31 Attractive cycle routes will have a direct impact on urban active travel networks. In particular in designing off-road cycle routes, consideration will be given to their potential as shared walking facilities. Cycle routes can provide convenient access to places of employment and education within a range of up to 3 miles (assuming a travel time of 20 minutes) which would encompass the entire development area of the towns.
- 7.5.32 Improved cycle routes will have a direct impact on accessibility to the town centres. By making these attractive, it will be more convenient for people without cars (including children), to travel (independently) to the town centre.
- 7.5.33 Improved cycle routes will have an indirect impact on high quality public realm as they are often designed together in an integrated fashion as part of local routes or longer greenways. Care will be needed to ensure that the cycle route function and use does not discourage use by pedestrians, elderly people or other people with particular impairments.

	Objectives							
Measure	1: External Accessibility	2: Public Transport Accessibility	3: Urban Active Travel Networks	4: High Quality Public Realm in town centres	5: Accessibility to Town Centres	6: Safety	7: Resilience	
Traffic management schemes in urban areas to re-balance modal hierarchy		V	V V	V	$\sqrt{}$	$\sqrt{}$		

9. Traffic management schemes in urban areas to re-balance modal hierarchy

- 7.5.34 It is inevitable that the imposition of sustainable transport measures, as proposed in the Transport Study, will involve an impact on traffic capacity and on traffic flows. Consequently there will be a requirement for DfI as the transport authority to consider how road-space is designated and used by a range of modes (pedestrian, cyclist, bus, goods service vehicle and general traffic) and exactly what priority is given to each. Traffic management schemes can complement physical infrastructure schemes by amending regulations, signing and lining to achieve that priority and provide safer and more coherent networks.
- 7.5.35 Traffic management schemes will impact directly on the objective to improve and create continuous high quality urban active travel networks where traffic capacity has to be reassigned using amended road markings, junction layouts or phasing of signal settings.
- 7.5.36 Traffic management schemes will be required to ensure that accessibility to the town centre is maintained or improved for all users. Consideration will be given to re-balancing priority to pedestrians and public transport in town centre shopping streets whilst directing drivers to designated parking locations as identified in the parking strategy.
- 7.5.37 Traffic management will also indirectly impact on public transport accessibility from the wider catchment as town centre bus priority could make a significant difference in the viability of routes at off-peak periods.
- 7.5.38 Traffic management will also indirectly impact on public realm as traffic engineers will likely need to engage in the co-design of schemes that require changes in local traffic designations or regulations to ensure their success.

	Objectiv	ves					
Measure	1: External Accessibility	2: Public Transport Accessibility	3: Urban Active Travel Networks	4: High Quality Public Realm in town centres	5: Accessibility to Town Centres	6: Safety	7: Resilience
Implement road safety measures to reduce collisions				V		√ √	

10. Implement road safety measures to reduce collisions.

- 7.5.39 As referred to under Measure 8, the provision of greenways between the main hubs of Lisburn City, Castlereagh Greater Urban Area, Moira, Carryduff and Hillsborough will provide safe routes for pedestrians and cyclists.
- 7.5.40 Similarly, the provision of improved walking and cycling routes in these settlements will improve safety for pedestrians and cyclists. The provision of designated crossing points for both pedestrians and cyclists will reduce collisions by providing safe crossing points for these users.
- 7.5.41 By implementing traffic management schemes that give greater priority to pedestrians, cyclists and public transport vehicles in the town centres, driver frustration is reduced which in turn reduces the risk of collisions occurring.
- 7.5.42 These schemes will be identified through the revised BMTP in conjunction with the Local Policies Plan.

	Objectives							
Measure	1: External Accessibility	2: Public Transport Accessibility	3: Urban Active Travel Networks	4: High Quality Public Realm in town centres	5: Accessibility to Town Centres	6: Safety	7: Resilience	
Transport infrastructure to be designed, provided and maintained to 'best practice' standards to maximise performance at all times.							V V	

11. Transport infrastructure to be designed, provided and maintained to 'best practice' standards to maximise performance at all times.

- 7.5.43 The provision of transport infrastructure designed, provided and maintained to 'best practice' standards to maximise performance at all times relates directly to the objective to be resilient to climate change and be well maintained.
- 7.5.44 This measure is effectively cross-cutting and has no direct bearing impact on any of the other objectives.
- 7.5.45 It may be worth noting however, that despite 'best practice' in extreme conditions such as road collisions or traffic signals failures or flooding, road infrastructure, especially urban, can reach capacity leading to grid-lock. Similar grid-lock would never occur on active travel networks. Resilience to system failures, such as traffic signal failures, can be increased by providing 'back-up' systems whilst overall urban travel resilience can be increased by ensuring that realistic active travel options are provided.

8 Conclusion – the Transport Study

- 8.1. The Transport Study for Lisburn and Castlereagh has identified that the area faces a number of challenges in ensuring transport infrastructure and services facilitate government policies and the Council's growth ambitions.
- 8.2. The study has therefore developed specific transport objectives and assessed a range of alternative options to address these. The assessment has confirmed 11 Transport Measures.
- 8.3. The Draft Transport Study for Lisburn and Castlereagh concludes that the following 11 measures should assist in the future development of the Council areas:

1: Improved inter-urban roads on KTC

New inter-urban road schemes will be identified and prioritised on the Key Transport Corridors. These schemes will include A26 Moira to Nutts Corner scheme and other schemes that will be listed in the Regional Strategic Transport Network Transport Plan. These schemes will improve accessibility to the town centres by reducing journey times and improving journey time reliability.

2: Improved 'limited-stop' bus services to key hubs

New 'limited-stop' bus services are expected to be identified and prioritised on the Key Transport Corridors to and from Lisburn City, Castlereagh Greater Urban Area, Moira, Carryduff and Hillsborough. These services will build upon the existing Goldline route network to be listed in the Regional Strategic Transport Plan which will be prepared in 2019. The bus services will capitalise on continued road improvements.

3: Integration of passenger transport services including innovative transport models such as 'ride-share'.

The viability of this measure would be considered in the context of NI-wide policy issues for DfI and other transport providers and would be the subject of separate work.

4: Maintained and improved rail services and connections

Ongoing enhancements to the Portadown rail line will be required to maintain a good level of rail service provision in Lisburn & Castlereagh.

Consideration of the re-opening and subsequent use of the Knockmore line will therefore be undertaken in the wider Belfast Metropolitan Transport Plan.

5: New urban road links and supporting sustainable transport infrastructure to facilitate key development funded by developer

The LDP Local Policies Plan stage will generate new zonings or developments that will require new infrastructure to enable their delivery. In some cases new urban road links will be needed simply to provide direct access however walking cycling and public transport infrastructure and services are also likely to be needed. That infrastructure will need to be funded by the developer and planned and delivered in conjunction with the transport authority.

6: Town Centre Parking Strategies including integrated management of long and short-stay spaces

Town Centre Parking Strategies will be required in **Lisburn City**, **Castlereagh Greater Urban Area**, **Moira**, **Carryduff and Hillsborough**. The location of public parking and its designation as long or short-stay using payment controls will be identified in the strategy at the LDP Local Policies Plan stage. The strategies should remove extraneous traffic which dominates the town centres and improve the turnover of parking spaces.

7: Provision of improved walking facilities in towns

The provision of improved walking facilities in Lisburn City, Castlereagh Greater Urban Area, Dundonald, **Moira, Carryduff** and Hillsborough will be a key measure of the Transport Study. The current pedestrian networks are incomplete and local levels of walking could be improved. Improvements to the walking facilities may require retro-fitting work and may impact on traffic capacity.

8: Provision of a network of attractive radial cycling routes in towns and greenways between towns

The provision of improved cycling facilities in Moira, Carryduff and Hillsborough will be a central measure of the Transport Study. The current cycle network in these areas is far from complete and opportunity exists to expand the existing cycle network. The provision of a network of radial cycling routes may impact on traffic capacity. The designation and identification of a network of routes will allow its delivery in co-ordination with development proposals.

9: Traffic management schemes in urban areas to re-balance modal hierarchy

Consideration of how road-space is designated and used by a range of modes (pedestrian, cyclist, bus, goods service vehicle and general traffic) in Lisburn City, Castlereagh Greater Urban Area, Moira, Carryduff and Hillsborough. Traffic management schemes can complement physical infrastructure schemes by amending regulations, signing and lining to achieve appropriate priority and provide safer and more coherent networks.

10: Safety measures to reduce collisions

Implementing a range of road safety measures is necessary to reduce collisions in the main hubs. This can be achieved by developing and improving the network of strategic and community greenways between towns, walking and cycling routes, and crossing points within settlements to provide safe routes and crossing locations for pedestrians and cyclists. Driver frustration can also contribute to collisions and can be addressed through the implementation of traffic management schemes.

11: Transport infrastructure to be designed, provided and maintained to 'best practice' standards to maximise performance at all times.

Resilience to system failures, such as traffic signal failures, can be increased by providing 'back-up' systems whilst overall urban travel resilience can be increased by ensuring that realistic active travel options are provided.

ANNEX – Transport Evidence Base

Contents:

Regional Connectivity by Road and Public Transport

- Figure A.1 OSNI Map of NI Road and Rail Transport Network
- Figure A.2 Travel Time by Car from Lisburn City at AM Peak Speed
- Figure A.3 Travel Time by Car from Castlereagh Greater Urban Area at AM Peak Speed
- Figure A.4 Travel Time by Car from Dundonald at AM Peak Speed
- Figure A.5 Travel Time by Car from Moira at AM Peak Speed
- Figure A.6 Travel Time by Car from Carryduff at AM Peak Speed
- Figure A.7 Travel Time by Car from Hillsborough at AM Peak Speed
- Figure A.8 Travel Time by Public Transport from Lisburn City from 7:00am
- Figure A.9 Travel Time by Public Transport from Castlereagh Greater Urban Area from 7:00am
- Figure A.10 Travel Time by Public Transport from Dundonald from 7:00am
- Figure A.11 Travel Time by Public Transport from Moira from 7:00am
- Figure A.12 Travel Time by Public Transport from Carryduff from 7:00am
- Figure A.13 Travel Time by Public Transport from Hillsborough from 7:00am
- Figure A.14 Map of Travel Time by Public Transport from Lisburn and Castlereagh City Council to Health Facilities during AM Peak

Urban Walking and Cycling Infrastructure and Bus Services

- Figure A.15 Pedestrian Infrastructure in Lisburn Key Radial Footways by Width and Type
- Figure A.16 Pedestrian Infrastructure in Moira Key Radial Footways by Width and Type
- Figure A.17 Pedestrian Infrastructure in Carryduff Key Radial Footways by Width and Type
- Figure A.18 Pedestrian Infrastructure in Hillsborough Key Radial Footways by Width and Type
- Figure A.19 Cycling Infrastructure in Lisburn
- Figure A.20 Cycling Infrastructure in Moira
- Figure A.21 Cycling Infrastructure in Carryduff

- Figure A.22 Cycling Infrastructure in Hillsborough
- Figure A.23 Map of Town Bus Services in Lisburn
- Figure A.24 Map of Town Bus Services in Hillsborough

Travel to Work Destinations

- Figure A.25 Percentage of Travel to Work Journeys from Lisburn City to other LGDs in 2011
- Figure A.26 Percentage of Travel to Work Journeys from Metropolitan Castlereagh to other LGDs in 2011

Modal Choice for Journeys to Work and Education across the Council Area

- Figure A.27 Modal Choice for Journey to Work in Lisburn City and Metropolitan Castlereagh
- Figure A.28 Modal Choice for Journey to Work by distance in Lisburn City and Metropolitan Castlereagh
- Figure A.29 Modal Choice for Journey to Education in Lisburn City and Metropolitan Castlereagh
- Figure A.30 Modal Choice for Journey to Education by distance in Lisburn City and Metropolitan Castlereagh

Road network speeds at peak and off-peak time periods

- Figure A.31 –Average Off Peak Speeds (mph) for Roads in Lisburn and Castlereagh City Council
- Figure A.32 Average Peak Speeds (mph) for Road in Lisburn
- Figure A.33 Average Peak Speeds (mph) for Road in Castlereagh Greater Urban Area
- Figure A.34 Average Peak Speeds (mph) for Road in Moira
- Figure A.35 Average Peak Speeds (mph) for Road in Carryduff
- Figure A.36 Average Peak Speeds (mph) for Road in Hillsborough

Road Collision History

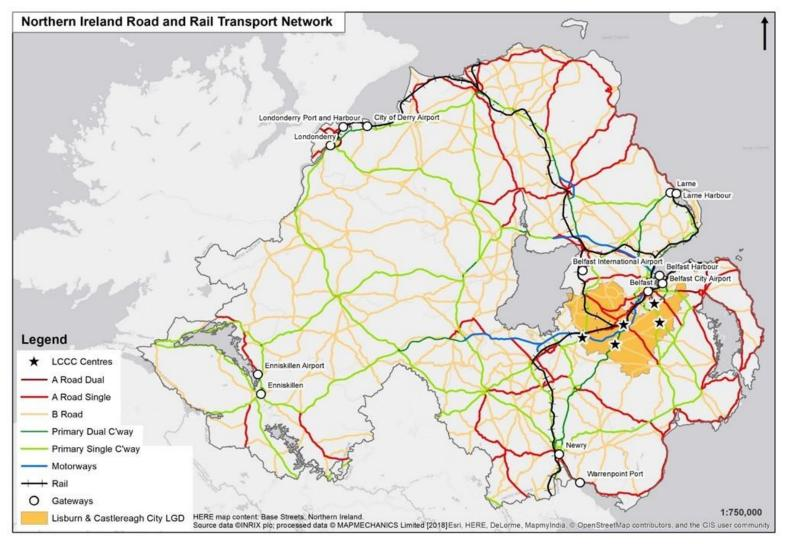
- Table A.1 Number of Road Traffic Casualties by Severity and Road User Type in Lisburn City, 2007-2016
- Table A.2 Number of Road Traffic Casualties by Severity and Road User Type in Metropolitan Castlereagh, 2007-2016
- Table A.3 Number of Road Traffic Casualties by Severity and Road User Type in Moira, 2007-2016
- Table A.4 Number of Road Traffic Casualties by Severity and Road User Type in Carryduff, 2007-2016

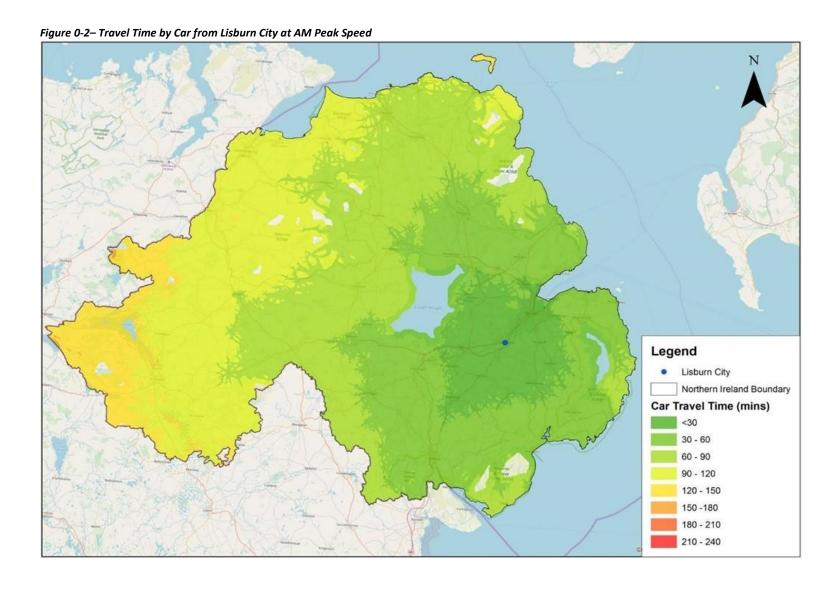
Parking Provision

- Figure A.37 Parking Provision Locations in Lisburn
- Figure A.38 Parking Provision Locations in Moira
- Figure A.39 Parking Provision Locations in Carryduff
- Figure A.40 Parking Provision Locations in Carryduff
- Table A.5– Off-street Parking Provision by Spaces and Type in Lisburn City
- Table A.6 Off-street Parking Provision by Spaces and Type in Moira
- Table A.7 Off-street Parking Provision by Spaces and Type in Carryduff
- Table A.8 Off-street Parking Provision by Spaces and Type in Hillsborough
- Table A.9 On-street Parking Provision by Spaces and Type in Lisburn City
- Table A.10 On-street Parking Provision by Spaces and Type in Moira
- Table A.11 On-street Parking Provision by Spaces and Type in Hillsborough

Lisburn & Castlereagh: Local Transport Study									
	Continu	1	Dogianal	Connectivity	h	Dood	ام مما	Dublic	Tueneneut
	Section	1 -	Regional	Connectivity	Dy	KOau	anu	Public	rransport
									64 D 2 G 0

Figure 0-1 – OSNI Map of NI Road and Rail Transport Network





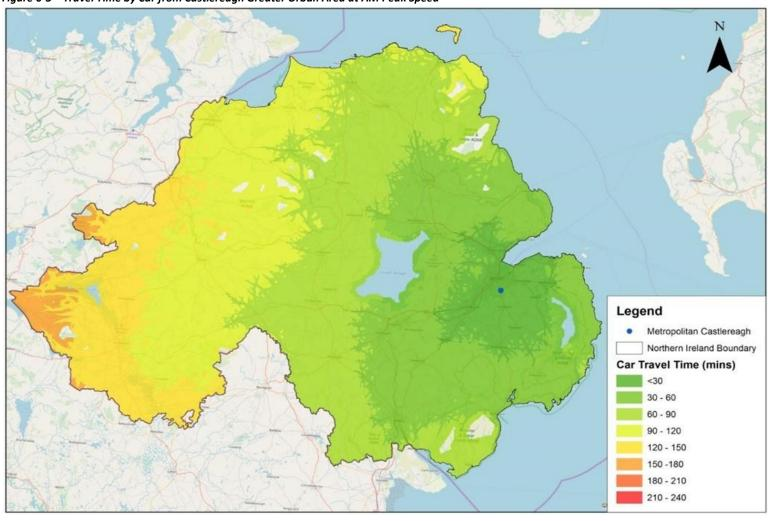
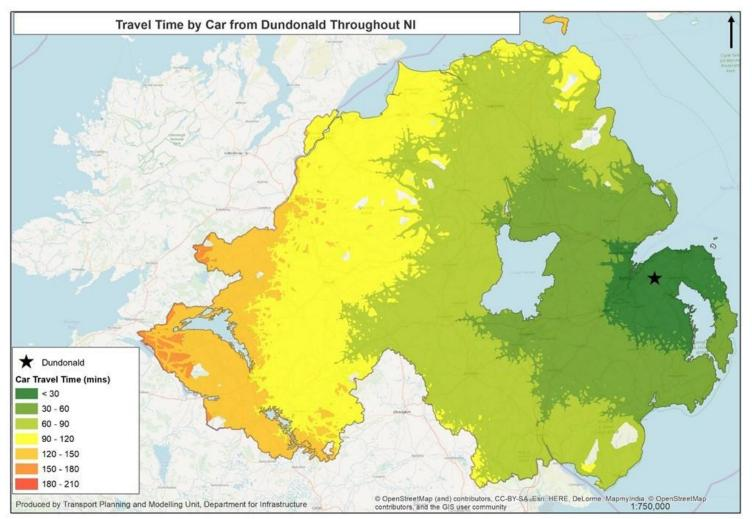


Figure 0-3 – Travel Time by Car from Castlereagh Greater Urban Area at AM Peak Speed

Figure 0-4 – Travel Time by Car from Dundonald at AM Peak Speed



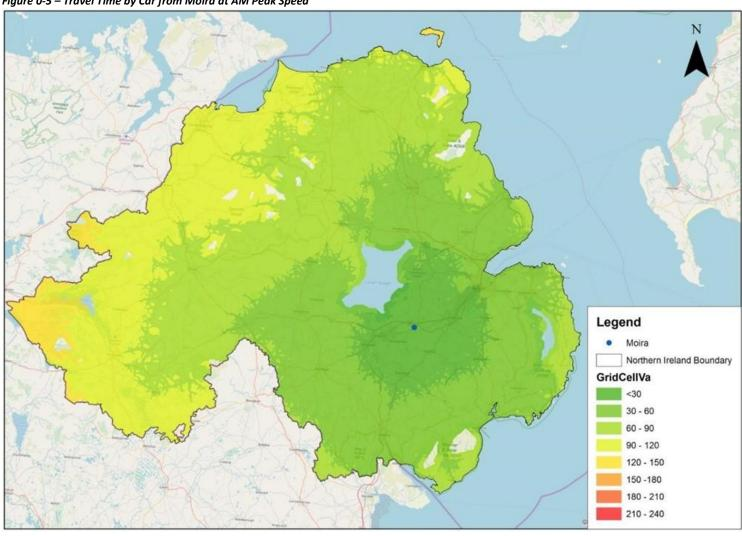


Figure 0-5 – Travel Time by Car from Moira at AM Peak Speed

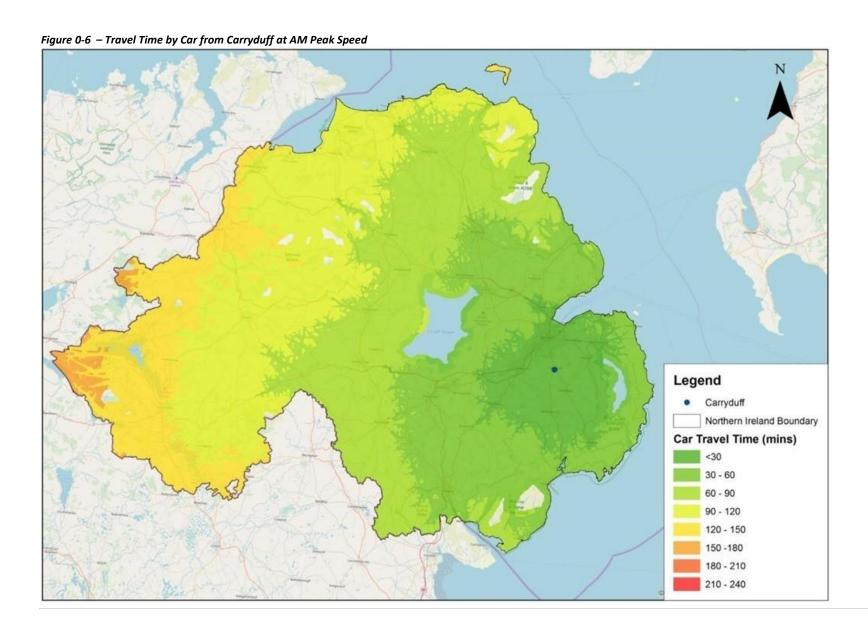
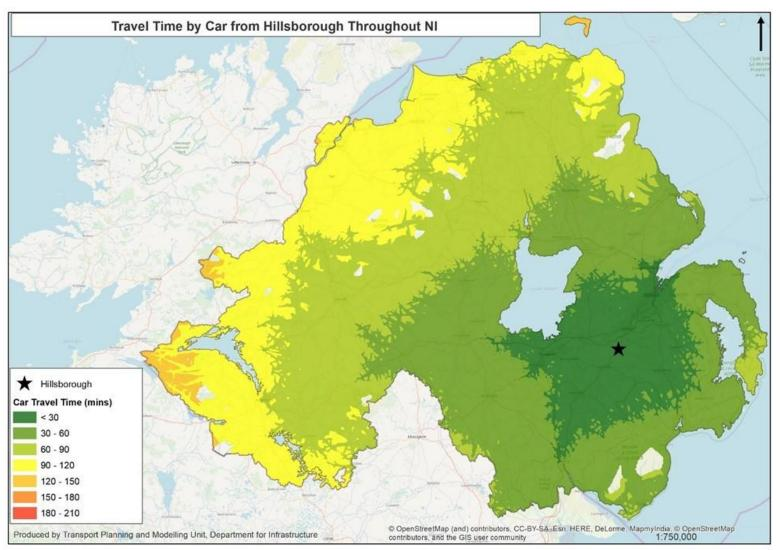
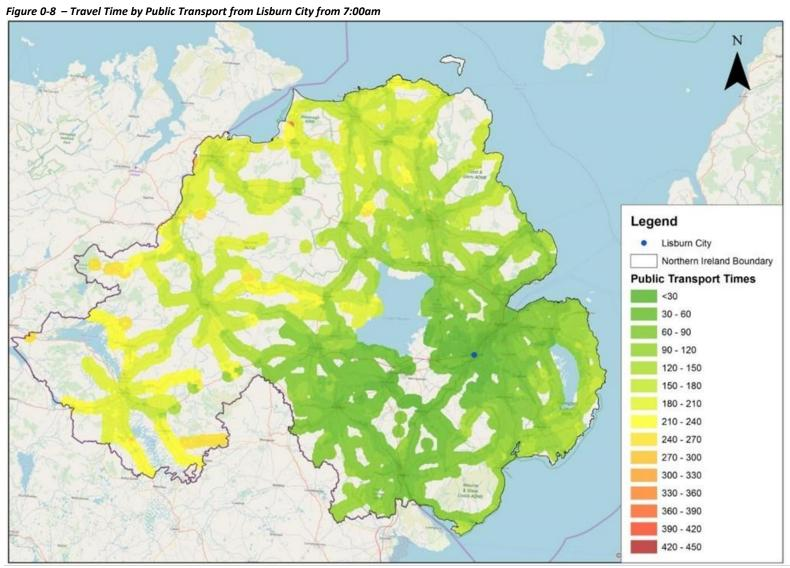
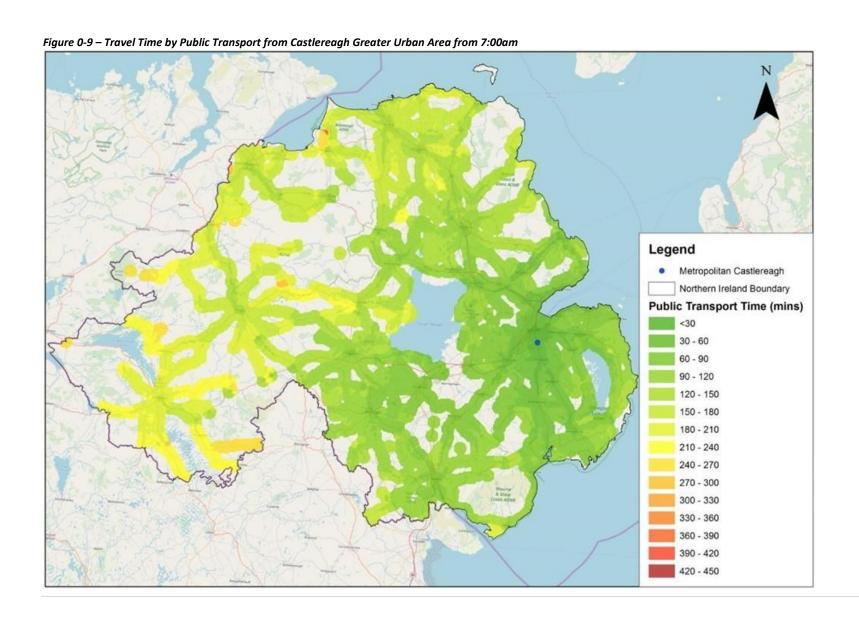


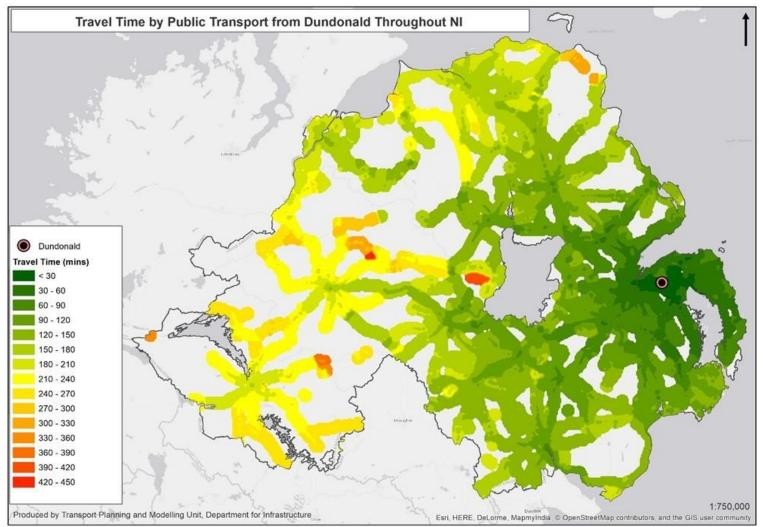
Figure 0-7 – Travel Time by Car from Hillsborough at AM Peak Speed











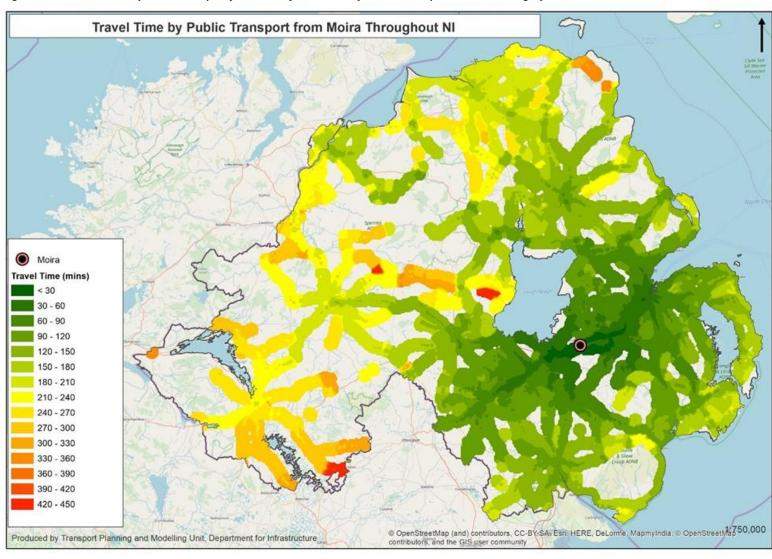
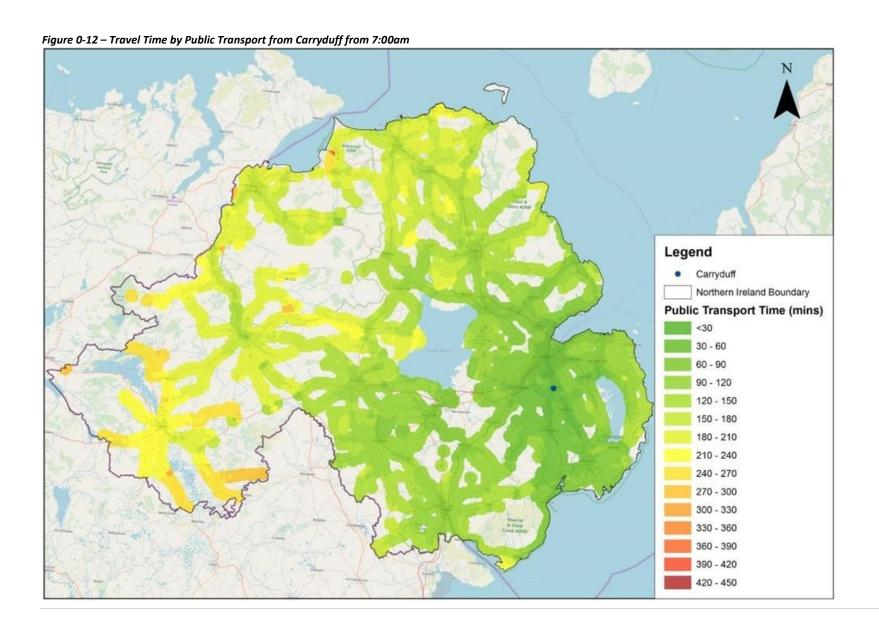


Figure 0-11 – Travel Time by Public Transport from Moira from 7:00am [DN: Check map. It doesn't look right]



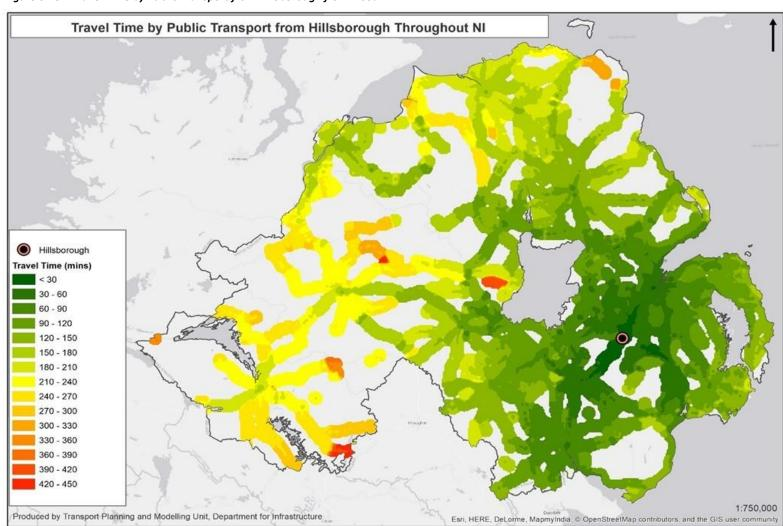
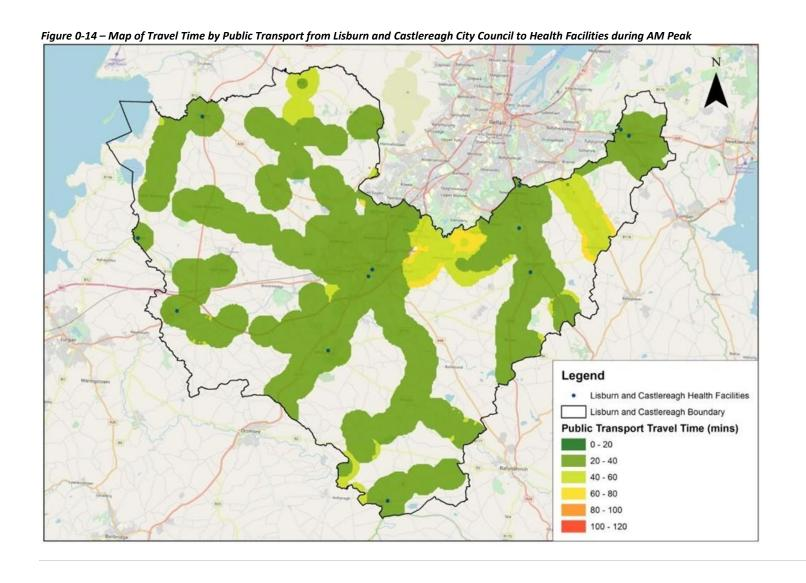


Figure 0-13 – Travel Time by Public Transport from Hillsborough from 7:00am



Lisburn & Castlereagh: Local Transport Study	
Section 2 – Urban Walking and Cycling Infrastructure and Bus Service	
	79 Page

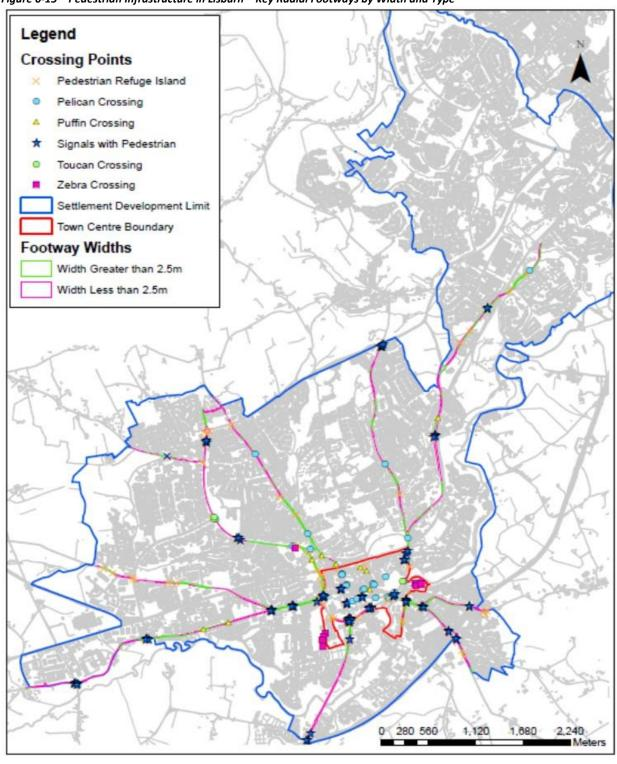
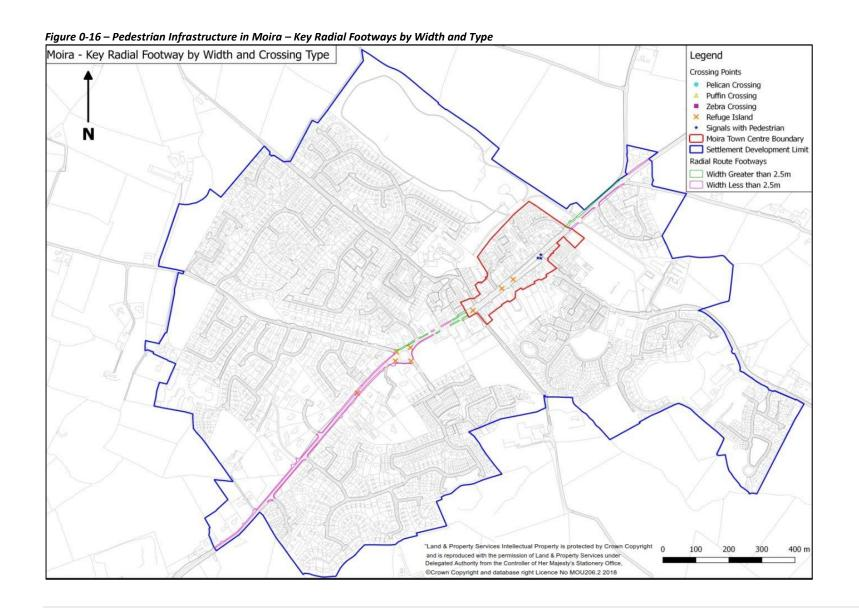
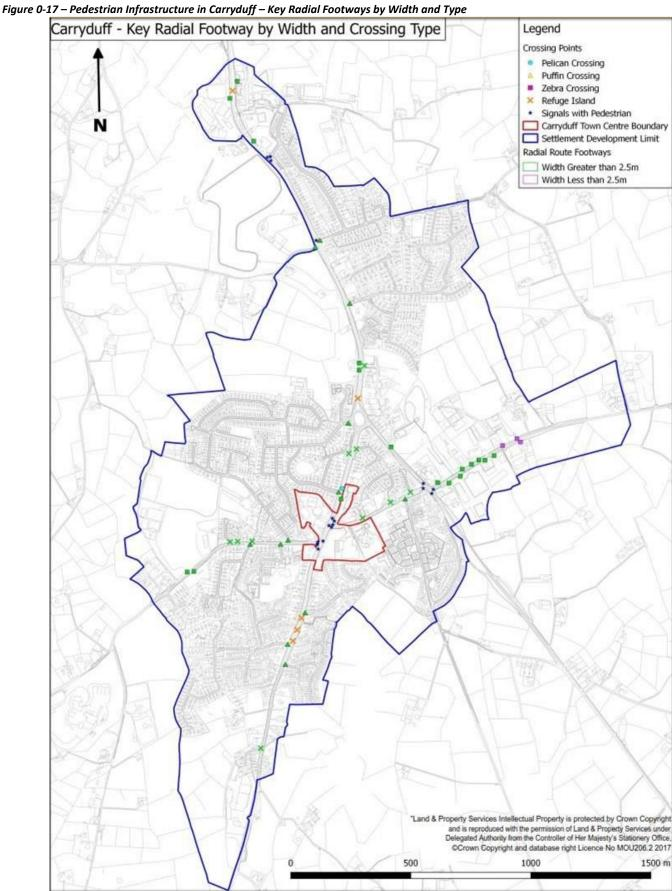


Figure 0-15 – Pedestrian Infrastructure in Lisburn – Key Radial Footways by Width and Type

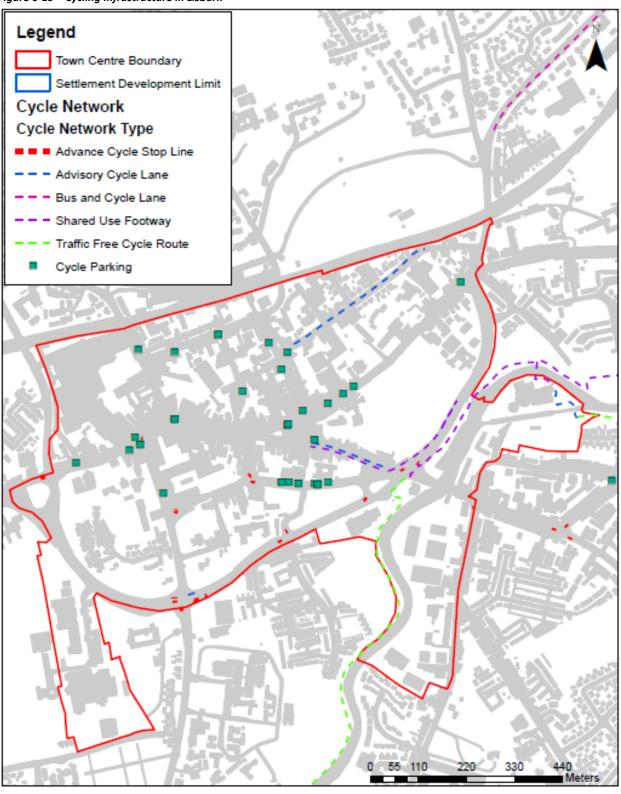


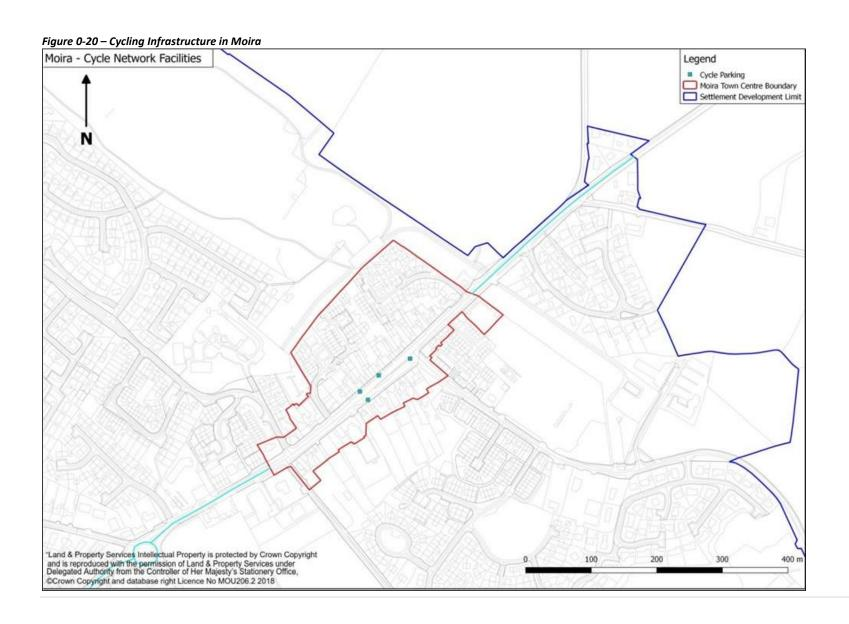


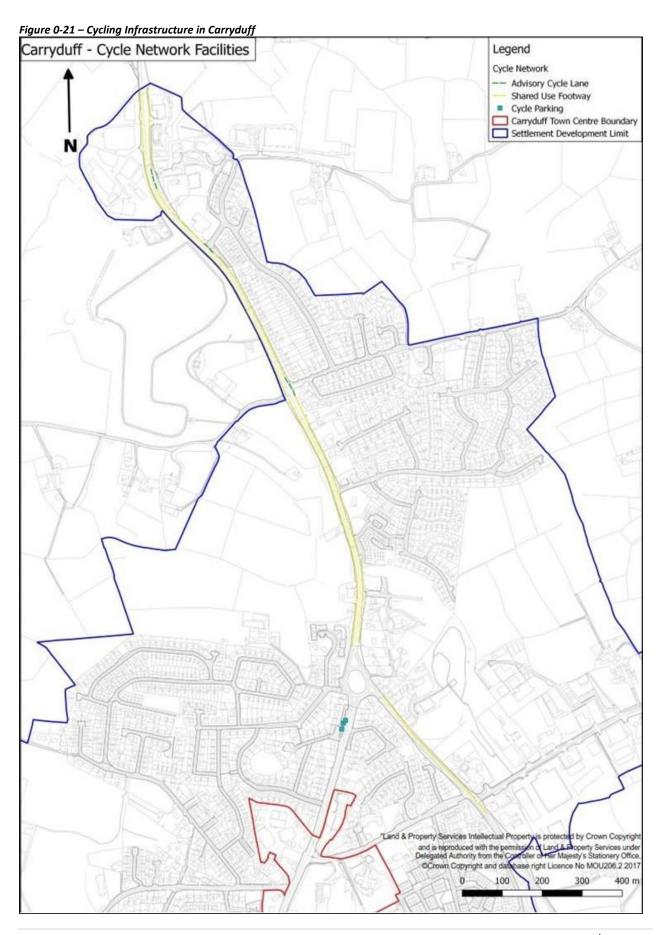
Legend **Crossing Points** Pedestrian Refuge Town Centre Boundary Settlement Development Limit Radial Route Footways Width Greather than 2.5m Width Less than 2.5m 750 Meters 250 500

Figure 0-18 – Pedestrian Infrastructure in Hillsborough – Key Radial Footways by Width and Type

Figure 0-19 – Cycling Infrastructure in Lisburn



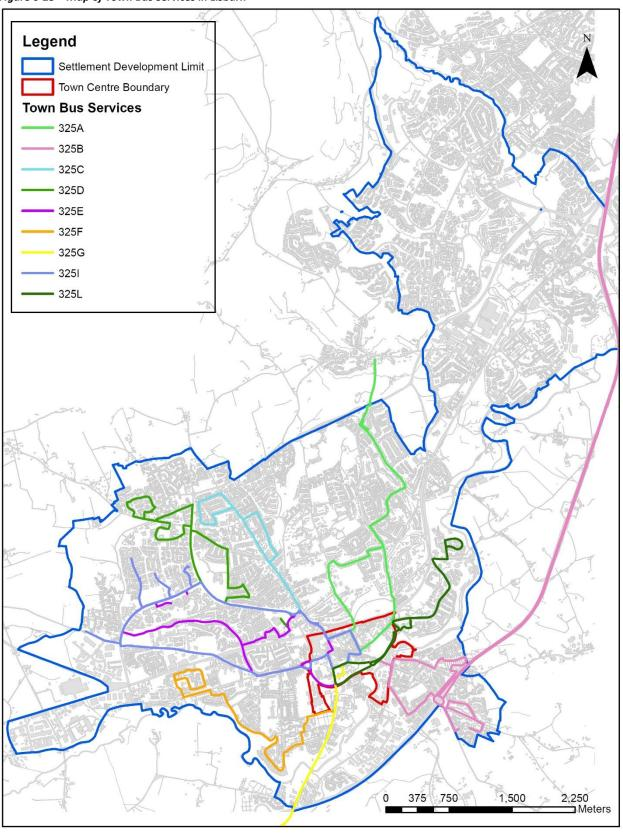


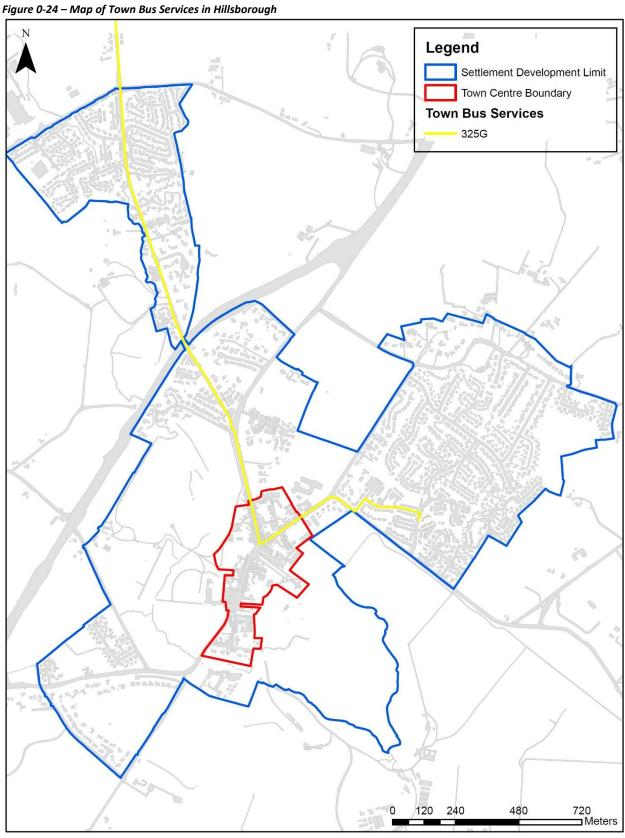


Legend Cycling Parking Town Centre Boundary Settlement Development Limit Radial Routes 180 Meters 120

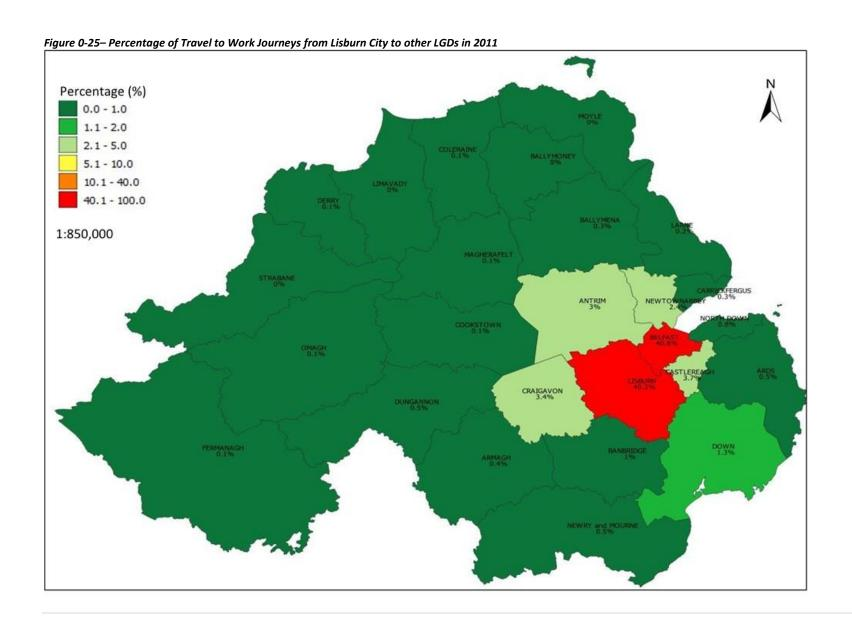
Figure 0-22 – Cycling Infrastructure in Hillsborough

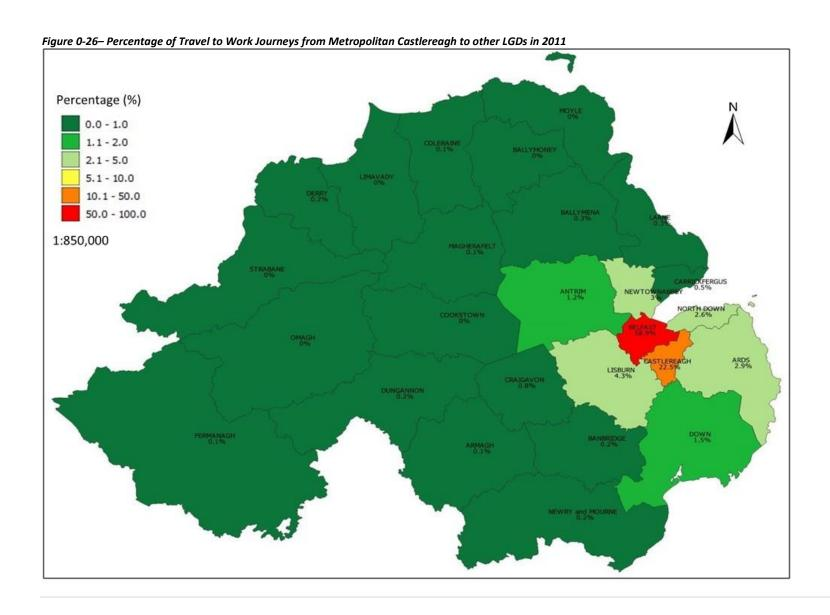
Figure 0-23 – Map of Town Bus Services in Lisburn



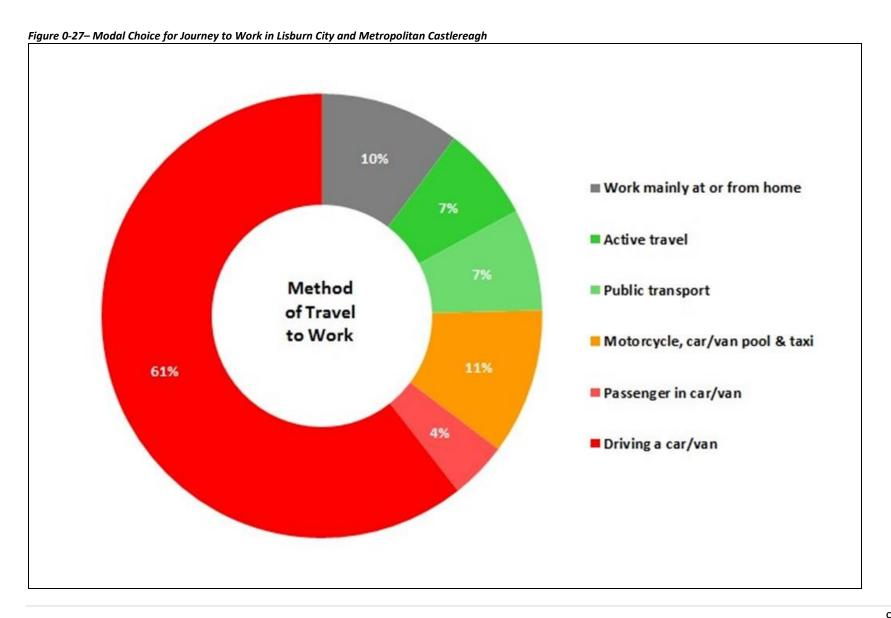


Lisburn & Castlereagh: Local Transport Study Section 3 – Travel to Work Destinations





Lisburn & Castlereagh: Local Transport Study
Section 4 – Modal Choice for Journeys to Work and Education across the Council Area
93 Pag



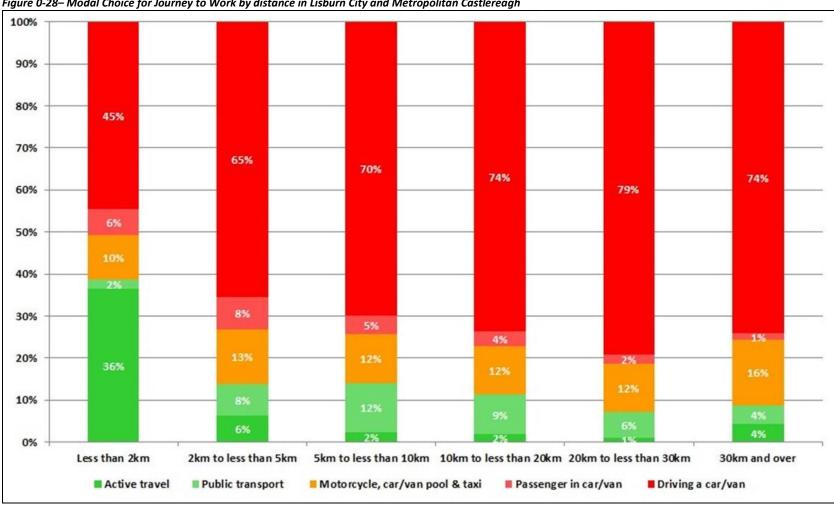
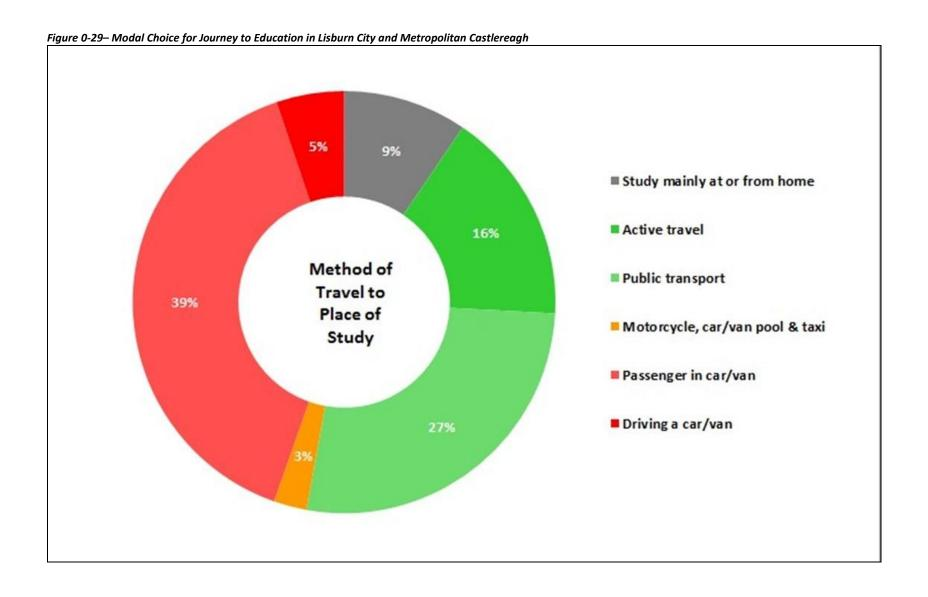
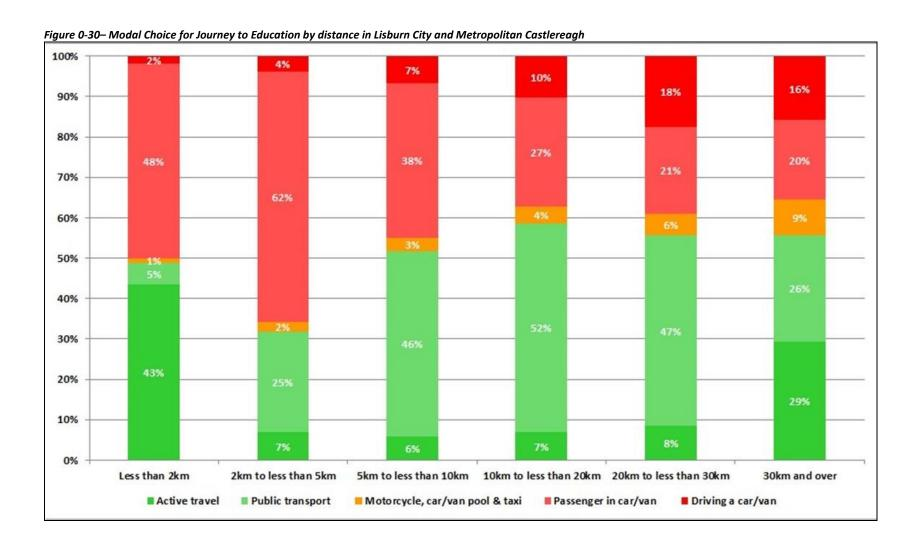


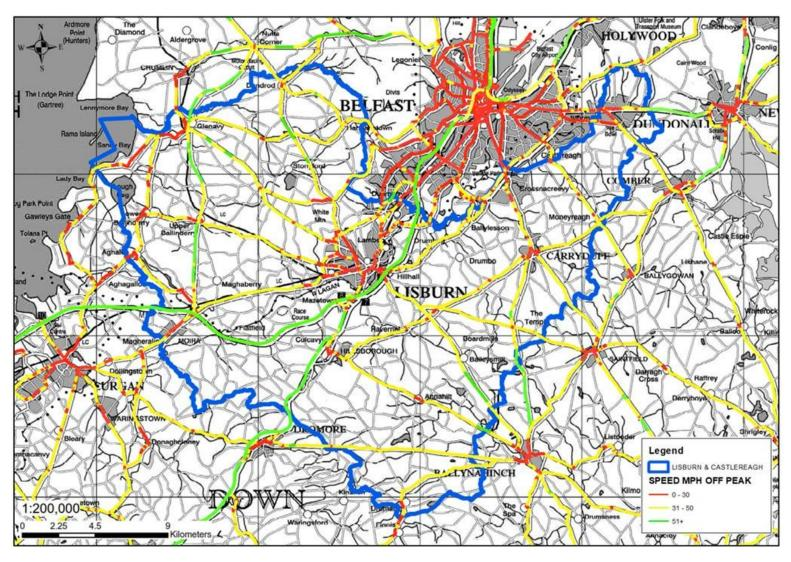
Figure 0-28- Modal Choice for Journey to Work by distance in Lisburn City and Metropolitan Castlereagh





Lisburn & Castlereagh: Local Transport Study	
Section 5 – Road network speeds at peak and off-peak time period	S
98	Page

Figure 0-31 –Average Off Peak Speeds (mph) for Roads in Lisburn and Castlereagh City Council



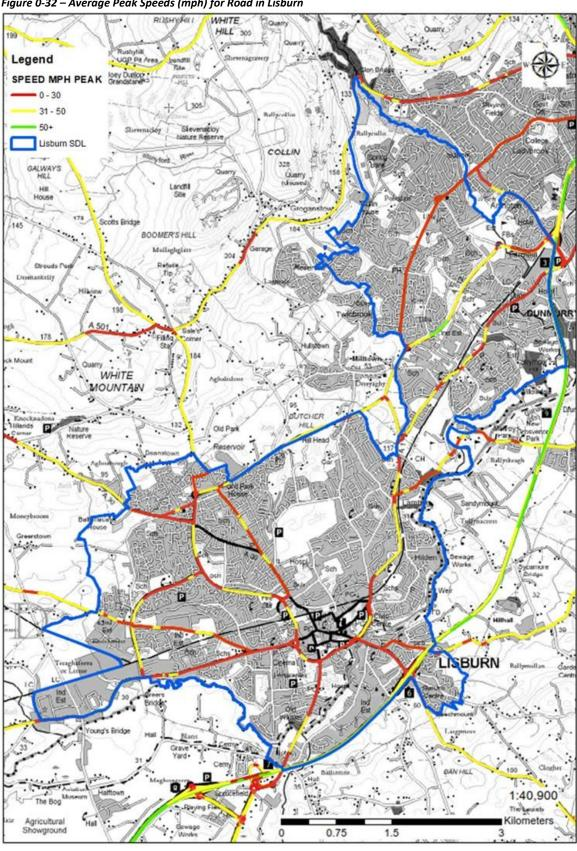
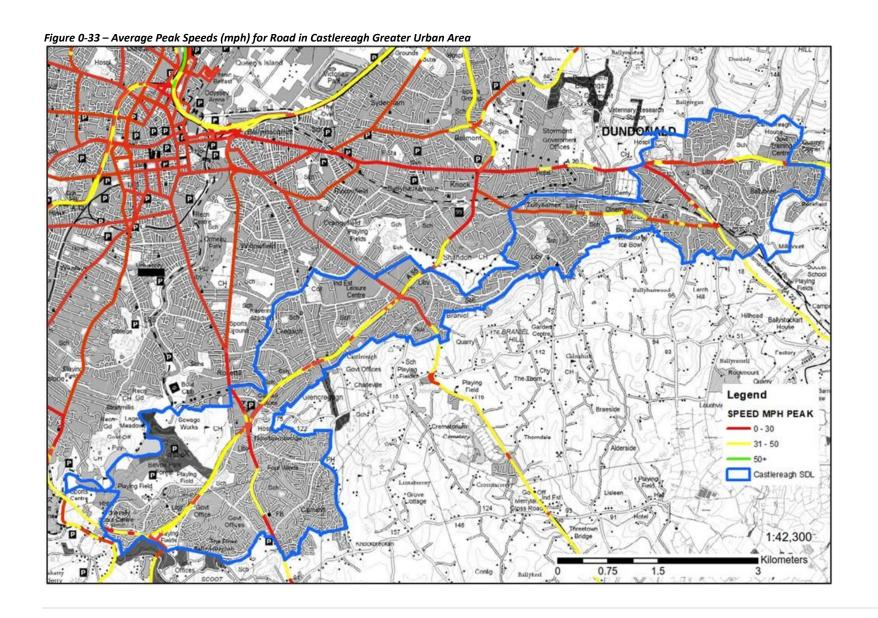
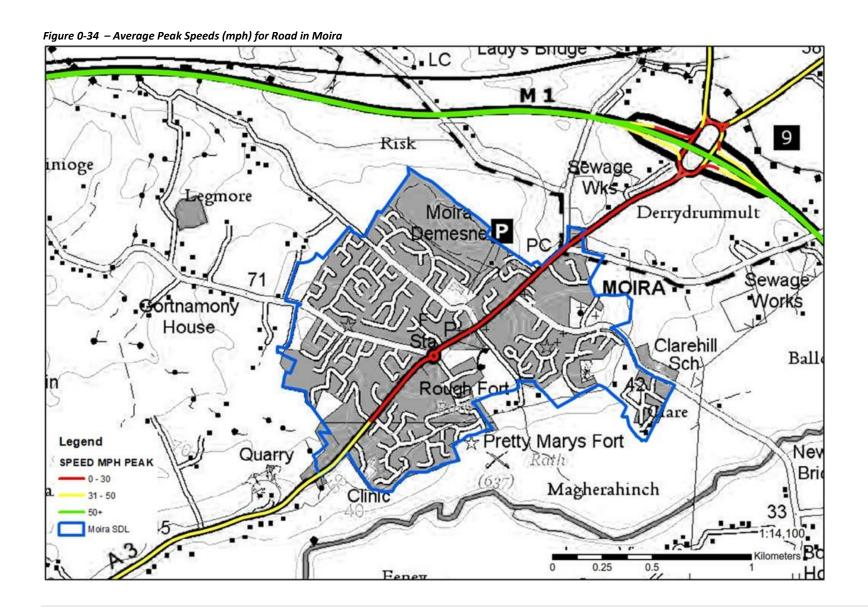


Figure 0-32 – Average Peak Speeds (mph) for Road in Lisburn





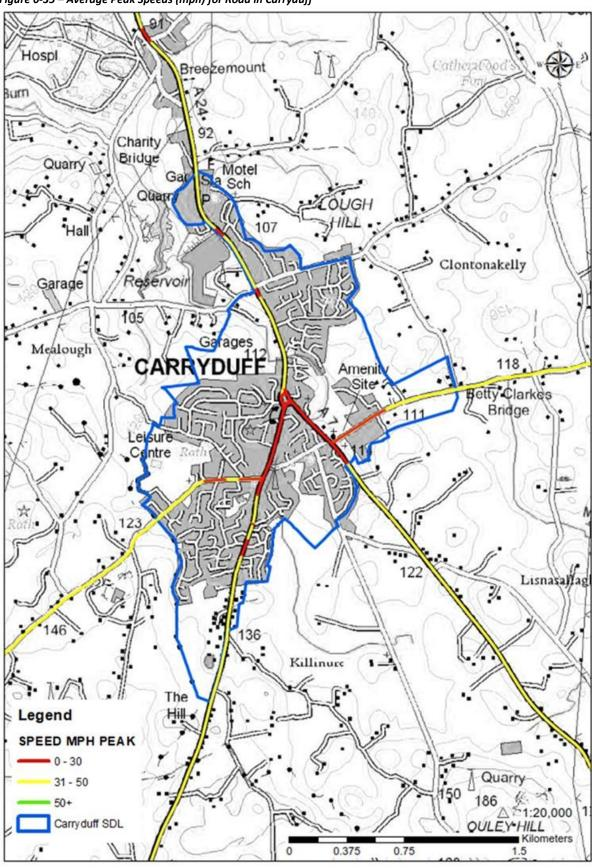
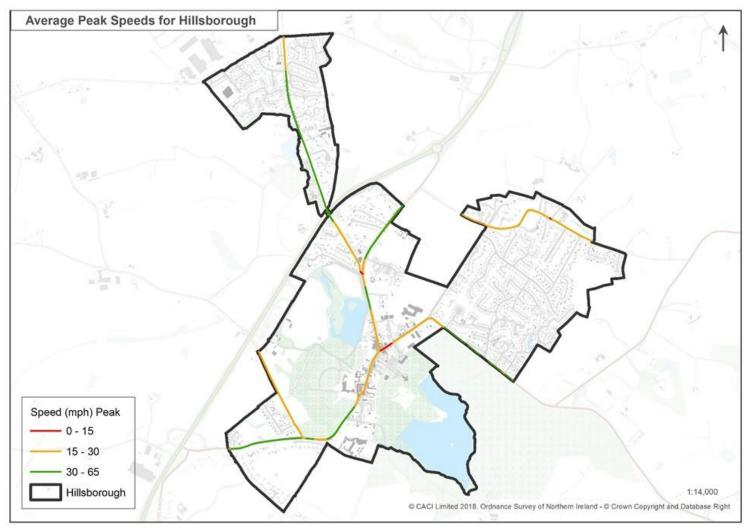


Figure 0-35 – Average Peak Speeds (mph) for Road in Carryduff

Figure 0-36– Average Peak Speeds (mph) for Road in Hillsborough



Lisburn & Castlereagh: Local Transport Study
Section 6 – Road Collision History

Table 0-1- Number of Road Traffic Casualties by Severity and Road User Type in Lisburn City, 2007-2016

		2007-	2011				
Road User Type	All casualties	Fatalities	Serious injuries	Slight injuries			
All Road Users	920	4	80	836			
Pedestrians	117	1	26	90			
Motor Vehicle Users (inc passengers)	716	2	31	683			
Motorcyclists (inc pillion passengers)	49	1	19	29			
Pedal Cyclists	33	0	4	29			
Other Road Users	5	0	0	5			

2012-2016					
All casualties	Fatalities	Serious injuries	Slight injuries		
1,076	6	62	1,008		
102	1	22	79		
896	2	24	870		
41	2	11	28		
33	1	4	28		
4	0	1	3		

	2	007-2016 (combined)
	All casualties	Fatalities	Serious injuries	Slight injuries
٦	1,996	10	142	1,844
1	219	2	48	169
٦	1,612	4	55	1,553
٦	90	3	30	57
٦	66	1	8	57
٦	9	0	1	8

Casualties in Lisburn City 2012-2016 - Modal Split (%)					
Road User Type	All casualties	Fatalities	Serious injuries	Slight injuries	
All Road Users	1,076	6	62	1,008	
Pedestrians	9.5%	16.7%	35.5%	7.8%	
Motor Vehicle Users (inc passengers)	83.3%	33.3%	38.7%	86.3%	
Motorcyclists (inc pillion passengers)	3.8%	33.3%	17.7%	2.8%	
Pedal Cyclists	3.1%	16.7%	6.5%	2.8%	
Other Road Users	0.4%	0.0%	1.6%	0.3%	

Casualties in Lisburn City 2012-2016 - Severity Split (%)					
Road User Type	All casualties	Fatalities	Serious injuries	Slight injuries	
All Road Users	1,076	0.6%	5.8%	93.7%	
Pedestrians	102	1.0%	21.6%	77.5%	
Motor Vehicle Users (inc passengers)	896	0.2%	2.7%	97.1%	
Motorcyclists (inc pillion passengers)	41	4.9%	26.8%	68.3%	
Pedal Cyclists	33	3.0%	12.1%	84.8%	
Other Road Users	4	0.0%	25.0%	75.0%	

Table 0-2- Number of Road Traffic Casualties by Severity and Road User Type in Metropolitan Castlereagh, 2007-2016

		2007-	2011				
Road User Type	All casualties	Fatalities	Serious injuries	Slight injuries			
All Road Users	907	3	60	844			
Pedestrians	63	0	13	50			
Motor Vehicle Users (inc passengers)	734	1	23	710			
Motorcyclists (inc pillion passengers)	75	2	19	54			
Pedal Cyclists	34	0	5	29			
Other Road Users	1	0	0	1			

	2012-2	016	
All casualties	Fatalities	Serious injuries	Slight injuries
1,082	3	51	1,028
76	1	15	60
918	1	17	900
36	1	13	22
46	0	6	40
6	0	0	6

2	007-2016 (combined)	ĺ
All casualties	Fatalities	Serious injuries	Slight injuries
1,989	6	111	1,872
139	1	28	110
1,652	2	40	1,610
111	3	32	76
80	0	11	69
7	0	0	7

Casualties in Metropolitan Castlereagh 2012-2016 - Modal Split (%)						
All casualties	Fatalities	Serious injuries	Slight injuries			
1,082	3	51	1,028			
7.0%	33.3%	29.4%	5.8%			
84.8%	33.3%	33.3%	87.5%			
3.3%	33.3%	25.5%	2.1%			
4.3%	0.0%	11.8%	3.9%			
0.6%	0.0%	0.0%	0.6%			
	All casualties 1,082 7.0% 84.8% 3.3% 4.3%	All casualties Fatalities 1,082	All casualties Fatalities Injuries 1,082 3 51 7.0% 33.3% 29.4% 84.8% 33.3% 33.3% 3.3% 33.3% 25.5% 4.3% 0.0% 11.8%			

Casualties in Metropolitan Castlereagh 2012-2016 - Severity Split (%)							
Road User Type	All casualties	Fatalities	Serious injuries	Slight injuries			
All Road Users	1,082	0.3%	4.7%	95.0%			
Pedestrians	76	1.3%	19.7%	78.9%			
Motor Vehicle Users (inc passengers)	918	0.1%	1.9%	98.0%			
Motorcyclists (inc pillion passengers)	36	2.8%	36.1%	61.1%			
Pedal Cyclists	46	0.0%	13.0%	87.0%			
Other Road Users	6	0.0%	0.0%	100.0%			

Table 0-3- Number of Road Traffic Casualties by Severity and Road User Type in Moira, 2007-2016

	2007-2011			2012-2016			2007-2016 (combined)					
Road User Type	All casualties	Fatalities	Serious injuries	Slight injuries	All casualties	Fatalities	Serious injuries	Slight injuries	All casualties	Fatalities	Serious injuries	Slight injuries
All Road Users	44	0	2	42	45	1	2	42	89	1	4	84
Pedestrians	7	0	1	6	7	1	0	6	14	1	1	12
Motor Vehicle Users (inc passengers)	32	0	0	32	32	0	1	31	64	0	1	63
Motorcyclists (inc pillion passengers)	3	0	1	2	3	0	0	3	6	0	1	5
Pedal Cyclists	2	0	0	2	3	0	1	2	5	0	1	4
Other Road Users	0	0	0	0	0	0	0	0	0	0	0	0

Casualties in Moira 2012-2016 - Modal Split (%)						
Road User Type	All casualties	Fatalities	Serious injuries	Slight injuries		
All Road Users	45	1	2	42		
Pedestrians	15.6%	100.0%	0.0%	14.3%		
Motor Vehicle Users (inc passengers)	71.1%	0.0%	50.0%	73.8%		
Motorcyclists (inc pillion passengers)	6.7%	0.0%	0.0%	7.1%		
Pedal Cyclists	6.7%	0.0%	50.0%	4.8%		
Other Road Users	0.0%	0.0%	0.0%	0.0%		

Casualties in Moira 2012-2016 - Severity Split (%)						
Road User Type	All casualties	Fatalities	Serious injuries	Slight injuries		
All Road Users	45	2.2%	4.4%	93.3%		
Pedestrians	7	14.3%	0.0%	85.7%		
Motor Vehicle Users (inc passengers)	32	0.0%	3.1%	96.9%		
Motorcyclists (inc pillion passengers)	3	0.0%	0.0%	100.0%		
Pedal Cyclists	3	0.0%	33.3%	66.7%		
Other Road Users	0	0.0%	0.0%	0.0%		

Table 0-4- Number of Road Traffic Casualties by Severity and Road User Type in Carryduff, 2007-2016

	2007-2011						
Road User Type	All casualties	Fatalities	Serious injuries	Slight injuries			
All Road Users	139	0	7	132			
Pedestrians	10	0	2	8			
Motor Vehicle Users (inc passengers)	120	0	3	117			
Motorcyclists (inc pillion passengers)	4	0	1	3			
Pedal Cyclists	5	0	1	4			
Other Road Users	0	0	0	0			

2012-2016						
All casualties	Fatalities	Serious injuries	Slight injuries			
159	1	14	144			
3	0	1	2			
147	1	12	134			
6	0	1	5			
3	0	0	3			
0	0	0	0			

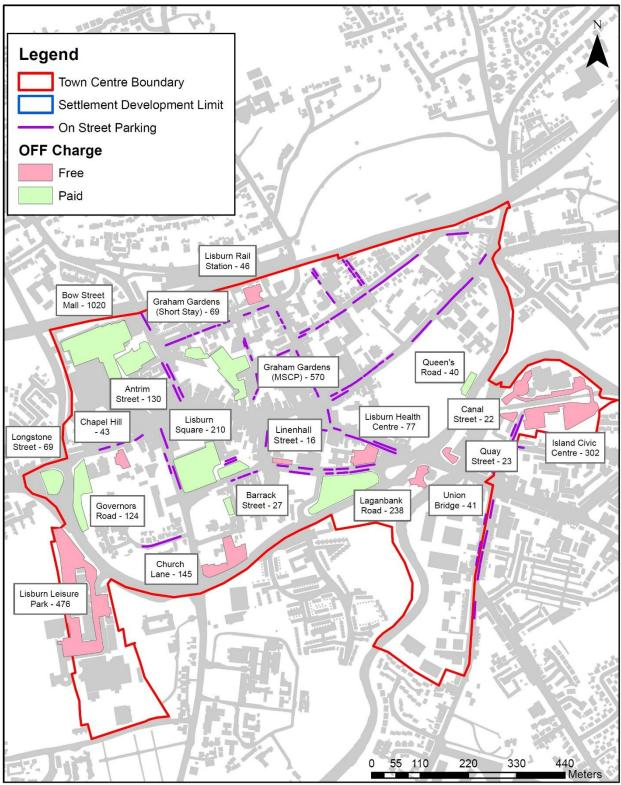
2	2007-2016 (combined)								
All casualties	Fatalities	Serious injuries	Slight injuries						
298	1	21	276						
13	0	3	10						
267	1	15	251						
10	0	2	8						
8	0	1	7						
0	0	0	0						

Casualties in Carryduff 2012-2016 - Modal Split (%)						
All casualties	Fatalities	Serious injuries	Slight injuries			
159	1	14	144			
1.9%	0.0%	7.1%	1.4%			
92.5%	100.0%	85.7%	93.1%			
3.8%	0.0%	7.1%	3.5%			
1.9%	0.0%	0.0%	2.1%			
0.0%	0.0%	0.0%	0.0%			
	All casualties 159 1.9% 92.5% 3.8% 1.9%	All casualties Fatalities 159 1 1.9% 0.0% 92.5% 100.0% 3.8% 0.0% 1.9% 0.0%	All casualties Fatalities injuries 159 1 14 1.9% 0.0% 7.1% 92.5% 100.0% 85.7% 3.8% 0.0% 7.1% 1.9% 0.0% 0.0%			

Casualties in Carryduff 2012-2016 - Severity Split (%)						
Road User Type	All casualties	Fatalities	Serious injuries	Slight injuries		
All Road Users	159	0.6%	8.8%	90.6%		
Pedestrians	3	0.0%	33.3%	66.7%		
Motor Vehicle Users (inc passengers)	147	0.7%	8.2%	91.2%		
Motorcyclists (inc pillion passengers)	6	0.0%	16.7%	83.3%		
Pedal Cyclists	3	0.0%	0.0%	100.0%		
Other Road Users	0	0.0%	0.0%	0.0%		

Lisburn & Castlereagh: Local Transport	Study
	Continu 7 Doubing Drovinion
	Section 7 – Parking Provision

Figure 0-37 – Parking Provision Locations in Lisburn



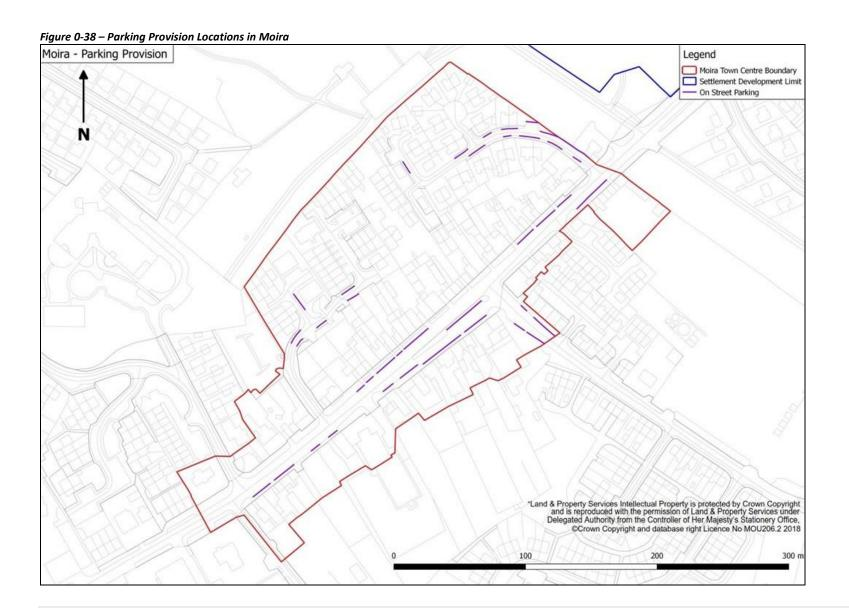


Figure 0-39 – Parking Provision Locations in Carryduff

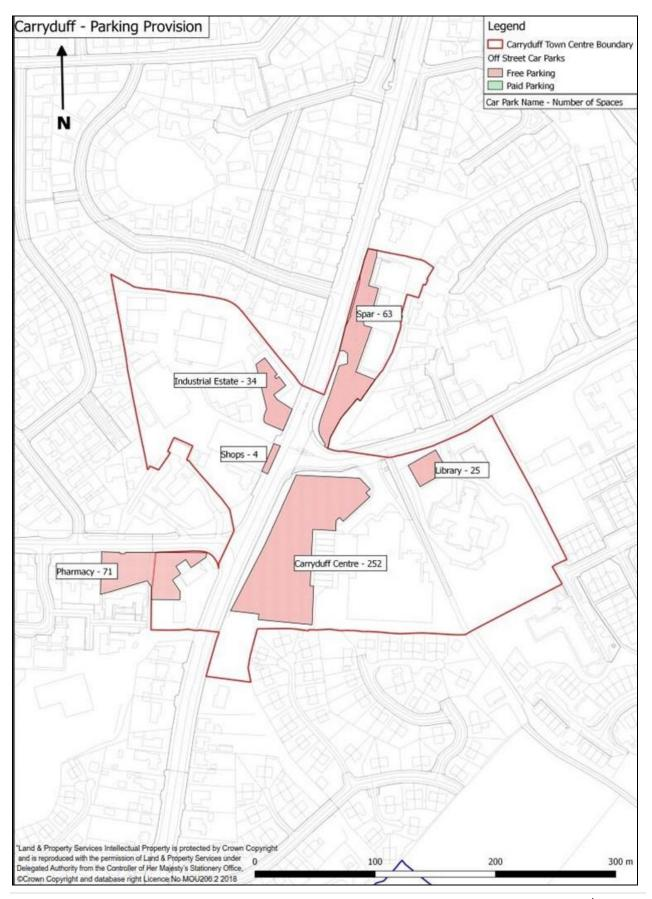


Figure 0-40 – Parking Provision Locations in Hillsborough

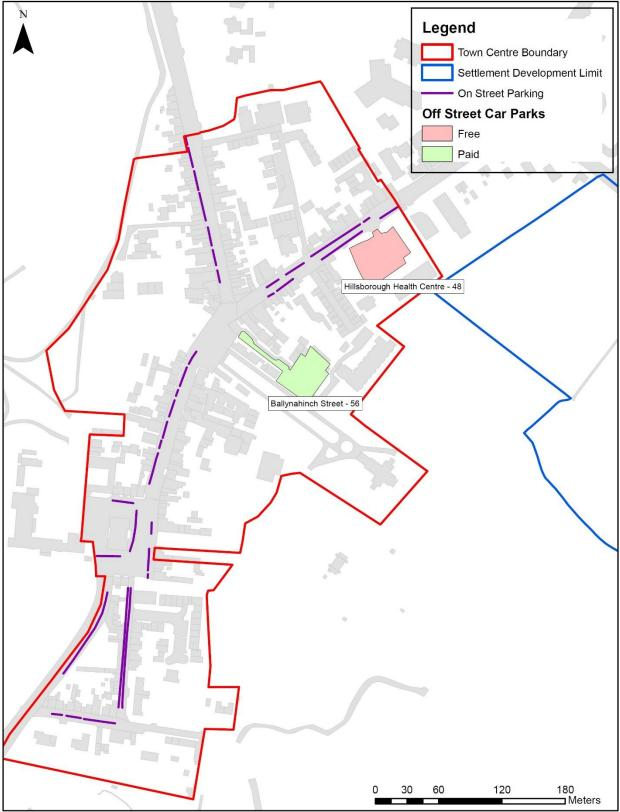


Table 0-5 – Off-street Parking Provision by Spaces and Type in Lisburn City

Reference	Car Park Name	Free/Paid	Tariff Reference	Ownership	Total Number of Spaces	Number of Disabled Spaces
L1_CP_01	Antrim Street	Paid	£0.70 per hour	Council	130	2
L1_CP_02	Laganbank Road	Paid	£0.70 per hour	Council	238	6
L1_CP_03	Smithfield Square East	Paid	£0.70 per hour	Council	52	3
L1_CP_04	Quay Street	Free	N/A	Council	23	0
L1_CP_05	Queen's Road	Paid	£0.30 per hour	Council	40	2
L1_CP_06	Union Bridge	Free	N/A	Council	41	3
L1_CP_07	Barrack Street	Paid	£0.50 per hour	Council	27	0
L1_CP_09	Governor's Road	Paid	£0.40 per hour	Council	124	1
L1_CP_10	Longstone Street	Paid	£0.40 per hour	Council	69	0
L1_CP_11	Island Civic Centre	Free	N/A	Council	302	15
L1_CP_13	Linenhall Street	Free	N/A	Private	16	2
L1_CP_14	Graham Gardens (MSCP + McKeown St)	Paid	£0.90 per hour	Private	570	6
L1_CP_15	Graham Gardens (Short Stay)	Paid	£0.90 per hour	Private	69	0
L1_CP_16	Church Lane	Free	N/A	Private	145	0
L1_CP_17	Lisburn Square	Paid	£0.80 per hour	Private	210	4
L1_CP_18	Bow Street Mall	Paid	£0.90 per hour	Private	1020	20

L1_CP_19	Chapel Hill	Free	N/A	Private	43	0
L1_CP_20	Lisburn Train Station	Free	N/A	Private	46	2
L1_CP_21	Lisburn Health Centre	Free	N/A	Private	77	7
L1_CP_22	Canal Street	Free	N/A	Private	22	0
L1_CP_24	Lisburn Leisure Park	Free	N/A	Private	476	19
					3,740	75

Table 0-6 – Off-street Parking Provision by Spaces and Type in Moira

Off Street Parking – Moira									
Site Name	Free/Paid	Tariff Reference	Ownership	Total Number of Spaces	Includes Number of Disabled Spaces	Weekday AM Parking Occupancy	Weekday PM Parking Occupancy		
Moira Park and Ride	Free	N/A	Private	91	5	107%	109%	123	
Moira Park and Ride Overflow	Free	N/A	Private	94	0	103%	87%	3 - 3	
Main Street	Free	N/A	Council	59	5	92%	97%	828	
	82		TOTAL	244	10		28		

This table has been augmented with parking occupancy data collected by AECOM throughout October and November 2017. The AM and PM weekday data was surveyed between 10:00-12:00 and 13:30-15:00 respectively. The weekend data was recorded on a Saturday around midday.

Table 0-7 – Off-street Parking Provision by Spaces and Type in Carryduff

Ref	Site Name	Free/Paid	Tariff Reference	Ownership	Total Number of Spaces	Number of Disabled Spaces
D2 CP 01	Carryduff Centre	Free	N/A	Private	252	8
	Estate					
D2_CP_05	Estate Shops	Free	N/A	Private	4	0
D2_CP_05 D2_CP_06		Free Free	N/A N/A	Private Private	4 71	0

Table 0-8 – Off-street Parking Provision by Spaces and Type in Hillsborough

Reference	Car Park Name	Free/Paid	Tariff Reference	Ownership	Total Number of Spaces	Number of Disabled Spaces
H1_CP_01	Ballynahinch Street	Paid	1	Council	56	3
H1_CP_02	Hillsborough Health Centre	Free	N/A	Private	48	2
		Total			104	5

Table 0-9 – On-street Parking Provision by Spaces and Type in Lisburn City

Parking Length Description	Number of Parking Spaces	% of Total Spaces
Unrestricted Kerb	120	28%
Unrestricted Disabled Persons Bay	4	1%
Pay & Display 8am-6pm Monday-Saturday 1 hour no return within 1 hour	62	15%
Pay & Display 8am-6pm Monday-Saturday 2 hours no return within 1 hour	166	39%
Disabled persons bay limited waiting 8am- 6.30pm Monday-Saturday max stay 2 hours no return within 1 hour	19	4%
Limited waiting 8am-6.30pm Monday- Saturday 1 hour no return within 1 hour	12	3%
Limited waiting 8am-6.30pm Monday- Saturday 2 hour no return within 1 hours	10	2%
Limited waiting 8am-6pm Monday- Saturday 2 hour no return within 1 hours	5	1%
Loading only	2	0%
Loading only Monday-Saturday 8am-6pm	10	2%
No Waiting except Taxis	3	1%
Coaches	2	0%
Electric Vehicles	0	0%
Other – No designation	10	2%
Total	425	100%

Table 0-10 – On-street Parking Provision by Spaces and Type in Moira

Parking Length Description	Number of Parking Spaces	Percentage of Total Spaces
Disabled Bay- 8:30 am-6pm Mon-Sat 1 hour no return within 1 hour	1	1.1%
Disabled Bay- 8am-6:30pm Mon-Sat 1 hour no return within 2 hours	2	2.2%
Limited Waiting 8:30am-6pm Monday-Saturday 1 hour no return within 1 hour	21	22.8%
Limited Waiting 8am-6:30pm Monday-Saturday 1 hour no return within 2 hours	23	25.0%
Limited Waiting 8am-6pm Monday-Saturday 1 hour no return within 1 hour	1	1.1%
Unrestricted Kerb	44	47.8%
Total	92	100%

 ${\it Table~0-11-On-street~Parking~Provision~by~Spaces~and~Type~in~Hills borough}$

Parking Length Description	Number of Parking Spaces	% of Total Spaces
Unrestricted Kerb	108	62%
Unrestricted Disabled Persons Bay	1	1%
Limited waiting 8am-6pm Monday- Saturday 1 hour no return within 1 hour	27	16%
Limited waiting 8am-6.30pm Monday-Saturday 1 hour no return within 1 hour	5	3%
Limited waiting 8:30am-6:30pm Monday-Saturday 1 hour no return within 1 hour	33	19%
Total	174	100%