

Position Paper 12: Open Space, Sport & **Outdoor Recreation**

November 2019

Contents

Page

Execu	utive Summary	2
1.0	Introduction	4
2.0	Regional Policy Context	4
3.0	Existing Development Plan	8
4.0	Other Key Documents	12
5.0	Open Space, Sport & Outdoor Recreation Profile	13
6.0	Key Findings & Conclusion	23

Appendices

- Appendix 1 Community Greenways within the LCCC area
- Appendix 2 Pitches within the LCCC area
- Appendix 3 Children's Playgrounds
- Appendix 4 Council-Owned Indoor Provision
- Appendix 5 Main Outdoor Activities within LCCC
- Appendix 6 Open Space Typologies

Executive Summary

This Position Paper aims to provide an overview of open space, sport and recreation provision in Lisburn & Castlereagh City Council to assist in the preparation of the Local Development Plan 2032.

Any future decision making will need to be made within the context of a Sustainability Appraisal under the provision of Planning (Northern Ireland) Act 2011. This paper is therefore intended to generate Member's ideas on how planning can best accommodate the need for open space, sport and outdoor recreation facilities.

It is important to stress that in compiling the Position Paper the best information available has been used however it may need revised in light of the release of any new data

The paper provides an update on the Position Paper that was published in 2015 as part of the preparation of the Preferred Options Paper and has been informed through an independent audit of open space provision undertaken by professional consultants. This audit of open space provision was undertaken as part of the Council's Open Space Strategy which will inform the Local Development Plan. In particular where the Open Space Strategy has identified spatial deficiencies in types of open space provision, it is expected that this will inform land use zonings, designations and key site requirements at Local Policies Plan stage

The aims of the paper are:

- To provide baseline information which will inform the Local Development Plan;
- To assess the land use needs of a growing population in Lisburn & Castlereagh City Council and to consider the adequacy of the existing provision for open space, sport and outdoor recreation provision; and

• To provide the spatial representation of the Council's Community Plan and have regard to other plans and strategies being undertaken by the Council.

1.0 INTRODUCTION

- 1.1 This paper examines the open space, sport and outdoor recreation provision within Lisburn & Castlereagh City Council.
- 1.2 Chapter 2 sets out the regional policy context on open space, sport and outdoor formulated within the context of the Regional Development Strategy and regional planning policies contained in Planning Policy Statements (PPS) and the Strategic Planning Policy for Northern Ireland (SPPS).
- 1.3 Chapter 3 outlines the current policy approach in the existing Development Plan Context.
- 1.4 Chapter 4 outlines other key documents (non-planning) that provide guidance on open space, sport and outdoor recreation provision.
- 1.5 Chapter 5 provides an overview of the open space and recreational provision within the Council area. Information has been derived from the Open Space Audit, carried out by external consultants as part of an overall Open Space Strategy for the Council.
- 1.6 The key findings and conclusion are provided in Chapter 6.

2.0 REGIONAL POLICY CONTEXT

2.1 The Regional Policy Context is provided by the Regional Development Strategy (RDS) 2035, Strategic Planning Policy Statement for Northern Ireland (SPPS) and regional Planning Policy Statements (PPSs) where relevant. A summary of these documents as they relate to plan making and open space, sport and outdoor recreation is provided in the following sections.

Regional Development Strategy (RDS 2035)

- 2.2 The 2035 RDS provides an overarching strategic planning framework to facilitate and guide the public and private sectors in support of the Programme for Government. The RDS has a statutory basis prepared under the Strategic Planning (Northern Ireland) Order 1999. Local development plans must 'take account' of the RDS.
- 2.3 The RDS promotes the link between environment, health and wellbeing and places emphasis on supporting healthy lifestyles and the promotion of health in the community.
- 2.4 The RDS recognises the importance of accessible green infrastructure and the benefits it can offer not only to people but to urban and rural renaissance and to improving the overall environment. The guidance set out in RG 7 'Supporting urban and rural renaissance' promotes recreational space within cities, towns and neighbourhoods, and advises that new developments or plans should make provision for adequate green and blue infrastructure (green infrastructure includes parks and green spaces; blue infrastructure includes ponds, streams and lakes). The RDS highlights the importance of community greenways and require these areas to be protected and enhanced as part of the network of open spaces in the Belfast Metropolitan Urban Area (BMUA) (SFG5: Protect and enhance the guality of the setting of the BMUA and its environmental assets). The green network provides opportunities to link walking and cycling routes to heritage and other areas of recreational interest. These recreation and amenity networks present an opportunity for people to get active, and promote the health and well-being of those living in urban areas.

Strategic Planning Policy Statement (SPPS)

- 2.5 The SPPS sets regional strategic objectives for open space, sport and outdoor recreation proposals which are to:-
 - Safeguard existing open space and sites identified for future such provision;

- ensure that areas of open space are provided as an integral part of new residential development and that appropriate arrangements are made for their management and maintenance in perpetuity;
- facilitate appropriate outdoor recreational activities in the countryside that do not negatively impact on the amenity of existing residents;
- ensure that new open space areas and sporting facilities are convenient and accessible for all sections of society, particularly children, the elderly and those with disabilities;
- achieve high standards of siting, design and landscaping for all new open space areas and sporting facilities; and
- ensure that the provision of new open space areas and sporting facilities is in keeping with the principles of environmental conservation and helps sustain and enhance biodiversity.

Role of the Local Development Plan

- 2.6 The SPPS states that in plan making, Councils should bring forward an Open Space Strategy that must reflect the aim, objectives and policy approach of the SPPS, tailored to the specific circumstances of the plan area. The Local Development Plan (LDP) should make adequate provision for open space informed by an assessment of existing open space provision and future needs, and by liaising with other interested bodies.
- 2.7 There will be a policy presumption against the loss of open space to competing land uses in the LDP irrespective of its physical condition and appearance.
- 2.8 The LDP should contain a policy requiring new residential development of an appropriate scale to provide adequate and well-designed open space as an integral part of the development.
- 2.9 The LDP should also contain policy for the consideration of outdoor recreation in the countryside, taking account of visual and residential amenity, public

safety, impact on nature conservation, landscape character, archaeology or built heritage and accessibility.

- 2.10 Zonings for future needs should take into account the following:-
 - Accessibility to and from existing and proposed housing areas;
 - The potential for any detrimental impact on biodiversity or on sensitive environmental areas and features;
 - The contribution that open space can make to the quality of the environment, sense of place and community life;
 - The importance of protecting linear open spaces such as pedestrian and cycle routes, community greenways, former railway lines and river and canal corridors many of which are valuable in linking larger areas of open space and providing important wildlife corridors / ecological networks;
 - Promoting and protecting public access to and along the coast;
 - Making adequate provision of green and blue infrastructure; and
 - Identifying and designating areas of open space which perform a strategic function, such as landscape wedges in urban areas.

Planning Policy Statement 8 Open Space, Sport & Outdoor Recreation

- 2.11 PPS 8 Open Space, Sport & Outdoor Recreation sets out the Department's policies for open space. It contains the following operational planning policies in relation to open space:
 - Policy OS 1 Protection of Open Space
 - Policy OS 2 Public Open Space in New Residential Development
 - Policy OS 3 Outdoor Recreation in the Countryside
 - Policy OS 4 Intensive Sports Facilities
 - Policy OS 5 Noise Generating Sports and Outdoor Recreational Activities
 - Policy OS 6 Development of Facilities ancillary to Water Sports
 - Policy OS 7 The Floodlighting of Sports and Outdoor Recreational Facilities

2.12 Another relevant regional policy is PPS 7: Quality Residential Environments which requires adequate provision of public and private open space and landscaped areas as an integral part of any new residential development.

Transitional Period

2.13 A transitional period will operate until such times as a Plan Strategy for the Lisburn & Castlereagh City Council area has been adopted. During the transitional period planning authorities will apply existing policy contained within the above mentioned policy together with the SPPS. Any conflict between the SPPS and any policy retained under the transitional arrangements must be resolved in favour of the provisions of the SPPS.

3.0 EXISTING DEVELOPMENT PLAN

Belfast Metropolitan Area Plan 2015 (BMAP)

- 3.1 The Belfast Metropolitan Area Plan 2015 is a development plan prepared under the provisions of Part 3 of the Planning (Northern Ireland) Order 1991 by the former Department of the Environment (DoE). The Plan covers the City Council areas of Belfast, Lisburn and the Borough Council areas of Carrickfergus, Castlereagh, Newtownabbey and North Down. The Plan was adopted on 9th September 2014, however the Court of Appeal declared the adopted plan unlawfully adopted on 18th May 2017.
- 3.2 As a result, the existing Development Plans covering the Council area are as follows:
 - Belfast Urban Area Plan (BUAP) 2001
 - Lisburn Area Plan (LAP) 2001
 - Carryduff Local Plan 1988-1993
 - Ballymacoss Local Plan
 - Lisburn Town Centre Plan
 - Lagan Valley Regional Park Local Plan 2005

- 3.3 BMAP in its post-inquiry form was at an advanced stage and therefore remains a material consideration. Draft BMAP (November 2004) in its preinquiry form also remains a material consideration in conjunction with recommendations of the Planning Appeals Commission Public Local Inquiry Reports.
- 3.4 Volume 3 and Volume 5 of Draft BMAP 2015 sets out policies on the former Lisburn and Castlereagh Districts respectively ("District Proposals"). These policies have been developed in the context of the Plan Strategy and Framework contained in Volume 1 of the Plan and are in general conformity with the RDS.
- 3.5 BMAP outlines the following with respect to Open Space, Sport and Outdoor Recreation:-
- 3.6 The Open Space, Sport and Outdoor Recreation Strategy promotes the concept of Community Greenways (Policy OS 1), which seek to re-establish corridor links between parks and natural areas to create a network of urban open space and provides policy guidance for new open space provision. In addition, Policy OS2 encourages the provision of new open space inside the Metropolitan Development Limit and Settlement Development Limits (subject to criteria).
- 3.7 The Plan acknowledges the large variety of open space, sport and outdoor recreational areas within Lisburn & Castlereagh City Council and identifies all areas of exiting open space above one hectare on Map No. 3 Metropolitan Lisburn and Map No. 2/001 Metropolitan Castlereagh. It takes account of privately owned playing fields, grassland areas, glens, parks, walkways and casual play areas located within housing areas.
- 3.8 In order to properly analyse open space provision within Lisburn & Castlereagh City Council, BMAP completed an open space audit which included an evaluation of all public and private open spaces and identified the different functions they serve. It assessed outdoor open space provision

9

against the National Playing Fields Association (NPFA) which recommend a minimum standard of 2.4 hectares 'outdoor playing space' per 1000 population and studied their distribution and accessibility on a ward level.

3.9 Table 1 details the open space that was identified for both Lisburn & Castlereagh in BMAP.

Table 1: Open Space identified in BM

	Outdoor	Children's Play	Amenity Open	Private Open
	Sports (ha)	Space (ha)	Space (ha)	Space (ha)
Lisburn	83.85	54.31	229.16	205.57
City				
Council				
Castlereagh	79.39	25.72	174.83	172.72
Borough				
Council				
TOTAL	163.85	80.03	403.99	378.29

3.10 BMAP also identified several areas that were to be protected for future open space provision within Lisburn & Castlereagh (Table 2).

Table 2: BMAP Future Open Space Provision

Address	Area	Area Proposals	
	(hectares)		
West	37.43	Area to be protected for informal	Lisburn City
Lisburn		recreation / amenity purposes as	Council
		part of the overall development of	
		the West Lisburn employment /	
		industrial zoning.	
Lands adj to	23.59	23.59 Area to be developed as extension	
Magheralave		to Duncan's Park & for new open	Council
Road			

		space provision in association with	
		proposed housing expansion.	
Hillsborough	1.4*	Council intend to develop this area	Lisburn City
Road,		as a riverside walkway / parkland	Council
Dromara		area.	

* This area has been provided

Community Greenways

- 3.11 BMAP promotes the concept of Community Greenways which seek to reestablish corridor links between parks and natural areas to create a network or urban open space. Community Greenways provide places for both recreation and exercise alongside opportunities for pedestrian and cycle routes as well as wildlife habitats. Both publicly owned open space and private land are included – even where public access is not permitted, the green space can still provide important linkages and visual amenity within the urban area. Where public access is not available, BMAP detailed an alternative pedestrian route to provide a means of circumventing the private areas.
- 3.12 Following the changes to the Council boundaries in April 2015, 8 Community Greenways (as identified in BMAP) remain within Lisburn & Castlereagh City Council – see Table 3. Further details on each of the Community Greenways is provided in Appendix 1.

BMAP Reference	Community Greenway
MCH 41/03*	Castlereagh Escarpment / Lagan Valley Regional Park (LVRP)
MCH 41/04*	Castlereagh Escarpment / Lagan Valley Regional Park (LVRP)
	at Belvoir
MCH 41/05	Enler Greenway
MCH 41/06*	Comber Greenway
LC 39/01	Friend's School / Belfast Hills
LC 39/02	Friend's School / River Lagan

Table 3: Community Greenways identified in BMAP

LC 39/03	Friends School / Wallace Park / Millbrook / Lagan Valley		
	Regional Park		
LC 39/04	Friends School / Lagan Valley Regional Park (LVRP)		
ML 23/02*	Lagan Valley Regional Park (LVRP) / Colin Valley Golf Course		

* Community Greenway continues into Belfast City Council

4.0 OTHER KEY DOCUMENTS

Play and Leisure Policy Statement for Northern Ireland

4.1 This policy statement, produced by the Office of the First Minister and deputy First Minister in 2011, aims to improve current play and leisure provision for all children and young people aged 0-18 years. This strategy will help deliver on the aims of the ten-year strategy for children and young people in Northern Ireland 2006-2016 and aims to improve current play and leisure provision.

Sport Matters – The NI Strategy for Sport and Physical Recreation 2009-2019

4.2 Delivered by Sport NI working in partnership with the Department of Culture, Arts and Leisure, the Strategy sets out a new shared sporting vision of 'a culture of lifelong enjoyment and success in sport', as well as the key strategic priorities for sport and physical recreation to deliver a range of sporting outcomes and support the wider social agenda in areas such as education, health, the economy and the development of communities over the period 2009-2019. It explains how sport in Northern Ireland will be developed over the next ten years affirming the Government commitment to put in place effective structures and mechanisms in support of the vision.

Active Places Research Report 2009 & 2014 Update

4.3 This report completed by Sport NI identified unmet demand and shortfalls for sports facilities such as sports halls, swimming pools, tennis courts, athletic facilities and pitches in Northern Ireland. It presents opportunities for facility providers to strategically address key issues and unmet facility demands identified in their existing and proposed geographical areas. Unlike the 2009 Report, the 2014 update does not present tables for Athletics Tracks or Swimming Pools – in both instances the perceived shortfall has either been met, or is so minimal, that it cannot be attributed to one District Council area.

4.4 The facility shortfall tables presented in the 2009 Report excluded school sports facilities due to their limited availability for community use. However, in light of recent Community Use of Schools guidance published by Sport NI and the Department for Education, it is important to recognise the potential value of school sports facilities in addressing the facility shortfalls throughout Northern Ireland.

Community Use of Schools (January 2014)

4.5 This document was produced as the result of collaborative work between the Department of Culture, Arts and Leisure, Sport NI, Department of Education and other educational and non-educational stakeholders. This document provides practical guidance to achieving community use of schools sports facilities.

5.0 OPEN SPACE, SPORT & OUTDOOR RECREATION PROFILE IN LISBURN & CASTLEREAGH CITY COUNCIL AREA

- 5.1 Open space can enhance the character of residential areas, civic buildings, conservation areas and archaeological sites. It can also help to attract business and tourism and thereby contribute to the process of urban regeneration. The use being made of the countryside for a range of sporting and outdoor recreational activities, particularly where these are associated with farm diversification, can contribute to the process of rural regeneration and help promote natural resource tourism.
- 5.2 Open space is not only used for exercise and relaxation purposes. It can also enhance the character of an area and improve the quality of urban life by providing important green lungs, health benefits, visual breaks from development, reducing flood risk and protecting wildlife habitats in built up areas.

- 5.3 Sport and outdoor recreation can make a significant contribution to our economy, our environment, our society and plays an important role in the life of the Northern Ireland population. Sport has an important role in:
 - Tackling social exclusion
 - Reducing anti-social behaviour
 - Improving community cohesion
 - Promoting healthy lifestyles
 - Urban regeneration
 - Child / personal development

Existing Outdoor Sport Provision

- 5.4 Throughout the Council area, there are a number of outdoor playing fields and sports pitches. Most of these are located within Lisburn City, the towns and villages and includes all council owned and privately owned facilities that are open to the public. A breakdown of pitch and outdoor sport provision provided within Lisburn & Castlereagh City Council are identified in Appendix 2. Lisburn & Castlereagh City Council owns and maintains a large variety of open space, sport and outdoor recreational areas throughout the Council area. This includes a number of playing fields such as those at Cairnshill (Castlereagh) and Limetree Avenue (Lisburn).
- 5.5 There are also privately-owned playing fields including those belonging to Lisnagarvey Hockey Club and Carryduff GAC and other areas of open space including private playing fields in the education sector and grassland areas, glens, parks, walkways and casual play areas located within housing areas

Existing Children's Play Space Provision

5.6 Throughout the Council area, there are a number of children's outdoor play areas. Most of these are located within Lisburn City, the towns and villages and includes all 'useable' casual or informal space for children's play within housing areas along with local playgrounds and equipped playgrounds. The total number of children's equipped play areas provided by Lisburn & Castlereagh City Council is set out in Appendix 3.

Existing Indoor Recreation and Leisure Provision

5.7 Outdoor recreation and leisure facilities are also complimented by indoor facilities (Details of existing indoor provision is provided in Appendix 4). Lagan Valley LeisurePlex in Lisburn has one of the biggest leisure pools in Ireland, competition and diving pools along with gym and outdoor football pitches. Lough Moss Leisure Centre in Carryduff has an all-weather synthetic pitch, outdoor pitches, multi-functional sports hall, gym, dance and boxing studio. These facilities are further complimented by three Activity Centres located within Lisburn City Centre (Glenmore, Kilmakee and Grove). These centres provide locally focussed recreation opportunities and promote a wide range of leisure activities to the public. Public provision of indoor recreation and leisure facilities in the villages and rural areas are mainly supplemented by various community and church halls and private clubs.

Community Greenways

- 5.8 As referred to previously, Community Greenways are green space networks, which enhance existing open space provision by linking areas together. Greenways can have recreational, ecological and aesthetic roles. In the urban area, they can ideally offer pedestrians the opportunity to walk from one area to another via pleasant green surroundings. Community Greenways may also act as a cycle network, allowing cyclists to have a safer journey with less noise & pollution. Whilst river corridors and disused railway lines can also provide a haven for wildlife, Community Greenways may also act as corridors linking areas of open space in urban areas with the countryside. Private open space can also be part of greenways where public access is not allowed, the green space still provides some visual amenity within the built up area. Where public access is not available, BMAP detailed an alternative pedestrian route to provide a means of circumventing the private areas these routes were intended to retain an appreciation of the greenway route.
- 5.9 BMAP considered that all Community Greenways should meet at least one of the following criteria:-
 - Offer recreational linkage;
 - Offer ecological / environmental linkage; or

- As a source of visual / recreational amenity
- 5.10 Details of the Community Greenways within the LCCC area are contained in Appendix 1.

Amenity Open Space Provision

- 5.11 In addition to the outdoor play space provided within LCCC, there are many parks, gardens and other outdoor areas that offer opportunities. Parks such as Castle Gardens, Hillsborough Forest, Wallace Park, Moat Park and Moira Demesne provide for dog walking, jogging, children's play and other recreational activities.
- 5.12 The Lagan Valley Regional Park is a significant recreational resource and has variable urban and rural character, mature woodland, agricultural fields and much grassland diversity. While the majority of the Regional Park within the Council area is in agricultural use, there are areas within the Settlement Development Limit of Lisburn City which consist of amenity parklands and casual recreation areas focused on the riverside corridor. These recreation areas make a major contribution to the enjoyment of the Park, as well as playing a vital role in sustaining the well-established parkland character.
- 5.13 The **Belfast Hills** are a striking landscape feature which frame Lisburn City to the north and provide Lisburn with its unique natural setting. The Hills are important for their landscape, natural heritage and visual amenity, however, they also offer a resource for countryside recreation. Much of the land within the Belfast Hills is privately owned which limits formal access. BMAP designated a series of access points to address this problem and provide for countryside recreation and amenity development however the three access points within Lisburn & Castlereagh City Council transferred to Belfast City Council in April 2015.
- 5.14 Lisburn & Castlereagh City Council also offer many outdoor activities which appeal to tourists & residents alike. Further details of these activities can be found in Position Paper 11 Tourism and also at Appendix 5 of this paper.

Open Space Standards

- 5.15 Best practice guidance suggests that open space standards should contain three elements:
 - Quantity an amount of space per house unit or head of population. The Fields in Trust (formerly National Playing Fields Association) recommends a minimum standard for 'outdoor playing space' of 2.4 hectares per 1000 population. Outdoor playing space is made up of two main components. The first of these is land provided for outdoor sport, principally for youths and adults. The second is playing space for children.
 - Quality a benchmark against which quality can be measured. Open spaces need to be 'fit for purpose' and serve local communities by providing a level of service and functional provision to meet informal leisure and recreational needs.
 - Accessibility this is a key component of open space. Open spaces need to serve local communities and deliver locally accessible open space providing a local resource that addresses daily needs, supports access by walking, cycling, horse riding and public transport, supports unsupervised use with safe accessibility and promotes informal recreation and exercise e.g. dog walking, health walking or general passive use.

Open Space Audit Methodology

5.16 The Open Space Audit, carried out by consultants as part of the Council's Open Space Strategy, involved the site visits and review of 351 no. open space sites, of over 0.5 hectares in site, throughout the Council area.

Each site was categorised (see Appendix 6 for Open Space Typologies) and information such as site facilities, planting, physical site features, context and built / natural features recorded, along with a recommendation for potential improvements.

Types of Open Space within LCCC

5.17 Eight open space typologies were used, each having a variety of uses and secondary uses / characteristics. The following chart illustrates that the largest category of open space is Amenity Greenspace (162 sites) followed by Playing Pitches (63 sites)

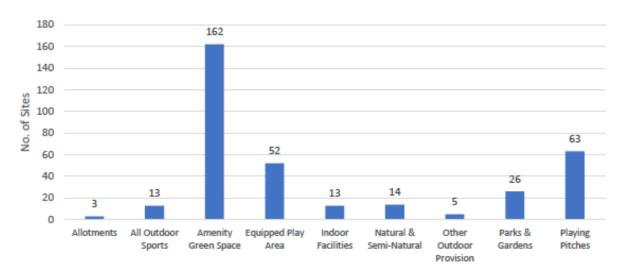


Figure 1: Numbers of Open Space Sites by Typology

Quantity of Open Space

5.18 There is a total of **831.27 hectares of open space** included in the Open Space Audit in the Lisburn & Castlereagh Council area. This area is limited to the areas of open space of 0.5 hectares in size which are publicly accessible and at least 0.5 hectares in size. Open space is distributed throughout the District Electoral Areas (DEA's) as follows:-

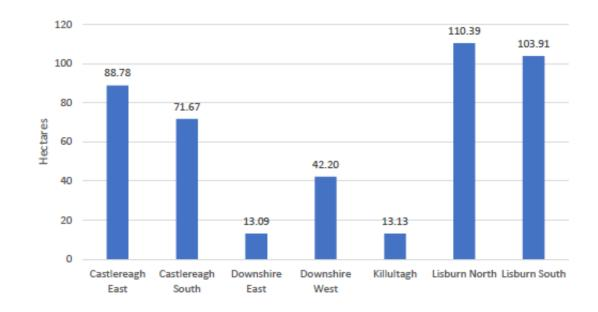


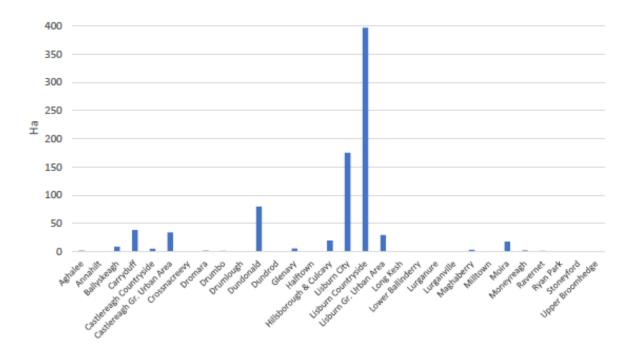
Figure 2: Open Space Distribution (by DEA)

- 5.19 Settlements included in the audit vary considerably in their size, number of sites and quantity of open space. Table 4 and Figure 3 below illustrates the quantity of open space per settlement. The settlement with the largest area of open space is Lisburn, where much of the Council's population live. There is a total of 175.35 hectares of open space in Lisburn City.
- 5.20 Carryduff, Castlereagh Greater Urban Area, Dundonald, Lisburn Greater Urban Area, Hillsborough and Moira also have significant quantities of open space. Hillsborough Forest Park provides an extensive area of open space in the countryside.

Table 4: Open Space Distribution by Settlement

Settlement	Area (ha)	Settlement	Area (ha)
Aghalee	1.88	Lisburn City	175.35
Annahilt	0.81	Lisburn Countryside	396.77
Ballyskeagh	8.90	Lisbum Gr. Urban Area	29.59
Carryduff	38.56	Long Kesh	1.07
Castlereagh Countryside	5.13	Lower Ballinderry	0.47
Castlereagh Gr. Urban Area	33.97	Lurganure	0.34
Crossnacreevy	0.22	Lurganville	0.28
Dromara	1.93	Maghaberry	3.59
Drumbo	1.39	Milltown	1.06
Drumlough	1.06	Moira	17.77
Dundonald	79.88	Moneyreagh	2.38
Dundrod	0.59	Ravernet	1.21
Glenavy	5.52	Ryan Park	0.30
Halftown	0.63	Stoneyford	0.30
Hillsborough & Culcavy	19.56	Upper Broomhedge	0.76

Figure 3: Open Space Distribution by Settlement



5.21 With regard to the area of the different types of open space, 57% of the total open space area is Parks & Gardens (475.99ha – this figure excludes the Lagan Valley Regional Park) with 22% in use as sports areas (179.60ha), 10% Natural & Semi-natural Greenspace (85.14ha) and 10% Amenity Greenspace (84.69ha). Only 3.30ha (1%) of the open space is equipped play areas, though much of this space is located in larger parks and open spaces.

Allotments and community gardens comprise 2.55ha (less than 1%) of the open space.

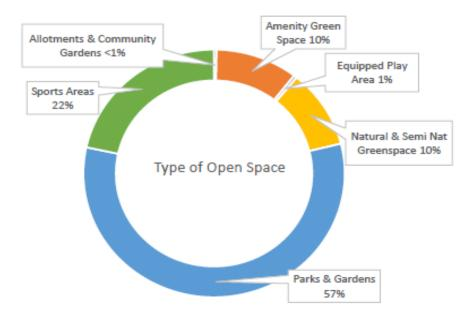


Figure 4: Types of Open Space

Table 5: Types of Open Space

Open Space Type	Sub-type	Number of sites	Area (ha)
Parks & Gardens	& Gardens Regional Park		-
	City Park / Historic Park	3	16.11
	Town Park	11	441.83
	Local Park	12	18.05
Total Parks		26	475.99
Outdoor Sports Facilities	All Outdoor Sports	13	21.24
	Indoor Facilities	13	5.23
	Other Outdoor Provision	5	2.32
	Playing Pitches	63	150.81
Total Outdoor Sports	94	179.60	
Amenity Green Space	Amenity Green Space	162	84.69
Equipped / Designated Play Area Flagship Play Areas		5	0.80
	Neighbourhood Equipped Areas for Play (NEAP)	8	0.49
	Local Equipped Areas for Play (LEAP)	39	2.01
Total Play Areas	Total Play Areas		
Natural & Semi Natural Greenspace	14	85.14	
Allotments & Community Gardens	Allotments & Community Gardens	3	2.55
Total Open Space	351	831.27 ha	

Quality of Open Space

- 5.22 The quality of each open space site was assessed and each site scored (Please refer to the following link: <u>https://www.lisburncastlereagh.gov.uk/uploads/business/TECHNICAL_SUPPL</u> <u>EMENT_7_OPEN_SPACE_SPORT_AND_OUTDOOR_RECREATION.pdf</u> for a full breakdown on how the quality was assessed).
- 5.23 Lisburn City and Lisburn Greater Urban Area contains 9 out of 20 of the worst scoring open space sites. However, Lisburn City also includes 12 out of the 20 top scoring open spaces. Moira, Hillsborough and Dundonald contain high scoring sites.
- 5.24 Calculating an average quality score for each settlement can give an indication of overall quality of open space in a settlement. The average quality score is 65%. Figure X below indicates that Moira, Stoneyford, Moneyreagh, Ballyskeagh and Hillsborough have the highest average quality scores. Drumlough, Halftown, Upper Broomhedge, Lurganville and Ravernet are the settlements with the lowest average quality scores.

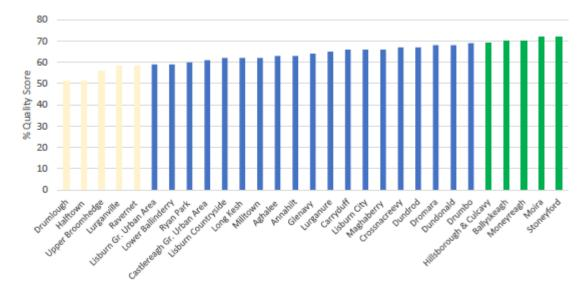


Figure 5: Settlement Average Quality Scores

Accessibility of Open Space

5.25 The open space audit included an accessibility study, looking at the accessibility of the parks throughout the Council area. Please refer to <u>https://www.lisburncastlereagh.gov.uk/uploads/business/TECHNICAL_SUPPL</u> <u>EMENT_7_OPEN_SPACE_SPORT_AND_OUTDOOR_RECREATION.pdf</u> for further details on this.

6.0 KEY FINDINGS & CONCLUSION

- 6.1 A summary of the key findings are as follows:-
 - Explore opportunities along Lisburn's Lagan Corridor for extending access and circulation to the towpath and the wider river and canal environs that have the potential to become an attraction for tourists and residents alike.
 - Explore the potential for improving connectivity and linkages between areas of open space, with particular regard to further developing the Strategic Greenways as identified in the Dfl Strategic Greenway Plan
 - Recognise the importance of good quality open space, sport and outdoor recreation provision on the health & well-being of residents and explore opportunities for further enhancing this provision.

CONCLUSION

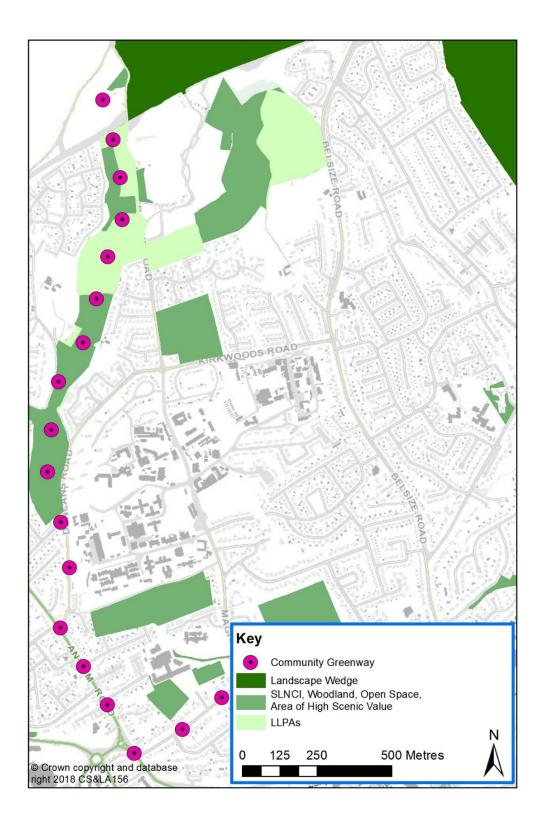
6.2 Following on from the original Position Paper in December 2015, the purpose of this paper has been to update the baseline information regarding the open space, sport and outdoor recreation profile within the Lisburn & Castlereagh City Council area and examine the need for further provision. This baseline will support the preparation of the Plan Strategy and Local Policies Plan, and as the process evolves will be updated/amended as necessary taking account of all relevant new information made available.

Appendix 1 Community Greenways within LCCC

LC 39/01 Friends' School / Belfast Hills

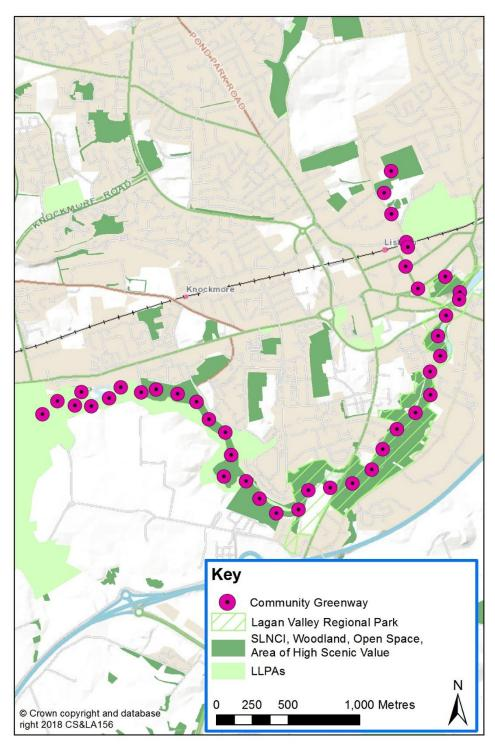
Begin at Friends' School on the Magheralave Road and travel along Clonevin Park, Antrim Road and Duncan's Road to the entrance of Duncan's Park on Beechdene Drive. This part of the greenway follows an established footway through this residential area. At the entrance to Duncan's Park, follow the pathway north through the park and exit on Stockdam Road.

The following section in inaccessible to pedestrians:- Cross the Stockdam Road and continue along the reservoir,following the pathway and continuing parallel to the Magheralave Road and into the Belfast Hills where the greenway ends. *Alternative Pedestrian Linkage*:- Exit on the Stockdam Road, and travel in a southerly direction until it joins the Duncan's Road and then travel north west to join the Magheralave Road. Continue travelling north along the Magheralave Road to the Derriaghy Road and join the Greenway here.



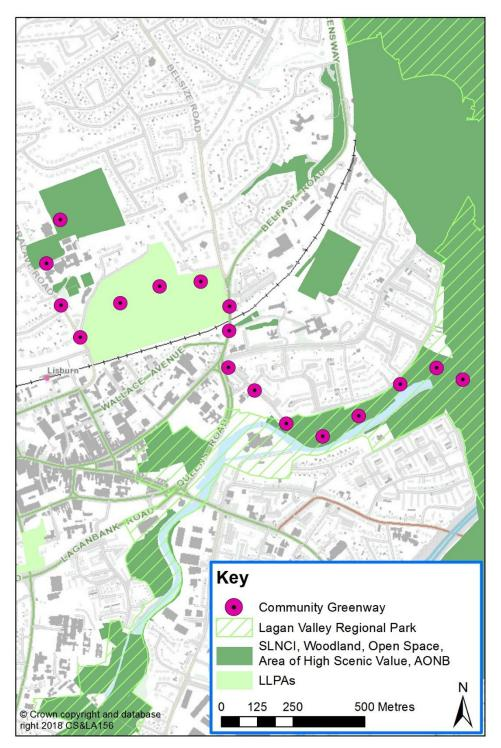
LC 39/02 Friends' School / River Lagan

Begin at the Friends' School playing fields ion the Magheralave Road. Continue to travel south down the Magheralave Road, past Wallace Park. At the end of the Magheralave Road, turn left onto Railway Street, and then at the end of the street, turn left again onto Castle Street and through Castle Gardens, exiting on Queen's Road. Cross the Road and continue parallel to the Lagan in a south westerly direction, crossing the busy junction with Sloan Street to reach the Lagan Riverside path. Continue along the riverside path for approximately 2-3 km to west Lisburn where the greenway ends.



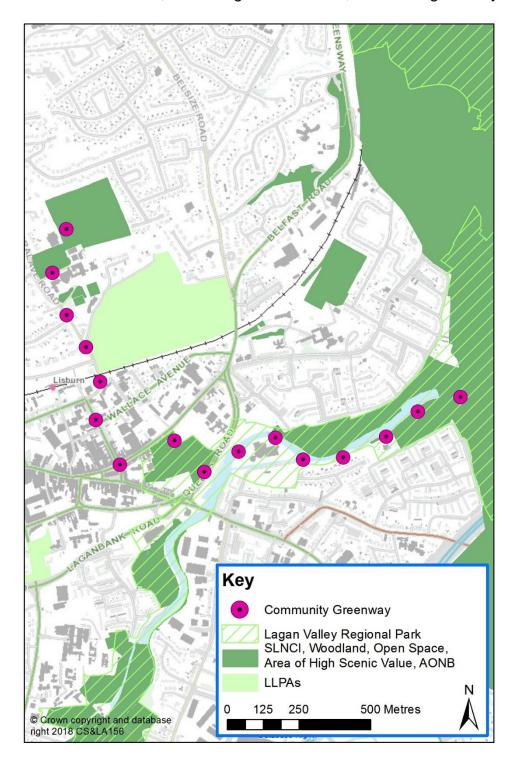
LC 39/03 Friends' School / Wallace Park / Millbrook / Lagan Valley Regional Park (LVRP)

Begin at Friends' School on the Magheralave Road. Travel down the Magheralave Road and turn left into Wallace Park. Travel through the park, exiting the park on the Belfast Road. Turn right and continue south for 300m to join Millbrook Road. At the end of Millbrook Road, travel across the redeveloped Millbrook / Huguenot Riverside Park to the Blue Bridge. Cross the bridge and join the towpath beside Ashmount Gardens, through to the LVRP, where the greenway ends.



LC 39/04 Friends' School / Lagan Valley Regional Park (LVRP)

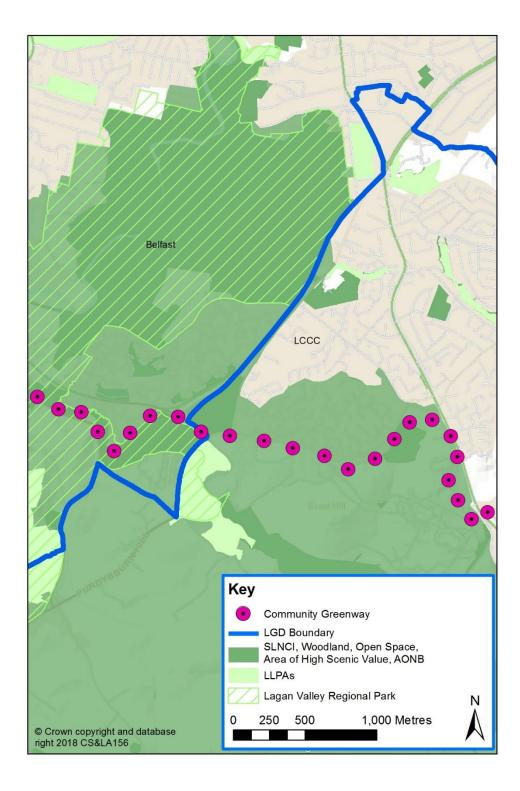
Begin at Friends' School on the Magheralave Road. Travel down the Magheralave Road, past Wallace Park. At the end of the Magheralave Road, turn left onto Railway Street and then at the end of the street turn left again onto Castle Street and through Castle Gardens, exiting on Queen's Road. Cross onto Lagan Valley Island, follow the pathway past the rear of the housing at Mandeville Avenue and through the open space at Ashmount Gardens, continuing into the LVRP, where the greenway ends.



MCH 41/03 Castlereagh Escarpment / Lagan Valley Regional Park (LVRP)

The following section is inaccessible to pedestrians:- Begin on the Saintfield Road, across from Saintfield Lodge Private Nursing Home. Cross the road and travel into the grounds of Knockbracken Healthcare Clinic, following the road past the buildings and along the boundary of the hospital grounds. Continue along the Purdysburn Road and then along Alderwood Hill and back out onto the Purdysburn Road continuing past the grassland and woodland on the left.

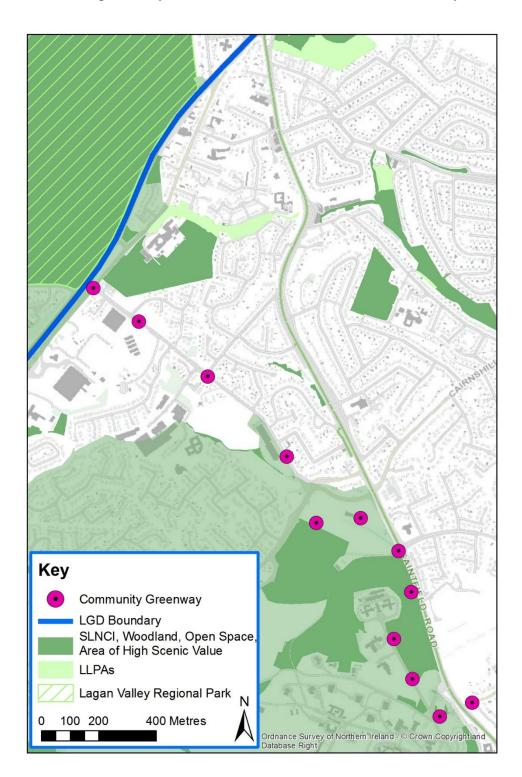
Alternative Pedestrian Linkage:- Begin on the Saintfield Road, across from Saintfield Lodge Private Nursing Home. Travel up the Saintfield Road in a northerly direction, past the hospital grounds, and left onto the Purdysburn Road. At the roundabout veer left and continue along the Purdysburn Road, past Alderwood Hill, Royal Oaks and the grassland and woodland on the left. Rejoin the greenway here. *The greenway continues on to the LVRP in Belfast City Council area*



30

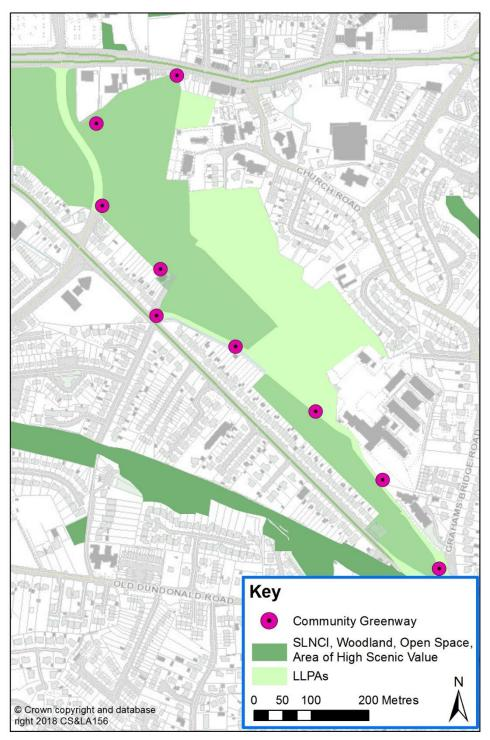
MCH 41/04 Castlereagh Escarpment / Lagan Valley Regional Park (LVRP) at Belvoir

Begin at the edge of the Knockbracken Healthcare Clinic grounds and continue back onto the Saintfield Road, then turn left onto the Purdysburn Road. At the mini roundabout, continue straight onto the Beechill Road and past Beechill House on the left. Continue to the end of the Beechill Road and cross the Newtownbreda Road. *Here, the greenway travels on to the LVRP within Belfast City Council area.*



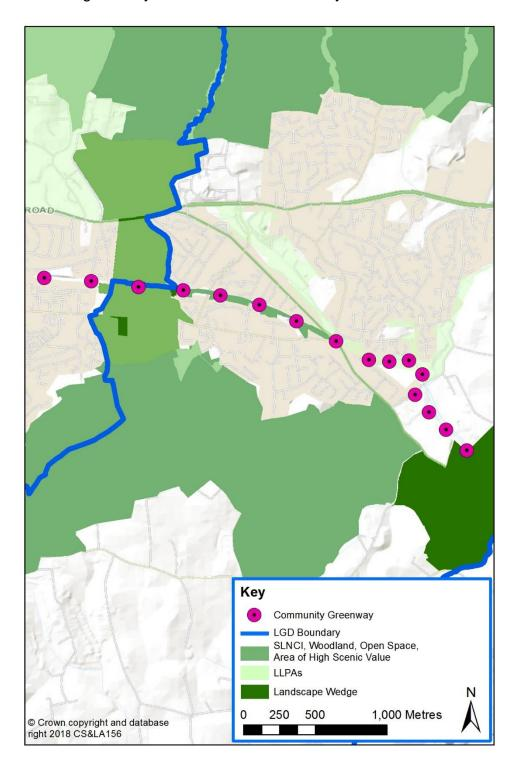
Enler Greenway MCH 41/05 Enler Greenway

Begin at the entrance to Moat Park on the Upper Newtownards Road. Travel through the park in a southerly direction, exiting at the entrance to Dundonald Primary School. Travel along the path to the south of the playing field and follow the route through the open space at the rear of the houses on the Comber Road. Exit onto the Comber Road. The Comber Greenway can be accessed at this point at the junction with the Grahamsbridge Road where the greenway finishes.



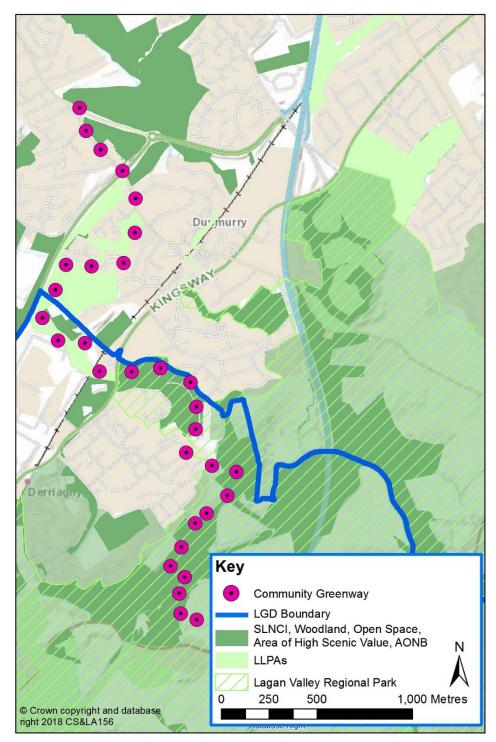
MCH 41/06 Comber Greenway

Following on from the Belfast section of the Comber Greenway (BT147/06), the LCCC section begins at Dundonald Cemetery, travelling east along the route of the old Belfast to Comber railway line past other residential accesses at North Sperrin, Upperlands Walk, East Link Road, Quarry Lane, Comber Road, Old Dundonald Road, Millmount Road to the Billy Neill Centre for Soccer Excellence on Comber Road where the greenway ends at the Plan boundary.



ML 23/02 Lagan Valley Regional Park (LVRP) / Colin Valley Golf Course

Begin at 'Ballyskeagh Riverside Park', then cross the Lagan Canal and the River Lagan via Ramblers Bridge into the Seymour Hill housing development, then turn right and follow Oak Tree Walk through Derriaghy Glen Linear Park and out onto Kingsway. Follow the remainder of this greenway through Belfast City Council area to connect with another greenway (ML 23/01) which continues on into the Belfast Hills.



Appendix 2 LCCC Playing Pitches

Lisburn City – Playing Pitches

Pitch	Address	DEA	Description
Barbour Memorial Playing Fields	Ballynahinch Road	Downshire West	3 x Full Grass Pitches
Glenmore Activity Centre	Glenmore Park	Lisburn North	1 x Full Grass Pitch 1 x Junior Grass Pitch
Grove Activity Centre	Ballinderry Park	Lisburn South	2 x 5 a Side Pitches
Kirkwoods Playing Fields	Kirkwoods Road	Lisburn North	1 x Full Grass GAA Pitch 1 x Training Grass Pitch
Lisburn Leisure Park	Governor's Road	Lisburn South	3 x Full Grass Pitches
Lisburn Leisure Park	Governor's Road	Lisburn South	6 x 5 a Side 3G Pitches 2 x 7 a Side 3G Pitches
Lisburn Rugby Club	Eglantine Road	Downshire East	3 x Grass Rugby Pitches
Stanley Park, Lisburn Leisure Park	Governor's Road	Lisburn South	1 x Full Grass Pitch
Queen Elizabeth II Playing Fields	Limetree Avenue	Lisburn South	3 x Full Grass Pitches
Rathvarna Play Area	Windermere Lodge	Lisburn South	1 x Junior Polymeric Pitch
Bluebell Stadium Rushmore Playing Fields	Rushmore Drive	Lisburn South	1 x Full Grass Pitch
Wallace Park	Belfast Road	Lisburn North	3 x Full Grass Pitches
Laurelhill Sportzone	Laurelhill Road	Lisburn South	1 x Full AstroTurf Pitch
Nettlehill Road	Nettlehill Road	Lisburn North	1 x Full Grass Pitch

Greater Lisburn Urban Area – Playing Pitches

Pitch	Address	DEA	Description
Seycon Park	Hornbeam Road,	Lisburn North	1 x Full Grass Pitch
	Seymour Hill		

Greater Castlereagh Urban Area – Playing Pitches

Address	DEA	Description	
Comber Road	Castlereagh East	7 x Full Grass Winter Pitches	
		2 x Full Grass Summer Pitches	
12 Beechill Park North	Castlereagh South	1 x Full Grass Pitch	
		1 x Junior Grass Pitch	
Dungoyne Park	Castlereagh East	1 x Full Grass Pitch	
	Castlereagh South	5 x Full Grass Pitches	
		1 x Junior Grass Pitch	
Comber Road	Castlereagh East	2 x Full Grass Pitches	
	Address Comber Road 12 Beechill Park North Dungoyne Park	AddressDEAComber RoadCastlereagh East12 Beechill Park NorthCastlereagh SouthDungoyne ParkCastlereagh EastCastlereagh SouthCastlereagh South	

Breda Park	Upper Braniel Road	Castlereagh South	2 x Full Grass Pitches
			1 x Full 3G Pitch
Ballyoran Centre	Rosneath Gardens	Castlereagh East	1 x Junior 3G Pitch

Lisburn & Castlereagh City Council Towns – Playing Pitches

Settlement	Pitch	DEA	Address	Description
Carryduff	Lough Moss	Castlereagh South	Hillsborough	3 x Full Grass Pitches
	Leisure Centre		Road	1 X Junior GAA Grass Pitch
Carryduff	Lough Moss	Castlereagh South	Hillsborough	1 x Full AstroTurf
	Leisure Centre		Road	
Carryduff	Carryduff Park	Castlereagh South	Edgar Road	1 x Junior Grass Pitch
Carryduff	Carryduff GAC,	Castlereagh South	Knockbracken	2 x Full Grass GAA Pitches
			Drive	1 x Training Grass GAA Pitch
Hillsborough	Hillsborough	Downshire West	Ballynahinch	1 x Full AstroTurf Pitch
	Village Centre		Street	1 x Full Grass Pitch
Hillsborough	Downshire YM	Downshire West	Old Coach	1 x Full Grass Pitch
	FC		Road	
Hillsborough	Lisnagarvey	Downshire West	Comber Road	2 x Full AstroTurf Pitches
	Hockey Club,			
Moira	Moira Demesne	Downshire West	Main Street	2 x Full Grass Pitches

Lisburn & Castlereagh City Council Rural Areas – Playing Pitches

Settlement	Pitch	DEA	Description
Aghalee	Aghalee Playing Fields Lurgan Road	Killultagh	1 x Full Grass
Ballyskeagh	New Grosvenor Stadium Ballyskeagh Road	Downshire East	1 x Full Grass Pitch
Drumbo	Drumbo Playing Fields Front Road	Downshire East	1x Full Grass Pitch
Dundrod	Dundrod Playing Field Leathemstown Road	Killultagh	1 x Full Grass Pitch
Glenavy	Crewe Park Lisburn Road	Killultagh	1 x Full Grass Pitch
Glenavy	St Joseph's GAC, Chapel Road	Killultagh	1 x Full Grass GAA Pitch 1 x Training GAA Pitch
Maghaberry	Maghaberry Community Centre Maghaberry Road	Killultagh	1 x Junior AstroTurf Pitch
Milltown	Milltown Play Area Milltown Crescent	Lisburn North	1 x Junior Polymeric Pitch
Moneyreagh	Moneyreagh Community Centre Church Road	Castlereagh East	1 x Junior Grass Pitch
Upper Broomhedge	Anvil Park Derrynahone Road	Downshire West	1 x Full Grass Pitch

Maze	Lower Maze Social & Recreation	Downshire West	1 x Full Grass Pitch
	Club		1 x Junior Grass Pitch
	Bog Road		

Appendix 3

LCCC Children's Playgrounds

Lisburn City - Equipped Playgrounds

Playground	Address	DEA
Avonmore Play Area	Drumbeg Drive, Old Warren	Lisburn South
Ballymacoss Hill Play Park	Ballymacoss	Lisburn South
Barbour Memorial Playing Fields	Saintfield Road	Downshire West
Duncan's Park	Duncan's Road	Lisburn South
Duncan's Glen Linear Park	Stockdam Road	Lisburn South
Glenmore Activity Centre	Glenmore Park	Lisburn North
Grove Activity Centre	Ballinderry Park	Lisburn South
Hilden	Grand Street	Lisburn North
Hillhall Playground	Hillhall Gardens	Downshire East
Hill Street	Old Warren	Lisburn North
Hugenot Play Area	Hugenot Drive	Lisburn North
Lambeg Park	Station Road	Lisburn North
Nettlehill Road Play Area	Nettlehill Road	Killultagh
Queen Elizabeth Playing Fields	Limetree Avenue	Lisburn South
Rathvarna Play Area	Windermere Lodge	Lisburn South
Wallace Park	Belfast Road	Lisburn North

Greater Lisburn Urban Area - Equipped Playgrounds

Playground	Address	DEA
Kilmakee Activity Centre	Rowan Drive, Seymour Hill	Lisburn North
River Road	Seymour Hill, Dunmurry	Lisburn North
Seymour Hill	Riverbank	Lisburn North

Greater Castlereagh Urban Area - Equipped Playgrounds

Playground	Address	DEA
Ballyoran Centre	Rosneath Gardens, Dundonald	Castlereagh East
Breda	Breda Terrace	Castlereagh South

Colby Park	Colby Park, Newton Park	Castlereagh South
Dungoyne	Dungoyne Park, Ballybeen	Castlereagh East
Moat Park	Comber Road	Castlereagh East

Lisburn & Castlereagh City Council Towns - Equipped Playgrounds

Settlement	Address	DEA
Carryduff	Carryduff Park, Edgar Avenue	Castlereagh South
Carryduff	Lough Moss	Castlereagh South
Carryduff	Green Oak Park, Killynure Green	Castlereagh South
Hillsborough	Main Street	Downshire West
Hillsborough	Ogles Terrace, Culcavy	Downshire West
Moira	Moira Demesne, Main Street, Moira	Downshire West

Lisburn & Castlereagh City Council Rural Area - Equipped Playgrounds

Settlement	Address	DEA
Aghalee	Aghalee Playing Fields, Lurgan Road	Killultagh
Annahilt	Glebe Road	Downshire West
Crossnacreevy	Houston Road / Ballygowan Road	Castlereagh East
Dromara	Rathfrisland Road	Downshire East
Drumbo	Front Road	Downshire East
Drumlough	R/o 1-14 Rockview Park	Downshire East
Halftown	Coronation Gardens	Downshire West
Glenavy	Johnston Park	Killultagh
Glenavy	Killultagh Grange	Killultagh
Glenavy	Lyngrove Hill	Killultagh
Lurganure	r/o Campbell's Terrace	Downshire West
Lurganville	r/o Laganview Terrace	Downshire West

Maghaberry	Maghaberry Community Centre	Killultagh
Maghaberry	Maghaberry Village Green	Killultagh
Milltown	Milltown Crescent	Lisburn North
Moneyreagh	Church Road	Castlereagh East
Ravernet	Ravernet Gardens	Downshire East
Ryan Park	r/o 2-36 Ryan Park	Castlereagh East
Stoneyford	Stoneyford Road	Killultagh

Appendix 4

Council-Owned Indoor Sports Facilities

Facility	Address	Description
Dundonald Ice Bowl	Old Dundonald Road,	Facilities include Ice rink, 10 pin
	Dundonald	bowling, soft play
Lough Moss	Hillsborough Road,	Facilities include sports hall,
Recreation Centre	Carryduff	squash courts & gym
Lagan Valley	Warren Park, Lisburn	Facilities include swimming pools,
LeisurePlex		gym, sports halls, outdoor pitches
Grove Recreation	Ballinderry Park,	Facilities include multi-purpose
Centre	Knockmore	sports hall & fitness suite
Kilmakee Recreation	Seymour Hill	Facilities include multi-purpose
Centre		sports hall & fitness suite
Glenmore Recreation	Glenmore Park, Hilden	Facilities include sports hall,
Centre		squash courts & a canoe club

Appendix 5

Main Outdoor Activities within LCCC

Activity	Facility	
Angling	Angling is one of the most popular pastimes on water in the LCCC area and given its location close to Lough Neagh and along the River Lagan, it is strategically placed in a prime position to avail of the tourism opportunities angling can bring. Coarse and game angling can be enjoyed at many locations including Lough Neagh, Stoneyford Reservoir, Hillsborough Forest Lake, Lough Erne, Ballykeel and Brookhall Trout Fishery.	
Athletics	City of Lisburn Athletics Club	
Bowling	There are many bowling clubs within LCCC, offering indoor or outdoor bowling. Clubs include Drumlough Presbyterian BC, Hilden BC, IIBA Lisburn Zone, Lagan Valley Men's BC, Lagan Valley Women's BC, Lisnagarvey BC and Pond Park Indoor BC.	
Canoeing	There are nine recognised Canoe Trails in Northern Ireland, one of which is directly accessible within the LCCC area – the 'Lough Neagh Canoe Trail. This trail has many access points along the entire shoreline of Lough Neagh and can be accessed at Bartins Bay, Gawleys Gate and Rams Island.	
Cricket	There are two Cricket Clubs within LCCC – Derriaghy Cricket Club and Lisburn Cricket Club	
Cycling	There are ten, unsigned cycle routes between 20 and 40 miles in length, within the LCCC area, from the canal towpath sections to the more challenging Dromara Hills. These routes are detailed on www.cycleni.com	
GAA	There are several Gaelic clubs within the LCCC area which include Carryduff GAC, St Joseph's GAC and St Patrick's GAC.	
Golf	There are many golf courses within the LCCC area ranging from the Council owned courses of Aberdelghy and Castlereagh Hills Golf Course to the privately-owned courses at Down Royal and Rockmount to name but a few.	
Hockey	Hockey Clubs that train within LCCC are Annadale, Lisnagarvey And South Antrim.	
Horseriding	There are many equestrian centres in the LCCC area which provide experienced riders and novices with the opportunity of enjoying trekking. Local riding schools include Ballyknock Riding School, Drumaknockan House Stables, Mill Yard Equestrian Centre and Tullynewbank Stables.	
Rugby	Lisburn Rugby Football Club also offers Mini and Youth Rugby	
Running	Jog Lisburn Running Club	
Soccer	There are several football clubs within LCCC, many of which offer youth and mini soccer. Clubs include Ballymacash Rangers, Dromara Village FC, Crewe United	

	FC, Glenavy FC, Hillsborough Boys FC, Lisburn Colls, Lisburn Ladies FC, Lower Maze FC, Moira Albion FC, Lisburn Distillery and Spartak Lisburn.	
Tennis	There are many clubs within LCCC including Downshire Tennis Club, Hilden Tennis Club and Wallace Park Indoor Tennis / Tennis Fundamentals.	
Watersports	There are also many more opportunities for water based activities within LCCC area including Lough Aghery Waterski Club, Meteor Waterski Club and Lisburn City Paddlers based at Glenmore Activity Centre.	

This list is not exhaustive but indicates the main activities available within Lisburn & Castlereagh City Council

Appendix 6

Open Space Typologies

Open Space Type	Sub-type	Description
Parks & Gardens	Regional Park	Lagan Valley Regional Park is Northern Ireland's first an only Regional Park. The Lagan Valley Regional Park wa established in 1967 as one of three unique semi-urba designations in the UK at that time. The Park is locate between Stranmillis, Belfast and Union locks, Lisburn an covers some 4,200 acres of countryside and eleven miles of riverbank. Major leisure facility, with a wide catchment of users, often travelling long distances by car and or publi transport for a 'family day out'.
	City Park / Historic Park 1.6km walking catchment (approx. 20min walk)	Parks such as Moira Demesne which are large areas parkland of significant size, offering a combination facilities and heritage features at the sub-regional level. Th parks draw visitors to the town / city, are accessible by publ transport and contain superior quality of facilities.
	Town Park 1200m walking catchment (approx. 15min walk)	Large to medium sized areas of open space that provide variety of activities and natural features, including spor facilities, children's play for all ages, informal recreation gardens and seating areas.
	Local Park 400m walking catchment (approx. 5min walk)	These parks are small areas of open space, and ma contain children's play, seating, courts or pitches and natu conservation areas. They are often well used parks with walking distance of the immediate residential area.
Outdoor Sports Facilities	All Outdoor Sports Indoor Facilities Other Outdoor Provision	Sports facilities with natural or artificial surfaces and eith publicly or privately owned. Including tennis courts, bowlin greens, sport pitches, golf courses, athletic tracks, scho and other institutional playing fields, and other outdo
	Playing Pitches	sports areas, which are generally bookable.
Amenity Green Space		Landscaped areas providing visual amenity or separatir different buildings or land uses including informal recreated spaces, communal green spaces in and around housin and village greens, most commonly found in housing area
Equipped / Designated Play Area	Flagship Play Areas 1.6km walking catchment (approx. 20min walk)	Flagship play park, combining traditional play concepts wi state of the art equipment for an easily accessible y entertainingly challenging play experience. Containing, ofte themed equipment suitable for 2 to 10 years.
	Neighbourhood Equipped Areas for Play (NEAP) 1,000m walking catchment (approx. 13min walk)	Neighbourhood Equipped Area for Play are areas of op space specifically designated, laid out and equipped main for older children (aged 12+ years), but also with pl opportunities for younger children. May include kickabo areas, Multi Use Games Area, skateboard parks ar outdoor basketball hoops).
	Local Equipped Areas for Play (LEAP) 400m walking catchment (approx. 5min walk)	Local Equipped Area for Play, aimed at children who a beginning to go out to play independently (aged 5 – years), close to where they live. May include opportunity f informal recreation.
Greenways		Designated segregated walking and cycling routes identifi- in the RDS 2035. They are primarily active travel corridor but will play an increasingly important role, allowing peop to move safely between open spaces, to destinations in the city and out to the countryside.
Natural & Semi Natural Greenspace		Areas of undeveloped or previously developed land wi residual natural habitats or which have been planted colonised by vegetation and wildlife, including woodland urban forestry, grasslands (e.g. meadows), wetlands, ope and running water.
Allotments and Community Gardens		Allotments and areas of land for growing fruit an vegetables, either in individual allotments or as a commun activity.
Cemeteries		Includes cemeteries and churchyards.