

Local Development Plan Draft Plan Strategy Self-Assessment of Soundness December 2020

Contents

Page

1.0	Introduction	3
2.0	Tests of Soundness	4
3.0	Procedural Tests	5
4.0	Consistency Tests	20
5.0	Coherence and Effectiveness Tests	31
6.0	Conclusion	38

Append	dices
--------	-------

Appendix 1	Test of Soundness	40
Appendix 2	LDP Timetable	41
Appendix 3	LDP Timetable Approval from DfI	45
Appendix 4	LDP Timetable Consultee Notification	49
Appendix 5	LDP Statutory Consultees	53
Appendix 6	LDP Non-Statutory Consultees	58
Appendix 7	LDP Stakeholder Group	59
Appendix 8	LDP Community / Voluntary Groups Consultees	60
Appendix 9	LDP Section 75 Groups Consultees	62
Appendix 10	POP Public Notice	64
Appendix 11	DPS Local Advertisement	66
Appendix 12	DPS Public Notice in the Belfast Gazette	70
Appendix 13	DPS Documents Available on Council's Website	74
Appendix 14	PAC response to LDP Timetable	76
Appendix 15	LDP Timetable Public Notice	79
Appendix 16	LDP Timetable published on Council Website	84
Appendix 17	Meetings with Consultation Bodies	86
Appendix 18	Pre-POP Publication Consultation Notification	89
Appendix 19	POP Notification of Publication letter (Consultees)	90
Appendix 20	POP Publication on Council's Website	92
Appendix 21	DPS Publication Notification Letter	94
Appendix 22	DPS Publication on Council's Website	96
Appendix 23	Publication of Reps & Counter Reps Period Public Notice in Belfast Gazette	98
Appendix 24	Publication of Reps & Counter Reps Period Local Advertisement	99
Appendix 25	Notification to Consultees that Reps have been published	101
Appendix 26	Notification to those who made a Rep to the DPS that Reps have been published	102
Appendix 27	Joint Consultation Events with Community Plan	103
Appendix 28	LDP linkages with Community Plan	105
Appendix 29	Minutes of Consultation & Engagement Workshops	106
Appendix 30	Focussed & Minor Changes Public Notice	116
Appendix 31	Focused & Minor Changes on Council Website	117
Appendix 32	Focussed & Minor Changes Notification	118

1.0 Introduction

- 1.1 This 'Self-Assessment of Soundness' report has been produced in accordance with the Planning Act (Northern Ireland) 2011 [the Planning Act] and the Planning (Local Development Plan) Regulations (Northern Ireland) 2015 [the LDP Regulations] which requires the Local Development Plan (LDP) to be submitted to the Department for Infrastructure (DfI) to cause an independent examination (IE). This entails the Council submitting the LDP, together with all supporting information, for consideration at IE.
- 1.2 The purpose of the IE is to determine whether the LDP has met the requirements of the legislation in relation to its preparation and whether it is sound. This report is the Council's 'self-assessment' of the draft Plan Strategy (dPS) procedural process, measured against the tests of soundness, as contained in Dfl's Development Plan Practice Note 06 Soundness. The LDP Regulations and relevant guidance documents are referred to in this self-assessment in relation to the soundness of the Timetable, Preferred Options Paper (POP) and the draft Plan Strategy (dPS). Please note that a separate document has been prepared by the Council in relation to the LDP '<u>Compliance with the Statement of Community Involvement (SCI)'</u>.

2.0 Tests of Soundness

- 2.1 Part 2 of the Planning Act sets out the general requirements for the LDP. Section 10 specifies requirements for the IE. As stated above, the purpose of the IE is to determine:
 - Whether it satisfies the requirements relating to the preparation of the draft plan document (dPD); and
 - Whether it is sound.
- 2.2 Soundness of the dPS requires it to be tested in terms of content, conformity and the process by which it was produced. The tests of soundness are based upon three categories which relate to how the dPS has been produced. They are:
 - Procedural Tests
 - Consistency Tests
 - Coherence and Effectiveness Tests.
- 2.3 These three categories provide a framework to assess the soundness of the dPS, while taking account of all relevant procedural, legislative and policy considerations. The full list of soundness tests are provided in Appendix 1.
- 2.4 Whilst the tests of soundness are based upon three categories, there is a degree of overlap in terms of the criteria used for each test. In addition, Development Plan Practice Note 6, 'Soundness' also suggests that these examples may not constitute an inclusive and definitive list. Therefore, it is a matter for the Council to decide the most appropriate evidence to demonstrate how it has met each of the soundness tests.
- 2.5 The following chapters of this report (3.0 to 5.0) set out how the Council has compiled its LDP in accordance with each of the three soundness categories. Reference is provided under Procedural Tests regarding the relevant requirements of the Planning Act and LDP Regulations.

3.0 Procedural Tests (P1-P4)

Soundness	Test	Planning Act	Comments
Test	Met	and LDP	
		Regulations	
P1	Yes	Section 7 and	Requirement:
Has the DPD		Regulations 5,	Section 7 of the Planning Act requires the Council to prepare,
been prepared		6, 7 and 8	and keep under review, a timetable for the preparation and
in accordance			adoption of its local development plan.
with the			Regulation 5 sets out provisions for preparation of the
Council's timetable and			timetable. It requires the Council to consult the planning appeals commission (PAC) and such of the consultation
Statement of			bodies as the council considers appropriate. Regulation 6
Community			sets out the provisions for the content of the timetable. The
Involvement?			timetable must include indicative dates for each stage of the
			Plan process, namely:
			• Publication of the Preferred Options Paper (POP)
			Publication of the Plan Strategy and Local Policies
			Plan Adoption of the Plan Strategy
			 Adoption of the Plan Strategy Indicative dates must also be provided for:
			The Sustainability Appraisal
			Regulation 7 requires agreement of the timetable and
			Regulation 8 sets out the provisions for availability of the
			timetable.
			<u>Timetable</u>
			The Council published its initial Timetable in August 2016 (Appendix 2) following approval from DfI on the 12 th August 2016 (Appendix 3). The PAC were consulted on this initial timetable on the 9 th June 2016 and consultation bodies were consulted on the 19 th August 2016 (Appendix 4).
			<u>Revision 1</u> : The Timetable (Appendix 2) was revised in
			November 2018 following the publication of the POP to take
			account of additional time required for preparation of the
			draft Plan Strategy and published in January 2019, following approval from DfI on the 20 th December 2018 (Appendix 3).
			The PAC and consultation bodies were consulted on the
			revised timetable on the 9 th November 2018 (Appendix 4).
			The revised timetable updated the key milestones
			throughout the LDP process.
			<u>Revision 2</u> : The <u>Timetable</u> (Appendix 2) was further revised in
			December 2020. After consideration of the representations
			to the draft Plan Strategy, the Council published a focussed
			change schedule, proposing a number of changes to the
			document. This was published for an 8 week consultation period and as a result the Timetable was revised to take
			account of this public consultation period and to amend the
			account of this public consultation period and to amend the

Section 4 and Regulation 4 Form and Content The Planning (Statement of Community Involvement Pagulations	remaining stages of the Local Development Plan. This was published in January 2021, following approval from Dfl on the 18 th December 2020 (Appendix 3). The PAC and consultation bodies were consulted on the revised timetable on the 3 rd December 2020 (Appendix 4). Publication of Preferred Options Paper (POP) The Council published its POP in March 2017 thereby complying with this requirement (original Timetable indicates December 2016 thereby complying with this requirement). Publication of Draft Plan Strategy and Sustainability Appraisal Report The Council published its draft Plan Strategy in October 2019 (revised Timetable indicates Quarter 3 2019 to Quarter 2 2020) thereby complying with this requirement. Representations to draft Plan Strategy The statutory period for representations ran from 8 th November 2019 to 10 th January 2020 (revised Timetable indicates Quarter 4 2019 to Quarter 1 2020) thereby complying with this requirement. Counter Representations to draft Plan Strategy The statutory period for counter representations commenced on 21 st February 2020 and owing to the Covid 19 emergency situation was extended until 1 st September 2020, i.e. the third calendar quarter (revised Timetable indicates Quarter 4 2019 to Quarter 1 2020). Whilst owing to these unforeseen circumstances the Council has exceeded the time period indicated, the Chief Planer's correspondence dated 1 May 2020 provides sufficient flexibility under such circumstances, thereby complying with this requirement. SEE SOUNDNESS TEST P4 FOR FURTHER DETAILS Statement of Community Involvement (SCI) Requirement: Section 4 of the Planning Act requires the Council to prepare <i>its SCI, setting out how, in the development of its LDP, it will</i> <i>involve those persons who appear to the council to have an</i> <i>interest in matters relating to development in its district.</i> Regulation 4 of the Planning (Statement of Community Involvement) Regulations (NI) 2015 (the 2015 Regulations)
•	

			The Council published its initial Statement of Community Involvement in April 2016 following approval by resolution of the Council on the 22 nd March 2016 and agreement from DfI on the 26 th April 2016 (date in original timetable was indicated as May 2016). <u>Revision 1</u> : The Council's Statement of Community Involvement was revised prior to publication of the draft Plan Strategy (to take account of public consultation falling over a holiday period) and published in December 2019 following its approval by full resolution of the Council on 26 th November 2019 and agreement from DfI on 13 th December 2019. <u>Revision 2</u> : After consideration of the representations received to the Draft Plan Strategy, the Council published a focussed changes schedule, proposing a number of changes to the document. This was published for an 8 week public consultation period and as a result of this, the SCI was further revised, giving details of how the Council would consult on its focussed changes and how the public could get involved. The revised <u>SCI</u> was published in January 2021, following its approval by full resolution of the Council on 15 th December 2020 and agreement from DfI on the 14 th January 2021. The SCI's compliance with the 2015 Regulations and how it meets with soundness test P1 is fully considered in a separate
P2 Has the Council prepared its Preferred Options Paper and taken into account any representation made?	Yes	Section 3 and Regulations 9, 10 and 11	document 'Meeting the Consultation Requirements of the SCI'.Requirement:Section 3 of the Planning Act requires the council to keep under review matters which are likely to affect the development of its district or the planning of that development. A council may also keep matters in any neighbouring district under review, to the extent that those matters might affect the area of a council, and in doing so they must consult a council for the neighbouring district concerned.Regulation 9 sets out the requirements for preparation of the Preferred Options paper including engagement and representations from the consultation bodies. Regulation 10 details the requirements for availability of the Preferred Options Paper, including:•Making the POP available indicating where (9)a) and 9(b))•Sending the POP to consultation bodies (9(c))•Giving notice by local advertisement (9(d))•Publishing the POP and supporting documents on website (9(e))

			Regulation 11 refers to the publication on the Preferred Options Paper and how representations must be taken account of.Extensive consultation with the consultation bodies was carried out in preparation of the POP. This included not only the statutory consultees as listed in the LDP Regulations which includes neighbouring councils (Appendix 5) but also a wide range of non-statutory consultees (Appendix 6), Stakeholder Group (Appendix 7), Community/Voluntary Group (Appendix 8) and Section 75 Groups (Appendix 9).The POP was published in March 2017, outlining the vision, strategic objectives and a range of options for dealing with 30 key planning issues affecting the Council area. The key issues of the POP were grouped under 6 strategic objectives. The preferred options of the POP were underpinned by 14 Position Papers, published in tandem with the launch of the POP.The POP was subject to an 8 week consultation period, commencing with its launch on the 30 th March 2017 and closing on the 25 th May 2017. A total of 181 formal responses were received, 21 from statutory consultees, 5 from non- statutory consultees, 4 from Section 75 / Community/Voluntary Groups, 96 from Planning Agents and 55 from individuals.
			The <u>POP Public Consultation Report</u> (prepared in accordance with Regulation 11(4) of the 2015 Regulations) was published in September 2017, detailing the processes involved and the findings of the consultation exercise. These findings were fed into the subsequent stages of plan preparation. Comments received, including Members' comments on the document were taken into account before preparing the draft Plan Strategy. SEE SOUNDNESS TEST P4 FOR FURTHER DETAILS
P3 Has the DPD been subject to sustainability appraisal including Strategic Environmental Assessment?	Yes	Sections 5 and 8	Requirement: Section 5 of the Planning Act requires any person who exercises any function in relation to Local Development Plans to do so with the objective of furthering sustainable development. Furthermore, Sections 8(6) requires an appraisal of sustainability to be carried out for the Plan Strategy (SA). The SA must also comply with the requirements of the European Directive 2001/42/EC and on the assessment of effects of certain plans and programmes on the environment (SEA Directive) and the Environmental Assessment of Plans and Programmes Regulations (Northern Ireland) 2004.

Preferred Options Paper
The POP was subject to an SA/SEA which was published for public consultation in March 2017, alongside the other documents supporting the POP.
In December 2016, a Sustainability Appraisal (SA) was carried out on the Preferred Options Paper to consider the social, environmental and economic impacts of the Local Development Plan. This was undertaken jointly by the Council and the Shared Environmental Service (SES) based in Mid and East Antrim Borough Council. A scoping report on the SA was made available to all statutory consultees, the LDP Stakeholder Group and Community / Section 75 Groups in January 2017 for comment, prior to the public consultation launch.
When the POP was launched in March 2017, a local advertisement was placed for two consecutive weeks (30 th March 2017 and 7 th April 2017) in the Belfast Telegraph and the Ulster Star. The advertisement (Appendix 10) gave notification of the publication of the <u>Sustainability Appraisal</u> <u>Interim Report (including SEA)</u> and the <u>Sustainability Scoping</u> <u>Report</u> , where they were available for inspection and how to respond. An advertisement also appeared for one week in the Ards Chronicle, Carryduff Focus Magazine and the April 2017 edition of the Council's resident's magazine, Citywide.
The Sustainability Appraisal Scoping and Interim reports were made available for inspection at the Council's Civic Headquarters, Lagan Valley Island, Lisburn. These documents were also made available to view and download on the Council's website. As well as being downloadable, hardcopies of the documents were available, free of charge, from the Council's Civic Centre for anyone who requested them.
Five representations were received to the Sustainability Appraisal Interim and Scoping Report and the overall consensus was that the SA identified and recognised the potential / likely impacts of each option put forward in the POP.
Draft Plan Strategy The dPS has also been subject to an SA/SEA which was published for public consultation in October 2019 alongside the dPS and all other supporting documents.
In July and August 2019, appraisal of the various options for the draft Plan Strategy was carried out over a series of seven appraisal sessions. This was undertaken jointly by members of the LDP team and members of the Sustainable Development Team from the Shared Environmental Service (SES) based in Mid and East Antrim Borough Council. The purpose of this Sustainability Appraisal was to:

			 Identify, describe and evaluate the likely significant effects of the dPS and its reasonable alternatives; and Provide an early and effective opportunity for statutory consultees, interested parties and the public to offer views on any aspect of the SA process which has been carried out to date. The SA process aims to ensure that the policies and proposals in the LDP are socially, economically and environmentally sustainable.
			The draft Plan Strategy was launched on the 8 th November 2019 for a 9 week formal consultation period following an informal pre-consultation period (from 11 th October 2019 to 7 th November 2019). An advertisement was placed for two consecutive weeks (1 st and 8 th November 2019) in the local press (Appendix 11) and a public notice was placed in the Belfast Gazette on the 8 th November 2019 (Appendix 12). These gave notification of the publication of the draft Sustainability Appraisal (incorporating Strategic Environmental Assessment) and details of where they were available for inspection and how to respond.
			The <u>draft Sustainability Appraisal Report (incorporating</u> <u>Strategic Environmental Assessment</u>), its <u>Non-technical</u> <u>Summary</u> and <u>Scoping Report</u> were made available for inspection at the Council's Civic Headquarters, Lagan Valley Island, Lisburn. These documents were also made available to view and download on the Council's website (Appendix 13). As well as being downloadable, hardcopies of the documents were available, free of charge, from the Council's Civic Centre for anyone who requested them.
			There were two individual representations received in relation to the SA Report submitted by the Department of Agriculture, Environment and Rural Affairs (Northern Ireland Environment Agency) who are the statutory consultee on the SA; and the Department for Communities (Historic Environment Division). A further eight representations included comments on the SA Report.
P4 Did the Council comply with the regulations on the form and content of its DPD and procedure for preparing the DPD?	Yes	Section 8 and Regulations 12-14 (Form and Content) and 15-21 (Procedure up to submission of documents for IE)	Requirement: This test requires the DPD to be in compliance with the 2015 Regulations in terms of its form and content (Regulations 12-14), and the procedure used in its preparation (Regulations 15-21). PLEASE NOTE: For completeness, the following sections also details how the Council met the requirements for its Timetable (Regulations 5-8) and Preferred Options Paper (Regulations 9-11).

TIMETABLE	
Regula	
-	ation of the 23 rd May 2016 and received a written response dated the
the tim	etable 14 th June 2016 (Appendix 14).
	Council consulted Dfl by letter with its timetable on the 14 th
	July 2016 and received a written agreement by letter dated
	the 12 th August 2016 (Appendix 3).
	Statutory consultees were advised by letter of the approved
	timetable in August 2016 (Appendix 4) and asked to provide
	comment, if any.
	An advertisement was placed in the Belfast Telegraph for two
	consecutive weeks (19 th and 26 th August 2016) advising that
	the timetable was available for inspection at the Council's
	Civic Headquarters, Lisburn (Appendix 15).
	Council revised its timetable in 2018, consulting the PAC by
	letter on the 9 th November 2018 (Appendix 4). The PAC
	responded by letter dated the 15 th November 2018 (Appendix
	14).
	The revised timetable was sent to Dfl on the 9 th November
	2018, Dfl agreed the revision by letter dated 20 th December
	2018 (Appendix 3).
	Statutory consultees were advised by letter of the timetable
	revision on the 9 th November 2018 and asked to provide
	comment, if any (Appendix 4).
	An advertisement was placed in the Belfast Telegraph on the
	4 th and 11 th January 2019 (Appendix 15) advising that the
	timetable was available for inspection at the Council's Civic
	Headquarters, Lisburn.
	Council further revised its timetable in 2020, consulting the
	PAC by letter on the 3 rd December 2020 (Appendix 4). The
	PAC responded by letter dated the 4 th December 2020
	(Appendix 14).
	The revised timetable was sent to Dfl on the 16 th December
	2020, Dfl agreed the revision by letter dated 18 th December
	2020 (Appendix 3).
	Statutory consultees were advised by letter of the timetable
	revision on the 3 rd December 2020 and asked to provide
	comment, if any (Appendix 4).
	An advertisement was placed in the Belfast Telegraph on the
	22 nd and 29 th January 2021 (Appendix 15) advising that the

ГТ		
		timetable was available for inspection at the Council's Civic Headquarters, Lisburn.
	Regulation 6	Details of indicative dates for each stage of Plan preparation
	Content of the	are set out in the Council's <u>Timetable</u> which is available to
	timetable	view on the Council's website.
	timetable	view off the council's website.
	Regulation 7	The initial timetable was approved by full resolution of the
	(1) Agreement	Council on the 28th June 2016 and submitted to Dfl on the
	of the	14th July 2016
	timetable	
	timetable	(See Regulation 7(5) below for revisions to the timetable).
	Regulation 7	Dfl responded to the initial timetable within 4 weeks,
	(2)	providing written agreement by letter dated the 12 th August
		2016.
		(See Regulation 7(5) below for revisions to the timetable).
	Regulation 7	The POP was advertised on the 30 th March 2017.
	(4)	
	Regulation	A revised timetable was approved by full resolution of the
	7(5)	Council on 27th November 2018 and submitted to Dfl on the
		29th November 2018.
		Dfl responded to the revised timetable within 4 weeks,
		providing a written agreement of the revised timetable by
		letter dated 20 th December 2018 (Appendix 3).
		A further revision to the timetable was approved by full
		resolution of the Council on 15 th December 2020 and
		submitted to DfI on the 16 th December 2020.
		Dfl responded to the revised timetable within 4 weeks,
		providing a written agreement of the revised timetable by
		letter dated 18 th December 2020 (Appendix 3).
	Regulation 8	Initial Timetable
	Availability of	A copy of the timetable was made available for inspection
	the Timetable	during office hours at the Council's principal office, Civic
		Centre, Lagan Valley Island, Lisburn and this was considered
		the only appropriate place for inspection.
		The timetable was advertised in the local press for 2
		consecutive weeks (19 th August 2016 and 26 th August 2016)
		(See Appendix 15). The advertisement gave notice that the
		timetable was available for inspection and details of the place
		and times where the timetable could be inspected.
		The timetable was published on the Council's website on the
		26th August 2016 (Appendix 16).

PREFERRED OPTIONS PAPEX Regulation 9 PREFERRED OPTIONS PAPEX Regulation 9 PREFERRED OPTIONS PAPEX Regulation 9 Preparation of the processing with warsous stutory and non-statutory consultes, meetings with various statutory and non-statutory consultation bodies PREFERRED OPTIONS PAPEX	· · · ·		
PREFERRED OPTIONS PAPEX			
PREFERRED OPTIONS PAPER Centre, Lagan Valley Island, Lisburn; this was considered the only appropriate place for inspection. PREFERRED OPTIONS PAPER The timetable was advertised in the local press for 2 consecutive weeks (4 th January 2019 and 11 th January 2019) (See Appendix 15). The advertisement gave notice that the timetable was available for inspection and details of the place and times where the timetable could be inspected. The timetable was published on the Council's website on the 4 th January 2019 (Appendix 16). Timetable (Revision 2 – December 2020) A copy of the timetable was made available for inspection during office hours at the Council's principal offices, Civic Centre, Lagan Valley Island, Lisburn; this was considered the only appropriate place for inspection. The timetable was advertised in the local press for 2 consecutive weeks (22 nd January 2021 and 29 th January 2021) (See Appendix 15). The advertisement gave notice that the timetable was available for inspected. The timetable was published on the Council's website on the 22 nd January 2019 (Appendix 16). PREFERRED OPTIONS PAPER The Council engaged extensively with consultation bodies prior to the publication of the POP through individual meetings with various statutory and non-statutory consultees, meetings with various statutory and neighbouring councils by taking part in working groups such as the Development Plan Working Group, Strategie Pl			
PREFERRED OPTIONS PAPER PREFERRED OPTIONS PAPER Regulation 9 projection space PREFERRED OPTIONS PAPER Regulation 9 projection space Preperation of the preferred options paper The Council space of the program of the program of the preferred options paper The time table was advertised in the local press for 2 consecutive weeks (22 nd January 2019) (Appendix 16). Time table (Revision 2 – December 2020) A copy of the timetable was made available for inspection during office hours at the Council's principal offices, Civic Centre, Lagan Valley Island, Lisburn; this was considered the only appropriate place for inspection. The timetable was advertised in the local press for 2 consecutive weeks (22 nd January 2021 and 29 ¹³ January 2021) (See Appendix 15). The advertisement gave notic that the timetable was available for inspection and details of the place and times where the timetable could be inspected. The timetable was published on the Council's website on the 22 nd January 2019 (Appendix 16) PREFERRED OPTIONS PAPER The Council engaged extensively with consultation bodies prior to the publication of the POP through individual meetings with various statutory and non-statutory consultees, meetings with our Stakeholder Group (See Appendix 17) for meeting details). Further engagement took place alongside the Council's Community Plan consultation events and workshops (Appendix 27). Pre-POP consultation emails were sent 24 th January 2017 to Section 75 Groups, Stakeholder Group & statutory			
PREFERRED OPTIONS PAPER PREFERRED OPTIONS PAPER Regulation 9 options paper Preparation of the preferred options paper PREFERRED OPTIONS PAPER			
PREFERRED OPTIONS PAPER Consecutive weeks (4 th January 2019 and 11 th January 2019) (See Appendix 15). The advertisement gave notice that the timetable was available for inspection and details of the place and times where the timetable could be inspected. The timetable was published on the Council's website on the 4 th January 2019 (Appendix 16). Timetable (Revision 2 – December 2020) A copy of the timetable was made available for inspection during office hours at the Council's principal offices, Civic Centre, Lagan Valley Island, Lisburn; this was considered the only appropriate place for inspection. The timetable was advertised in the local press for 2 consecutive weeks (22 nd January 2021 and 29 th January 2021) (See Appendix 15). The advertisement gave notice that the timetable was available for inspection and times where the timetable could be inspected. The timetable was published on the Council's website on the 22 nd January 2019 (Appendix 16) PREFERRED OPTIONS PAPER The Council engaged extensively with consultation bodies prior to the publication of the POP through individual meetings with various statutory and non-statutory councils by taking part in working groups such as the Development Plan Working Group, Strategic Planning Group and the Planning Manager's meetings (see Appendix 17 for meeting details). Further engagement took place alongside the Council's Community Plan consultation events and workshops (Appendix 27). Pre-POP consultation events and workshops (Appendix 27).			only appropriate place for inspection.
PREFERRED OPTIONS PAPER PREFERRED OPTIONS PAPER The Council engaged extensively with consultation bodies prior to the publication of the preferred options paper optis paper options paper optis paper optis paper			consecutive weeks (4 th January 2019 and 11 th January 2019) (See Appendix 15). The advertisement gave notice that the timetable was available for inspection and details of the place
PREFERRED OPTIONS PAPER PREFERRED OPTIONS PAPER PREFERRED OPTIONS PAPER Preparation of the preferred options paper The Council engaged extensively with consultation bodies prior to the publication of the POP through individual meetings with various statutory and non-statutory consultations paper The regression of the preferred options paper Stating of the preferred options paper Frequentix 15). Frequentization of the preferred options paper Further engagement took place alongside the Council's community Plan consultation events and workshops (Appendix 27). Further engagement took place alongside the Council's community Plan consultation events and workshops (Appendix 27). Pre-POP consultation events and workshops (Appendix 27). Pre-POP consultation events and workshops (Appendix 27).			The timetable was published on the Council's website on the
PREFERRED OPTIONS PAPER Regulation 9 Preparation of the preferred options paper The Council engaged extensively with consultation bodies prior to the publication of the PDP through individual meetings with various statutory and non-statutory consultes, meetings with our Statukory and neighbouring councils by taking part in working groups such as the Development Plan Working Group, Strategic Planning Group and the Plan Working Group, Strategic Planning Group and the Planwing Manager's meetings (see Appendix 17 for meeting details). Further engagement took place alongside the Council's Community Plan consultation events and workshops (Appendix 27). Pre-POP consultation events and workshops (Appendix 27).			Timetable (Revision 2 – December 2020)
PREFERRED OPTIONS PAPErCentre, Lagan Valley Island, Lisburn; this was considered the only appropriate place for inspection.PREFERRED OPTIONS PAPErThe timetable was advertised in the local press for 2 consecutive weeks (22 nd January 2021 and 29 th)anuary 2021) (See Appendix 15). The advertisement gave notice that the timetable was available for inspection and details of the place and times where the timetable could be inspected. The timetable was published on the Council's website on the 22 nd January 2019 (Appendix 16)PREFERRED OPTIONS PAPERThe Council engaged extensively with consultation bodies prior to the publication of the POP through individual meetings with various statutory and non-statutory consultees, meetings with our Stakeholder Group (See Appendix 7 for details of Members) and neighbouring councils by taking part in working groups such as the Development Plan Working Group, Strategic Planning Group and the Planning Manager's meetings (see Appendix 17 for meeting details).Further engagement took place alongside the Council's Community Plan consultation events and workshops (Appendix 27).Pre-POP consultation emails were sent 24 th January 2017 to Section 75 Groups, Stakeholder Group & statutory			A copy of the timetable was made available for inspection
PREFERRED OPTIONS PAPERRegulation 9 options paperThe Council engaged extensively with consultation bodies prior to the publication of the preferred options paperPREFERRED OPTIONS PAPERPreparation of the preferred options paperThe Council engaged extensively with consultation bodies prior to the publication of the POP through individual meetings with various statutory and non-statutory consultes, meetings with our Stakeholder Group (See Appendix 7 for details of Members) and neighbouring councils by taking part in working groups such as the Development Plan Working Group, Strategic Planning Group and the Planning Manager's meetings (see Appendix 17 for meeting details).Further engagement took place alongside the Council's Community Plan consultation events and workshops (Appendix 27).Pre-POP consultation emails were sent 24th January 2017 to Section 75 Groups, Stakeholder Group & statutory			during office hours at the Council's principal offices, Civic
PREFERRED OPTIONS PAPER Regulation 9 Preparation of the preferred options paper PREFERRED OPTIONS PAPER The Council engaged extensively with consultation bodies prior to the publication of the POP through individual meetings with various statutory and non-statutory consultees, meetings with our Stakeholder Group (See Appendix 7 for details of Members) and neighbouring councils by taking part in working groups such as the Development Plan Working Group, Strategic Planning Group and the Planning Manager's meetings (see Appendix 17 for meeting details). Further engagement took place alongside the Council's Community Plan consultation events and workshops (Appendix 27). Pre-POP consultation emails were sent 24 th January 2017 to Section 75 Groups, Stakeholder Group & statutory			Centre, Lagan Valley Island, Lisburn; this was considered the
PREFERRED OPTIONS PAPERPREFERRED OPTIONS PAPERPREFERRED OPTIONS PAPERPREFERRED OPTIONS PAPERPreparation of the preferred options paperOptions paperOptions paperPreperation of the preferred options paperPreferred options paperPrependix 7 for details of Members) and neighbouring councils by taking part in working groups such as the Development Plan Working Group, Strategic Planning Group and the Planning Manager's meetings (see Appendix 17 for meeting details).Further engagement took place alongside the Council's Community Plan consultation events and workshops (Appendix 27).Pre-POP consultation emails were sent 24th January 2017 to Section 75 Groups, Stakeholder Group & statutory			only appropriate place for inspection.
PREFERRED OPTIONS PAPERPREFERRED OPTIONS PAPERPREFERRED OPTIONS PAPERPREFERRED OPTIONS PAPERPreparation of the preferred options paperOptions paperOptions paperPreperation of the preferred options paperPreferred options paperPrependix 7 for details of Members) and neighbouring councils by taking part in working groups such as the Development Plan Working Group, Strategic Planning Group and the Planning Manager's meetings (see Appendix 17 for meeting details).Further engagement took place alongside the Council's Community Plan consultation events and workshops (Appendix 27).Pre-POP consultation emails were sent 24th January 2017 to Section 75 Groups, Stakeholder Group & statutory			The timetable was advertised in the local press for 2
See Appendix 15). The advertisement gave notice that the timetable was available for inspection and details of the place and times where the timetable could be inspected. The timetable was published on the Council's website on the 22 nd January 2019 (Appendix 16)PREFERRED OPTIONS PAPERRegulation 9 Preparation of the preferred options paperThe Council engaged extensively with consultation bodies prior to the publication of the POP through individual meetings with various statutory and non-statutory consultees, meetings with our Stakeholder Group (See Appendix 7 for details of Members) and neighbouring councils by taking part in working groups such as the Development Plan Working Group, Strategic Planning Group and the Planning Manager's meetings (see Appendix 17 for meeting details).Further engagement took place alongside the Council's Community Plan consultation events and workshops (Appendix 27).Pre-POP consultation emails were sent 24th January 2017 to Section 75 Groups, Stakeholder Group & statutory			•
PREFERRED OPTIONS PAPERegulation 9 Preparation of the preferred options paperThe Council engaged extensively with consultation bodies prior to the publication of the POP through individual meetings with various statutory and non-statutory consultees, meetings with our Stakeholder Group (See Appendix 7 for details of Members) and neighbouring councils by taking part in working groups such as the Development Plan Working Group, Strategic Planning Group and the Planning Manager's meetings (see Appendix 17 for meeting details).Further engagement took place alongside the Council's Community Plan consultation events and workshops (Appendix 27).Further engagement took place alongside the Council's Community Plan consultation events and workshops (Appendix 27).			
and times where the timetable could be inspected. The timetable was published on the Council's website on the 22 nd January 2019 (Appendix 16) PREFERRED OPTIONS PAPER Regulation 9 Preparation of the preferred options paper The Council engaged extensively with consultation bodies prior to the publication of the POP through individual meetings with various statutory and non-statutory consultees, meetings with our Stakeholder Group (See Appendix 7 for details of Members) and neighbouring councils by taking part in working groups such as the Development Plan Working Group, Strategic Planning Group and the Planning Manager's meetings (see Appendix 17 for meeting details). Further engagement took place alongside the Council's Community Plan consultation events and workshops (Appendix 27). Pre-POP consultation emails were sent 24 th January 2017 to Section 75 Groups, Stakeholder Group & statutory			
PREFERRED OPTIONS PAPER Regulation 9 The timetable was published on the Council's website on the 22 nd January 2019 (Appendix 16) PREFERRED OPTIONS PAPER The Council engaged extensively with consultation bodies prior to the publication of the POP through individual meetings with various statutory and non-statutory consultees, meetings with our Stakeholder Group (See Appendix 7 for details of Members) and neighbouring councils by taking part in working groups such as the Development Plan Working Group, Strategic Planning Group and the Planning Manager's meetings (see Appendix 17 for meeting details). Further engagement took place alongside the Council's Community Plan consultation events and workshops (Appendix 27). Pre-POP consultation emails were sent 24 th January 2017 to Section 75 Groups, Stakeholder Group & statutory			
PREFERRED OPTIONS PAPER Preparation of the preferred options paper The Council engaged extensively with consultation bodies prior to the publication of the POP through individual meetings with various statutory and non-statutory consultees, meetings with our Stakeholder Group (See Appendix 7 for details of Members) and neighbouring councils by taking part in working groups such as the Development Plan Working Group, Strategic Planning Group and the Planning Manager's meetings (see Appendix 17 for meeting details). Further engagement took place alongside the Council's Community Plan consultation events and workshops (Appendix 27). Pre-POP consultation emails were sent 24 th January 2017 to Section 75 Groups, Stakeholder Group & statutory			•
PREFERRED OPTIONS PAPER Regulation 9 Preparation of the preferred options paper The Council engaged extensively with consultation bodies prior to the publication of the POP through individual meetings with various statutory and non-statutory consultees, meetings with our Stakeholder Group (See Appendix 7 for details of Members) and neighbouring councils by taking part in working groups such as the Development Plan Working Group, Strategic Planning Group and the Planning Manager's meetings (see Appendix 17 for meeting details). Further engagement took place alongside the Council's Community Plan consultation events and workshops (Appendix 27). Pre-POP consultation emails were sent 24 th January 2017 to Section 75 Groups, Stakeholder Group & statutory			
Regulation 9 Preparation of the preferred options paperThe Council engaged extensively with consultation bodies prior to the publication of the POP through individual meetings with various statutory and non-statutory consultees, meetings with our Stakeholder Group (See Appendix 7 for details of Members) and neighbouring councils by taking part in working groups such as the Development Plan Working Group, Strategic Planning Group and the Planning Manager's meetings (see Appendix 17 for meeting details).Further engagement took place alongside the Council's Community Plan consultation events and workshops (Appendix 27).Pre-POP consultation emails were sent 24th January 2017 to Section 75 Groups, Stakeholder Group & statutory			
Preparation of the preferred options paperprior to the publication of the POP through individual meetings with various statutory and non-statutory consultees, meetings with our Stakeholder Group (See Appendix 7 for details of Members) and neighbouring councils by taking part in working groups such as the Development Plan Working Group, Strategic Planning Group and the Planning Manager's meetings (see Appendix 17 for meeting details).Further engagement took place alongside the Council's Community Plan consultation events and workshops (Appendix 27).Pre-POP consultation emails were sent 24th January 2017 to Section 75 Groups, Stakeholder Group & statutory	PREFERRED OPTIONS PAPE	ER	
the preferred options papermeetings with various statutory and non-statutory consultees, meetings with our Stakeholder Group (See Appendix 7 for details of Members) and neighbouring councils by taking part in working groups such as the Development Plan Working Group, Strategic Planning Group and the Planning Manager's meetings (see Appendix 17 for meeting details).Further engagement took place alongside the Council's Community Plan consultation events and workshops (Appendix 27).Pre-POP consultation emails were sent 24th January 2017 to Section 75 Groups, Stakeholder Group & statutory		Regulation 9	The Council engaged extensively with consultation bodies
options paperconsultees, meetings with our Stakeholder Group (See Appendix 7 for details of Members) and neighbouring councils by taking part in working groups such as the Development Plan Working Group, Strategic Planning Group and the Planning Manager's meetings (see Appendix 17 for meeting details).Further engagement took place alongside the Council's Community Plan consultation events and workshops (Appendix 27).Pre-POP consultation emails were sent 24th January 2017 to Section 75 Groups, Stakeholder Group & statutory		-	
 Appendix 7 for details of Members) and neighbouring councils by taking part in working groups such as the Development Plan Working Group, Strategic Planning Group and the Planning Manager's meetings (see Appendix 17 for meeting details). Further engagement took place alongside the Council's Community Plan consultation events and workshops (Appendix 27). Pre-POP consultation emails were sent 24th January 2017 to Section 75 Groups, Stakeholder Group & statutory 		the preferred	meetings with various statutory and non-statutory
 councils by taking part in working groups such as the Development Plan Working Group, Strategic Planning Group and the Planning Manager's meetings (see Appendix 17 for meeting details). Further engagement took place alongside the Council's Community Plan consultation events and workshops (Appendix 27). Pre-POP consultation emails were sent 24th January 2017 to Section 75 Groups, Stakeholder Group & statutory 		options paper	consultees, meetings with our Stakeholder Group (See
 Development Plan Working Group, Strategic Planning Group and the Planning Manager's meetings (see Appendix 17 for meeting details). Further engagement took place alongside the Council's Community Plan consultation events and workshops (Appendix 27). Pre-POP consultation emails were sent 24th January 2017 to Section 75 Groups, Stakeholder Group & statutory 			Appendix 7 for details of Members) and neighbouring
Community Plan consultation events and workshops (Appendix 27). Pre-POP consultation emails were sent 24 th January 2017 to Section 75 Groups, Stakeholder Group & statutory			Development Plan Working Group, Strategic Planning Group and the Planning Manager's meetings (see Appendix 17 for
Section 75 Groups, Stakeholder Group & statutory			Community Plan consultation events and workshops
feedback received was fully considered (see Appendix 18).			Section 75 Groups, Stakeholder Group & statutory consultees. A follow up batch was sent 3 rd March 2017 & any
Regulation 10On the 30th March 2017 the following were made availableAvailability of the preferredfor inspection at the Council's Civic Headquarters, LaganValley Island, Lisburn during office hours in accordance with		Availability of	for inspection at the Council's Civic Headquarters, Lagan
options paper Regulation 10		options paper	-

	2017, advising that the POP had been published for
	(c) The Council notified the consultation bodies on the 30 th March 2017 and the Section 75 Group on the 4 th April
	-
	consultation and the address where representations should be sent (See Appendix 19).
	(d) The Council advertised the publication of the POP by way
	of local advertisement for two successive weeks on 30 th
	March 2017 and 7 th April 2017 (Appendix 10). The
	advertisement detailed;
	(d)(i) The title of the LDP Preferred Options Paper (POP);
	(d)(ii) the location and times when the POP could be
	examined;
	(d)(iii) a brief description of the POP's content and purpose,
	and
	(d)(iv) how further information could be obtained via the
	Council's website, that Planning Staff would be
	available during normal working hours to advise on the
	POP; and dates, times and locations of a series of drop-
	in sessions across the Council area, at which interested
	parties could obtain further information from Council Officials.
	Unicials.
	(a) (b) and (b) The DOD and relationstations of the summarity
	(e) (i) and (ii) The POP and relevant supporting documents
	(Appendices, Sustainability Appraisal Scoping Report &
	(Appendices, Sustainability Appraisal Scoping Report & Interim Report) were published on the Council's
	(Appendices, Sustainability Appraisal Scoping Report & Interim Report) were published on the Council's website from 30 th March 2017 (Appendix 20).
	 (Appendices, Sustainability Appraisal Scoping Report & Interim Report) were published on the Council's website from 30th March 2017 (Appendix 20). (e)(iii) the time period of consultation and address to which
	 (Appendices, Sustainability Appraisal Scoping Report & Interim Report) were published on the Council's website from 30th March 2017 (Appendix 20). (e)(iii) the time period of consultation and address to which representations were to be made was also published
Deculation 44	 (Appendices, Sustainability Appraisal Scoping Report & Interim Report) were published on the Council's website from 30th March 2017 (Appendix 20). (e)(iii) the time period of consultation and address to which representations were to be made was also published on this date
Regulation 11	 (Appendices, Sustainability Appraisal Scoping Report & Interim Report) were published on the Council's website from 30th March 2017 (Appendix 20). (e)(iii) the time period of consultation and address to which representations were to be made was also published on this date Representations were invited from anyone who wished to
Public	 (Appendices, Sustainability Appraisal Scoping Report & Interim Report) were published on the Council's website from 30th March 2017 (Appendix 20). (e)(iii) the time period of consultation and address to which representations were to be made was also published on this date Representations were invited from anyone who wished to make one. Information on the Council's website (Appendix
Public Consultation	 (Appendices, Sustainability Appraisal Scoping Report & Interim Report) were published on the Council's website from 30th March 2017 (Appendix 20). (e)(iii) the time period of consultation and address to which representations were to be made was also published on this date Representations were invited from anyone who wished to make one. Information on the Council's website (Appendix 20) & Public Notice (Appendix 10) confirm this, the time
Public	 (Appendices, Sustainability Appraisal Scoping Report & Interim Report) were published on the Council's website from 30th March 2017 (Appendix 20). (e)(iii) the time period of consultation and address to which representations were to be made was also published on this date Representations were invited from anyone who wished to make one. Information on the Council's website (Appendix

	options paper (1 & 2)	and the address to which the representation was to be submitted.
	Regulation 11 (3)	Consultation ran for a period of 8 weeks from 30 th March 2017 to 25 th May 2017
	Regulation 11 (4)	In September 2017 the Council published its <u>POP Public</u> <u>Consultation Report</u> that detailed the findings of the consultation exercise. These findings fed into the subsequent stages of the plan preparation including drafting planning policies. Comments received, along with Members' comments on the document, were taken into account before preparing the draft Plan Strategy.
DRAFT PLAN STRATEGY	1	
	Regulation 12 Form and content of a DPD (1)	 12(1)(a) the title is, 'Lisburn & Castlereagh City Council Local Development Plan Draft Plan Strategy 2032' 12(1)(b) the draft Plan_Strategy (dPS) does not contain a date as it has not yet been adopted. The date will be added upon adoption.
	Regulation 12 (2 & 3)	The LDP is presented in two parts; Part 1 contains the strategic policies and spatial strategy; and Part 2 contains operational planning policies. Each policy contained in these two parts of the LDP is followed by a justification and amplification of the policy.
	Regulation 13 Proposals Map (1-3)	 13(1) There are a number of maps set out within Part 1 of the dPS to illustrate the policies at a strategic level and those designations relevant to the dPS. These are also available via a Map Viewer on the Council's website.
		13(2) Each map is sufficiently scaled and detailed to identify the location of development proposals and the use of land. Each map includes a title and key to identify the information the map is to convey.
		13(3) The maps at dPS are to convey general information on strategic policies and the written statement within the dPS will prevail until more detailed maps are provided at the Local Polices Plan stage.
	Regulation 14 Additional matters to be taken into account (1)	(a) The strategic policies contained in Part 1 of the dPS incorporate measures to accommodate sustainable development (Strategic Policy SP01) whilst improving health and wellbeing (Strategic Policy SP02), supporting sustainable economic growth (Strategic Policy SP04) and the protection of the natural and built heritage (Strategic Policy SP06). Part 1 of the dPS notes that these strategic policies must be read in conjunction with other policies,

		including those contained in Part 2 of the dPS, the operational policies.
		(b)(i) The operational policies within Part 2 of the dPS are written in such a way as to ensure the impact of proposed development of either a COMAH site or in the vicinity of an existing COMAH site will be a material consideration with the aim of minimising associated risks. A continuing function of the development management process is to consult with relevant consultees to ensure the operational policies contained in Part 2 of the dPS are appropriately applied to COMAH sites or those proposed in proximity to such sites.
		(b)(ii) Additional measures will be further considered at the Local Policies Plan and will be an important consideration when allocating land uses and proposals.
DRAFT PLAN STRA	TEGY	
	Regulation 15 Availability of a DPD	
		 (a)(iv) the dPS contains details of the dates of its consultation period; a public notice (Appendix 12) was made on the 8th Nov 2019 and local press advertisement (Appendix 11) were made on the 1st and 8th November advising the dates of the formal consultation period within which representations can be made.
		 (a)(v) The advertisement notice advised the ways in which representations could be submitted, with addresses (electronic and postal) provided.
		(b) The place referred to in (a) above where the dPS could be inspected was (i) the Council's principal offices, the Civic Centre, Lagan Valley Island, Lisburn.
		(c) The Council notified the consultation bodies (Statutory Consultees / Stakeholders / Section 75/Community Groups / Non-Statutory Consultees / POP Respondees) on the 11 th October 2019, giving details of the consultation period, the availability of all documents and how / when to make a representation (See Appendix 21).
		 d(i) notice of the publication of the dPS was published in the Belfast Gazette and the Belfast Telegraph as follows: Pre-Consultation - Belfast Gazette 11th October 2019 (Appendix 12); Local Advertisement (Belfast Telegraph) 4th October & 11th October 2019 (Appendix 11). Followed by formal consultation - Belfast Gazette 8th November 2019 (Appendix 12); Local Advertisement (Belfast Telegraph) 1st November 2019 and 8th November 2019 (Appendix 11). The notice and advertisements included the title of the

	 document; the Lisburn and Castlereagh City Council Local Development Plan 2032 – Draft Plan Strategy. (d)(ii) the notice and advertisements advised that the document could be viewed Monday to Friday, between 9.00am and 5.00pm at the Council's Civic Headquarters, Lagan Valley Island, Lisburn. The notification/advertisements also detailed how the document could be examined online. (e)(i to iii) The dPS was published on the Council's website on 11th October 2019 for the pre-consultation period. The Sustainability Appraisal and other supporting documents were published on the Council's website on the 8th November 2019 for the launch of the formal consultation period. Details were provided of the timeframe to make a representation, the various ways to make a representation and the address where the representation should be sent (Appendix 22).
Regulation 16 Public	As stated previously, notice and local advertisements were placed in the Belfast Gazette, Belfast Telegraph and the
Consultation on a DPD (1 and 2)	Council's website inviting anyone to make a representation should they so wish and providing details on the consultation period and how / where to send the representation.
Regulation 17 Availability of representations on a DPD (1)	 Following the end of the consultation period on the 10th January 2020, the following documents were made available on the 21st February 2020 at (1) (a) the Council's principal offices, Lagan Valley Island, Lisburn
	 (i) hardcopies of the representations (ii) a statement was placed on the hardcopy file, giving details of the consultation period and; (iii) the address where counter representations could be
	sent to (b)(i) the representations were available to view at the Council's principal offices at Lagan Valley Island, Lisburn.
	 (ii) this was considered the only appropriate place for inspection. (c) The <u>dPS representations</u> were published on the Council's website.
	 (d) A public notice was placed in the Belfast Gazette on the 21st February 2020 (Appendix 23), and in the local press, the Belfast Telegraph on the 21st and 28th February (Appendix 24). This notice advised that the representations were available to view online or at the Council's principal offices, Civic Centre, Lagan
	 Valley Island, during office hours. (e) On the 21st February 2020 the Council issued a letter to inform all consultation bodies that representations could be viewed on the Council's website and details

	 of the place and times hardcopies could be inspected (Appendix 25). (f) On the 21st February 2020 the Council issued an email or letter to those who made a representation to the draft Plan Strategy and informed its recipients that representations could be viewed on the Council's website and details of the place and times hardcopies could be inspected. (Appendix 26).
Regulatio (2)	on 17 All 128 representations were received within the consultation period.
Regulation Public consulta on site sp policy reps	tion commenced on the same day that representations were advertised and placed on the Council's website i.e. 21 st
	Covid-19 situation and the closure of the Council's principal office at Lagan Valley Island.
	The Council advised in a notice placed on its website that the period for receipt of counter representations would be extended until such times as those wishing to view representations in hard copy at the Council's principal offices could do so.
	However, restrictions in relation to travel and the opening of public buildings (on an appointment only basis) were subsequently lifted and on Monday 27 th July 2020 a further notice was placed on the Council's website advising that anyone seeking to inspect the submitted representations to the draft Plan Strategy could make an appointment to do so during normal working hours (9am-5pm) at the Civic Headquarters, Lagan Valley Island. All representations to the draft Plan Strategy remained available to view on the Council's website.
	The formal closing date for any submission of a counter representation to the draft Plan Strategy was extended to 5pm on Tuesday, 1 September 2020.
Regulatio Availabil represen on site s policy represen	ity of ntationsof the counter representations received at its Principal offices at Lagan Valley Islandpecific(b) The LCCC draft Plan Strategy Counter Representations were published on the Council's
Regulatio Submissi	

documents for IE (1)	In addition to the Public Consultation Report, and in order to fully consider the issues raised in the representations received during the public consultation period, a number of focussed and minor changes to the dPS were identified. The consultation document on the focussed and minor changes, along with associated addendums (Sustainability Appraisal, Draft Habitats Regulations Assessment Report, Draft Equality (Section 75) Screening Report and Rural Needs Assessment) were published for an 8 week public consultation period beginning on the 14 th January 2021. A public notice was placed in the local press for two consecutive weeks, on the 7 th and 14 th January 2021 (Appendix 30). The advertisement
	advised where and how copies could be obtained or inspected. Hard copies were made available to view at the Council's Civic Headquarters, Lagan Valley Island, Lisburn and on the Council's website (Appendix 31). Key consultees and those who made a representation to the dPS were also notified on the 14 th January 2021 (Appendix 32).
Regulation 20 (2)	 The documents prepared for submission to the Department include: (a) The SA report for the dPS (b) The SCI (c) Compliance with SCI report (d) Copies of notices for POP consultation; dPS consultation; and consultation on representations to dPS (e) The Timetable (f) Public Consultation Report on representations for the POP and Council consideration in taking those into account (g) Public Consultation Report on representations and counter representations to dPS (h) Copies of representations and counter representations (i) Supporting documents including this self-assessment of soundness; dPS Technical Supplements; Equality Impact Screening Report; Rural Needs Impact Assessment; Habitats Regulation Assessment; Supplementary Planning Guidance; Position Papers; Consultation and Engagement Strategy; Consultation on Focussed Changes Addendum including Minor Changes Schedule (Jan 2021); and Housing and Employment Topic Paper (Jan 2021).
Regulation 20 (2)	A copy of the dPS was sent to the Department on 22 nd March 2021.

Department (e) publish the public notice on the Council's website.

 $^{^{\}rm 1}$ By appointment only in light of restrictions imposed by COVID-19 (see SCI December 2020) and reviewed/updated as necessary

4.0 Consistency Tests (C1-C4)

Soundness Test	Test Met?	Comments
Test C1 Did the council take account of	Yes	Both the POP and the dPS have been prepared in accordance with the RDS. Further details are provided below:-
the Regional Development		
Strategy?		Preferred Options Paper
		The Key Issues and Preferred Options within the POP outlined how the dPS will implement the strategic vision and objectives whilst taking account of the regional planning framework provided by the RDS.
		The evidence base for the POP was prepared through a series of Position Papers which established the baseline for the social, economic and environmental issues to be addressed through the Plan, in line with the RDS.
		Draft Plan Strategy
		Chapter 2 of the dPS refers to the RDS Spatial Framework (page 26) as
		the overarching strategic framework. Chapter 4 sets out the Strategic Policies and Plan Objectives which have been informed by the RDS.
		The Council's cross-cutting Strategic Policies (SP01 Sustainable
		Development; SP02 Improving Health and Well-being; SP03 Creating
		and Enhancing Shared Space and Quality Places; SP04 Supporting
		Sustainable Economic Growth; SP05 Good Design and Positive Place-
		Making; SP06 Protecting and Enhancing the Environment; and SP07
		Section 76 Planning Agreements) have been developed taking account of the RDS.
		A: A Quality Place – Enabling Sustainable Communities and Delivery of New Homes
		The dPS supports the existing settlement hierarchy, recognising
		Lisburn and Castlereagh as a growth area consistent with the RDS and
		reflective of its strategic location. It aims to promote more sustainable
		housing development within existing urban areas; ensure an adequate
		and available supply of quality housing including affordable housing;
		and use a broad evaluation framework to assist judgements on
		allocation of housing growth. The needs of people who live in the
		countryside is also recognised as the dPS encourages a strong network
		of settlements to meet local need and foster a sense of community.
		The Council's Strategic Policies for Housing (SP08 Housing in Settlements; SP09 Housing in the Countryside; and SP10 Education,
		Health, Community and Culture) and the Strategic Housing Allocation
		(pages 58-64) have been developed taking account of the RDS.
		<u>RDS References</u> : RG6 (page 55); RG7 (page 55); RG8 (page 55); RDS
		Housing Growth Indicators (page 58); RDS Housing Evaluation
		Framework (page 58-59); SFG13 (page 65); Hierarchy of Settlements
		and Related Infrastructure Wheel (page 66-67)

B: A Thriving Place – Driving Sustainable Economic Growth
Informed by regional policy, the dPS aims to promote employment,
encourage job creation, facilitate growth of existing businesses,
attract inward investment and address deprivation. It provides for a
range and type of business and employment opportunity sites across
the Council area, including sustainable economic development in the
countryside.
The dPS addresses mineral development by aiming to support
sustainable economic growth whilst recognising the limits of our
natural resources and the need to protect and improve the quality of
our natural environment, in line with regional guidance.
The Council's Strategic Policies for the Economy and Minerals
Development (SP11 Economic Development in Settlements; SP12
Economic Development in the Countryside; SP13 Mineral
Development); the two Strategic Mixed Use Sites SMU01 West
Lisburn/Blaris and SMU02 Purdysburn/Knockbracken; and the
Strategic Employment Allocation (pages 77-85) have been developed
taking account of the RDS.
RDS References: RG1 (Page 71); SFG1 (Page 71); RDS Employment
Land Evaluation Framework (Page 71); SFG13 (Page 86); RG11 (Page
88)
C. A Vibrant Blace Crowing our City Town Control Datailing and
C: A Vibrant Place – Growing our City, Town Centres, Retailing and
Other Uses
In line with the RDS, the dPS recognises the important role of Lisburn
City as a major employment and commercial centre, supported by
appropriate development in the town centres of Carryduff,
Hillsborough and Moira. Sprucefield retains its status as a regional
out-of-town shopping centre.
The Council's Strategic Policies for Retailing (SP14 Town Centres,
Retailing and Other Uses; SP15 Evening/Night-time Economy) and the
Strategic Mixed Use Site SMU03 Sprucefield Regional Shopping Centre
have been developed taking account of the RDS.
<u>RDS References:</u> RDS Spatial Framework Guidance (Page 93); SFG1
(Page 93 & 102)
D: An Attractive Place – Promoting Sustainable Tourism, Open
Space, Sport and Outdoor Recreation
The dPS seeks to manage tourism development through identifying
appropriate opportunities and safeguarding tourism assets from
harmful development. This approach that facilitates sustainable
tourism growth is reflective of the approach to tourism in the RDS.
The Council's Strategic Policy for Tourism (SP16 Tourism) has been
developed taking account of the RDS.
RDS References: RG4 (Page 110)
The dPS, in line with the RDS, seeks to protect existing open space and
facilitate provision of new open space. It also recognises the
importance of the provision and protection of a network of green and
blue infrastructure, connecting places and enhancing open spaces and
their associated natural habitats.

The Council's Strategic Policy for Open Space (SP17 Open Space, Sport and Outdoor Recreation) has been developed taking account of the RDS.
RDS References: RG7 (Page 116) RG11 (Page 116); SFG5 (Page 116)
E: A Green Place – Protecting and Enhancing the Historic and Natural
Environment
The dPS aims to facilitate appropriate development that secures our
heritage for future generations and also balance the growth of the area whist protecting and enhancing key assets in order to maintain
landscape character, distinctiveness and attractiveness of the area.
This approach is in line with the RDS guidance of 'conserve, protect,
and where possible, enhance our built heritage and our natural
environment.'
The Council's Strategic Policies for the Historic and Natural
Environment (SP18 Promoting and Enhancing the Historic
Environment and Archaeological Remains and SP19 Protecting and
Enhancing Natural Heritage) have been developed taking account of
the RDS.
RDS References: RG11 (Page 123 & 126); SFG5 (Page 126)
F: A Connected Place – Supporting Sustainable Transport and Other
Infrastructure
The dPS outlines the actions the Council will adopt to promote
sustainable transport and other infrastructure within the Council area.
In line with the RDS, the dPS takes account of the RDS aims in relation
to transport (including improving connectivity; taking action to reduce
our carbon footprint and facilitate adaption to climate change; and
strengthen links between north and south, east and west, Europe and
rest of world); in relation to renewable energy the aim of the RDS to
protect and enhance the environment for its own sake and reduce our
carbon footprint; in relation to telecommunications and utilities to
improve connectivity and deliver a sustainable and secure energy
supply; in relation to Waste Management, to encourage the
prevention of waste in accordance with the waste hierarchy; and in relation to flooding to promote a more sustainable approach to the
provision of water and sewerage services and flood risk management.
The Council's Strategic Policies for Transportation Infrastructure
(SP20), Renewable Energy (SP21), Telecommunications and Other
Utilities (SP 22), Waste Management (SP23) and Flooding (SP24) have
been developed taking account of the RDS.
RDS References: RG2 (Page 134);RG3 (Page 147) RG5 (Page 145 &
147); RG7 (Page 134); RG9 (Page 134 & 145); RG10 (Page 151); RG12
(Page 155); SFG1 (Page 134); SFG4 (Page 134); SFG14 (Page 135)
(Page 155); SFG1 (Page 134); SFG4 (Page 134); SFG14 (Page 135) The <u>Technical Supplements</u> accompanying the draft Plan Strategy
The Technical Supplements accompanying the draft Plan Strategy
The <u>Technical Supplements</u> accompanying the draft Plan Strategy provide further evidence of how the document takes account of the

Technical Supplement 1: Housing Growth Study
This document demonstrates how future housing growth across the
Council area was considered in line with the RDS housing policy
direction which:-
• promotes strengthening community cohesion by developing
integrated services and facilities, fostering a stronger
community spirit and sense of place and encouraging mixed
use development
 supports urban and rural renaissance by developing innovative ways to bring forward underutilised land and buildings, promoting regeneration in areas of social need and ensuring that environmental quality in urban areas of social
need, is improved and maintained.
 promotes managing housing growth to achieve sustainable patterns of residential development by promoting more sustainable development within existing urban areas.
The Council commissioned a Housing Growth Study which examined the robustness of the RDS Housing Growth Indicators. The study looked at updating the 2012 based HGI figures through the use of 2016-based household projections and adjustments set out within the 2012 HGI methodology. A buffer of 10% over-supply was applied to take into consideration the possibility that an element of the identified potential might not come forward during the plan period. This figure closely aligns with the revised HGI figures released by the Department in September 2019. A further review of the 2016-based HGI was carried out by the Council as a Focussed Change (see Consultation document on Focussed Changes Addendum and Minor Changes Schedule, January 2021) <u>RDS References:</u> RG6 (Page 5); RG7 (Page 5); RG8 (Page 5); RDS Housing Growth Indicators (Page 13); RDS Housing Evaluation Framework (Page 16)
Technical Supplement 2: Urban Capacity Study
This document demonstrates how future housing growth across the Council area was considered in line with the RDS policy direction which emphasises a sustainable approach to housing growth, setting a regional target of 60% of new housing to be located within appropriate 'brownfield' sites within urban footprints which consist of the continuous built-up area of settlements greater than 5000 population.
The Council commissioned an Urban Capacity Study to identify the potential future supply for housing and employment growth within the urban footprint of the Council's city and towns. It identifies that approximately 40% of the growth requirement can be accommodated within the urban footprints of settlements –this is less than the RDS requirement of 60% of future housing growth within the urban footprints of settlements growth within the urban footprints of settlements (para 3.17, page 40, RDS 2035) due to a significant number of sites being zoned within BMAP that fell outwith the urban footprint. If this figure included committed units on zonings

Г	
	inside the settlement development limit, over 80% of housing growth can be accommodated within the existing settlements. <u>RDS References: SFG1 (Page 17);</u> RG1 (Page 4); RG6 (Page 17); RG7 (Page 17); RG8 (Page 4 & 17)
	Technical Supplement 3: Employment Land Review This document demonstrates how future supply for employment growth across the Council area was considered in line with the RDS policy direction which states that the quality and viability of sites zoned for economic development uses in Area Plans should be assessed against an 'Employment Land Evaluation Framework which will enable planning authorities to identify robust and defensible portfolios of both strategic and locally important employment sites in their development plans.
	The Technical Supplement identified that there remains 220ha of developable land for economic uses within 30 zoned employment sites both strategic and locally important (para 3.3, page 31, RDS 2035). A network of economic development opportunities which makes provision for an adequate and continuous supply of land for employment purposes (RG1) are identified in the following 5 key areas: 1. Lisburn; 2. Derriaghy; 3. Carryduff; 4. Newtownbreda; 5. Dundonald
	The Maze lands were not considered as part of this study as it offers potential development of regional significance as stated in the RDS (referred to as a 'strategic land reserve of regional importance' para 4.28, page 87, RDS 2035) and is safeguarded from development that could undermine its regional significance. RDS References: RG1 (Page 4 & 24); RDS Employment Land Evaluation Framework (Page 4); SFG1 (Page 5); SFG4 (Page 5); SFG13 (Page 5)
	Technical Supplement 4: Office Capacity Study This document demonstrates how future office supply for office growth across the Council area was considered in line with the RDS policy direction by recognising the strategic location of Lisburn at the meeting point of the Belfast / Dublin economic corridor and enhancing Lisburn City as a major employment and commercial centre.
	The Technical Supplement identified that there is opportunity for office growth at west Lisburn and further opportunity exists to develop Lisburn City as a major employment centre, recognising its strategic location at the meeting point of key transport corridors. <u>RDS References:</u> SFG1 (Page 4) Spatial Framework Guidance para 3.36 (Page 4)
	Technical Supplement 5: Retail Capacity Study To ensure the vitality and viability of the existing urban centres, a Retail Capacity Study was commissioned to inform the Plan and retail hierarchy for the Council area, in line with the RDS policy direction

which recognises the potential to grow the retail offer and generate a
new driver for the night time economy. It also stated that Sprucefield will continue to retain its status as a regional out-of-town shopping centre.
The Retail Capacity Study identified that Lisburn City Centre has a strong retail base and the opportunity exists for small to medium scale investment reflective of its city status and strategic location. It also identified that Sprucefield is functioning as a regional shopping centre and in order to further support growth in accordance with its regional status as per the RDS, it should look to expand its retail, leisure and recreation offer. <u>RDS References:</u> SFG1 (Page 4); Bullet Pt 2 Para 3.41 (Page 4)
Technical Supplement 6: Countryside Assessment This document provides the evidence base behind the historic and natural environment policies, in line with the RDS policy direction which guides that society should 'conserve, protect and where possible, enhance our built heritage and our natural environment.
The Technical Supplement provides a breakdown of the historic and natural environmental assets within the Council area. Independent consultants were appointed to carry out a Landscape Character Assessment to review and update the Northern Ireland Landscape Character 2000 Assessment. Settlement Appraisals were carried out on all existing settlements to consider any future opportunities or development constraints - these were assessed against the RDS Housing Evaluation Framework. <u>RDS References:</u> RG11 (Page 4)
 Technical Supplement 7: Open Space, Sport and Outdoor Recreation This document provides the evidence base behind the open space, sport and outdoor recreation policies, in line with the RDS policy direction which:- promotes the link between environment, health and wellbeing and places emphasis on supporting healthy lifestyles and promotion of healthy lifestyles and the promotion of health in the community. recognises the importance of accessible green infrastructure and the benefits it can offer not only to people but to urban and rural renaissance and to improving the overall environment.
The Technical Supplement includes an Open Space Audit which was carried out as part of an overall Open Space Strategy for the Council area. It assessed and analysed open space provision within the Council area to establish the quality, quantity and accessibility of the Council's open space assets. <u>RDS References:</u> RG7 (Page 4); SFG5 (Page 4)

		Technical Supplement 8: Local Transport Study
		This document provides the evidence base behind the transport
		policies, in line with the RDS's vision for regional transportation which
		is 'to have a modern, sustainable, safe transportation system which
		benefits society, the economy and the environment and which
		actively contributes to social inclusion and everyone's quality of life'.
		The Technical Supplement includes a Local Transport Study, carried
		out by the Department for Infrastructure and presents a range of
		measures for walking, cycling, public transport and roads up to 2030.
		RDS References: RG2 (Page 4); RG9 (Page 5); SFG4 (Page 5); SFG14
		(Page 5); SFG15 (Page 5): Spatial Framework Guidance (Page 5)
		Sustainability Appraisal
		The <u>Sustainability Appraisal</u> acknowledges the RDS has a statutory
		basis and influences the future distribution of development
		throughout Northern Ireland. It extends beyond land use, addressing
		economic, social and environmental issues aimed at achieving
		sustainable development.
		sustainable development.
		A review of the RDS (along with all other plans, policies, programmes
		and strategies that form a backdrop to the LDP) was carried out
		separately to inform the SA and the development of the SA
		Framework. The relevant aspects of the RDS were considered under
		each of the 14 Sustainability Topics including Health and Wellbeing,
		Community, Economy and Employment, Climate Change and
		Landscape and are contained within the <u>Sustainability Scoping Report</u> .
C2 Did the council take account	Yes	The Council's Community Plan was published in May 2017.
C2 Did the council take account of its Community Plan?	Yes	
	Yes	Preferred Options Paper
	Yes	
	Yes	Preferred Options Paper The Council's Preferred Options Paper was prepared taking account of (and parallel with) the Community Plan, to identify long term
	Yes	Preferred Options Paper The Council's Preferred Options Paper was prepared taking account of
	Yes	Preferred Options Paper The Council's Preferred Options Paper was prepared taking account of (and parallel with) the Community Plan, to identify long term
	Yes	Preferred Options Paper The Council's Preferred Options Paper was prepared taking account of (and parallel with) the Community Plan, to identify long term objectives and actions for improving the social, economic and
	Yes	Preferred Options Paper The Council's Preferred Options Paper was prepared taking account of (and parallel with) the Community Plan, to identify long term objectives and actions for improving the social, economic and environmental wellbeing of the Council area and for contributing to sustainable development. The Council's vision for the LDP was jointly
	Yes	Preferred Options Paper The Council's Preferred Options Paper was prepared taking account of (and parallel with) the Community Plan, to identify long term objectives and actions for improving the social, economic and environmental wellbeing of the Council area and for contributing to
	Yes	Preferred Options Paper The Council's Preferred Options Paper was prepared taking account of (and parallel with) the Community Plan, to identify long term objectives and actions for improving the social, economic and environmental wellbeing of the Council area and for contributing to sustainable development. The Council's vision for the LDP was jointly shared with the Council's Community Plan, 'An empowered,
	Yes	Preferred Options Paper The Council's Preferred Options Paper was prepared taking account of (and parallel with) the Community Plan, to identify long term objectives and actions for improving the social, economic and environmental wellbeing of the Council area and for contributing to sustainable development. The Council's vision for the LDP was jointly shared with the Council's Community Plan, 'An empowered,
	Yes	Preferred Options Paper The Council's Preferred Options Paper was prepared taking account of (and parallel with) the Community Plan, to identify long term objectives and actions for improving the social, economic and environmental wellbeing of the Council area and for contributing to sustainable development. The Council's vision for the LDP was jointly shared with the Council's Community Plan, 'An empowered, prosperous, healthy and inclusive community.'
	Yes	Preferred Options Paper The Council's Preferred Options Paper was prepared taking account of (and parallel with) the Community Plan, to identify long term objectives and actions for improving the social, economic and environmental wellbeing of the Council area and for contributing to sustainable development. The Council's vision for the LDP was jointly shared with the Council's Community Plan, 'An empowered, prosperous, healthy and inclusive community.' The Preferred Options were informed by key social, economic and environmental characteristics of the Council area provided through
	Yes	Preferred Options Paper The Council's Preferred Options Paper was prepared taking account of (and parallel with) the Community Plan, to identify long term objectives and actions for improving the social, economic and environmental wellbeing of the Council area and for contributing to sustainable development. The Council's vision for the LDP was jointly shared with the Council's Community Plan, 'An empowered, prosperous, healthy and inclusive community.' The Preferred Options were informed by key social, economic and environmental characteristics of the Council area provided through the evidence base, key priorities identified in the Community Plan and
	Yes	Preferred Options Paper The Council's Preferred Options Paper was prepared taking account of (and parallel with) the Community Plan, to identify long term objectives and actions for improving the social, economic and environmental wellbeing of the Council area and for contributing to sustainable development. The Council's vision for the LDP was jointly shared with the Council's Community Plan, 'An empowered, prosperous, healthy and inclusive community.' The Preferred Options were informed by key social, economic and environmental characteristics of the Council area provided through
	Yes	Preferred Options Paper The Council's Preferred Options Paper was prepared taking account of (and parallel with) the Community Plan, to identify long term objectives and actions for improving the social, economic and environmental wellbeing of the Council area and for contributing to sustainable development. The Council's vision for the LDP was jointly shared with the Council's Community Plan, 'An empowered, prosperous, healthy and inclusive community.' The Preferred Options were informed by key social, economic and environmental characteristics of the Council area provided through the evidence base, key priorities identified in the Community Plan and Regional Policy.
	Yes	 Preferred Options Paper The Council's Preferred Options Paper was prepared taking account of (and parallel with) the Community Plan, to identify long term objectives and actions for improving the social, economic and environmental wellbeing of the Council area and for contributing to sustainable development. The Council's vision for the LDP was jointly shared with the Council's Community Plan, 'An empowered, prosperous, healthy and inclusive community.' The Preferred Options were informed by key social, economic and environmental characteristics of the Council area provided through the evidence base, key priorities identified in the Community Plan and Regional Policy. Several joint workshops with the Community Plan and Local
	Yes	 Preferred Options Paper The Council's Preferred Options Paper was prepared taking account of (and parallel with) the Community Plan, to identify long term objectives and actions for improving the social, economic and environmental wellbeing of the Council area and for contributing to sustainable development. The Council's vision for the LDP was jointly shared with the Council's Community Plan, 'An empowered, prosperous, healthy and inclusive community.' The Preferred Options were informed by key social, economic and environmental characteristics of the Council area provided through the evidence base, key priorities identified in the Community Plan and Regional Policy. Several joint workshops with the Community Plan and Local Development Plan teams were carried out from the Summer of 2015
	Yes	 Preferred Options Paper The Council's Preferred Options Paper was prepared taking account of (and parallel with) the Community Plan, to identify long term objectives and actions for improving the social, economic and environmental wellbeing of the Council area and for contributing to sustainable development. The Council's vision for the LDP was jointly shared with the Council's Community Plan, 'An empowered, prosperous, healthy and inclusive community.' The Preferred Options were informed by key social, economic and environmental characteristics of the Council area provided through the evidence base, key priorities identified in the Community Plan and Regional Policy. Several joint workshops with the Community Plan and Local Development Plan teams were carried out from the Summer of 2015 to the Spring of 2017. Details of the joint workshops can be found at
	Yes	 Preferred Options Paper The Council's Preferred Options Paper was prepared taking account of (and parallel with) the Community Plan, to identify long term objectives and actions for improving the social, economic and environmental wellbeing of the Council area and for contributing to sustainable development. The Council's vision for the LDP was jointly shared with the Council's Community Plan, 'An empowered, prosperous, healthy and inclusive community.' The Preferred Options were informed by key social, economic and environmental characteristics of the Council area provided through the evidence base, key priorities identified in the Community Plan and Regional Policy. Several joint workshops with the Community Plan and Local Development Plan teams were carried out from the Summer of 2015
	Yes	 Preferred Options Paper The Council's Preferred Options Paper was prepared taking account of (and parallel with) the Community Plan, to identify long term objectives and actions for improving the social, economic and environmental wellbeing of the Council area and for contributing to sustainable development. The Council's vision for the LDP was jointly shared with the Council's Community Plan, 'An empowered, prosperous, healthy and inclusive community.' The Preferred Options were informed by key social, economic and environmental characteristics of the Council area provided through the evidence base, key priorities identified in the Community Plan and Regional Policy. Several joint workshops with the Community Plan and Local Development Plan teams were carried out from the Summer of 2015 to the Spring of 2017. Details of the joint workshops can be found at
	Yes	 Preferred Options Paper The Council's Preferred Options Paper was prepared taking account of (and parallel with) the Community Plan, to identify long term objectives and actions for improving the social, economic and environmental wellbeing of the Council area and for contributing to sustainable development. The Council's vision for the LDP was jointly shared with the Council's Community Plan, 'An empowered, prosperous, healthy and inclusive community.' The Preferred Options were informed by key social, economic and environmental characteristics of the Council area provided through the evidence base, key priorities identified in the Community Plan and Regional Policy. Several joint workshops with the Community Plan and Local Development Plan teams were carried out from the Summer of 2015 to the Spring of 2017. Details of the joint workshops can be found at

	Droft Plan Stratogy
	Draft Plan Strategy The dPS is the spatial representation of the Council's Community Plan 2017 -2032. The Plan Strategy is informed and guided in its physical development ambitions by the Community Plan vision of 'An empowered, prosperous, healthy, safe and inclusive community.'
	This vision places individual and community engagement with decisions that affect their lives as central to well-being. This is reflected in the engagement and consultation that has been integral to the development of the dPS.
	In addition to the sharing of this vision, the dPS also aims to reflect the three core principles of sustainable development, equality and participation that underpin the Community Plan.
	Aligning the LDP with the Community Plan provides the opportunity for the Council to move away from a narrow land use planning approach to a place-shaping focus. Six Plan Objectives set out the aims of the LDP and what it seeks to achieve over the 15 year period from 2017 to 2032. Appendix 28 identifies how the Plan Objectives relate to and achieve the spatial aspects of the Community Plan. In addition to delivering the spatial aspects of the Community Plan, the Plan Objectives link directly and are implemented through the strategic policies and spatial strategy (Chapter 4 of the dPS) and the operational policies contained in Part 2 of the dPS.
	There were also joint events held with the Community Plan Team to inform Community and Voluntary Groups of the LDP and Community Plan process and linkages between them. Details of the joint events are provided in Appendix 27.
	Sustainability Appraisal A review of the Council's Community Plan (along with all other plans, policies, programmes and strategies that form a backdrop to the LDP) was carried out separately to inform the SA and the development of the SA Framework. The relevant aspects of the Community Plan were considered under each of the 14 Sustainability Topics including Health and Wellbeing, Community, Economy and Employment, Climate Change and Landscape and are contained within the <u>Sustainability</u> <u>Scoping Report</u> which can be found on the Council's website.
C3 Did the Council take account of policy and guidance issued by the Department?	Yes The policies within the draft Plan Strategy have been prepared in accordance with the SPPS and all other relevant key policy and guidance prepared by the Department and other Northern Ireland Government Departments. This includes taking account of the following key policy and guidance documents:- • Sustainable Development Strategy 2010 • Regional Development Strategy 2035 (RDS) • Ensuring a Sustainable Transport Future: A New Approach to Regional Transportation

Sustainable Water – A Long Term Water Strategy for Northern Ireland 2015-2040
 Strategic Planning Policy Statement for Northern Ireland (SPPS)
 Existing Planning Policy Statements (PPSs)
Existing Development Plans
Guidance
- Dfl Regional Guidance
- Local Guidance for Council's 3 Conservation Areas
- Supplementary Planning Guidance
The Spatial Strategy of the dPS, having regard to the LDP vision and objectives, gives effect to the purpose and principles of planning as set out in the RDS and the SPPS.
The relevant sections of the RDS and SPPS are referred to throughout the document, with the policy context being set at the beginning of each Strategic Policy section.
Part 2 of the dPS sets out the Council's Operations Policies and takes account of the RDS, SPPS and other relevant regional and local policy guidance.
In addition to the above mentioned policy and guidance documents, the Council were cognisant of the Dfl Development Plan Practice Notes during the preparation of the SCI, Timetable, Preferred Options Paper and the draft Plan Strategy.
Technical Supplements The Technical Supplements bring together the evidence base that informed the preparation of the dPS. Each Technical Supplement provides details in the introductory chapters of the relevant regional policies in the RDS and SPPS and the relevant PPS and guidance if applicable to the subject.
Sustainability Approical (SA)
Sustainability Appraisal (SA) A review of all relevant plans, policies and programmes was carried out to inform the SA and the development of the SA Framework. The aim of the review is:-
 To identify all external social, economic and environmental objectives which have a bearing on the SA of the LDP
 To reflect sustainability themes contained in regional policies and strategies
- To identify any other sustainability issues that might influence
the preparation of the plan
 To highlight whether other policies, plans or programmes might give rise to cumulative effects when combined with the LDP.
Appendix 4 of the SA Scoping Report (details each document that has been considered in scoping the SA and will be updated at each stage
- Seen considered in scoping the SA and win be updated at each stage

		of plan preparation. For each document, it provides a summary of the
		key objectives, requirements or advice is given with emphasis on what is most relevant to the LDP. A brief comment is also included on the implications of these for the LDP and/or how they will be addressed in plan preparation.
C4 Has the plan had regard to other relevant plans, policies and strategies relating to the council's district or to any adjoining council's district?	Yes	 The preparation of the dPS has given due regard to all relevant plans and strategies relating to the LCCC area and the neighbouring Council areas. This includes consideration of the following Plans:- Draft Belfast Metropolitan Area Plan Belfast Urban Area Plan (BUAP) 2001 Lisburn Area Plan (LAP) 2001 Carryduff Local Plan 1988-1993 Ballymacoss Local Plan Lisburn Town Centre Plan Lagan Valley Regional Park Local Plan 2005
		 Council Masterplans and Strategies Lisburn & Castlereagh City Council 'Connect, Invest, Transform' – 10 Year Investment Plan Proposition, 2019 Lisburn City Centre Masterplan Review, 2019 (Draft) Lisburn & Castlereagh City Council Car Park Strategy, 2019 (Draft) West Lisburn Development Framework Review, 2018 (Draft) Castlereagh Urban Integrated Development Framework, 2014 Lisburn & Castlereagh City Council Open Space Strategy, 2019 (Draft) Lisburn & Castlereagh City Council Tourism Strategy, 2018 Laganbank Quarter Comprehensive Development Scheme 2015 (Draft) Lisburn's Lagan Corridor, 2003
		 Linkages to all relevant documents are considered in detail in the introductory sections of each Strategic Policy chapter of the dPS. Sustainability Appraisal (SA) A review of all relevant plans, policies and programmes was carried out to inform the SA and the development of the SA Framework. The aim of the review is:- To identify all external social, economic and environmental objectives which have a bearing on the SA of the LDP To reflect sustainability themes contained in regional policies and strategies To identify any other sustainability issues that might influence the preparation of the plan To highlight whether other policies, plans or programmes might give rise to cumulative effects when combined with the LDP.
		Appendix 4 of the SA Scoping Report details each document that has been considered in scoping the SA and will be updated at each stage

of plan propagation. For each desument it are sides a surgery of the
of plan preparation. For each document, it provides a summary of the key objectives, requirements or advice is given with emphasis on what is most relevant to the LDP. A brief comment is also included on the implications of these for the LDP and/or how they will be addressed in plan preparation.
Consultation and Engagement Strategy
The Council at every opportunity has engaged with a wide range of stakeholders and statutory consultees and has actively encouraged and facilitated engagement in line with the Statement of Community Involvement.
The Council has attended a range of forums on specific issues including the Lough Neagh Forum, the Minerals Working Group, and the Metropolitan Area Spatial Working Group. In relation to neighbouring council areas, the Council shares boundaries with five neighbouring councils:-
Antrim and Newtownabbey Borough Council
Ards and North Down Borough Council
 Armagh City, Banbridge and Craigavon Borough Council Belfast City Council
 Newry, Mourne and Down District Council.
To ensure meaningful consultation with our neighbouring councils, the Council has consulted with neighbouring councils through its 'Consultation and Engagement Strategy with Neighbouring Councils'. Two workshops were held in June 2019 and provided an opportunity to discuss:
Cross-boundary issues
Matters of collective interest
 Possible resolution and mitigation in areas of disagreement.
The <u>Consultation and Engagement Strategy</u> is available to view on the Council's website.
Minutes of the two Workshops 21 st and 28 th of June 2019 can be found at Appendix 29 of this document.
In addition, the LDP Principal Planner attends the Development Plan Working Group which meets regularly to address planning issues of common interest across all 11 Local Authorities.
Representations to the dPS from Neighbouring Councils Representations were received from all five neighbouring councils (see DPS007, DPS-013, DPS-022, DPS-041 and DP- 084. All comments have been fully considered and can be found in the <u>draft Plan Strategy</u> <u>Public Consultation Report</u> .

5.0 Coherence and Effectiveness Tests (CE1-CE4)

Soundness Test	Test Met?	Comments
CE1 The DPD sets out a coherent strategy from which its policies and allocations logically flow and where cross boundary issues are relevant it is not in conflict with the DPDs of neighbouring Councils.	Yes	Preferred Options PaperThe Preferred Options were informed by key social, economic and environmental characteristics of the Council area provided through the evidence base, key priorities identified in the Community Plan and Regional policy, including the RDS and SPPS.The six Strategic Objectives set out in the POP, were identified through a series of 14 thematic Position Papers which were published
		on the Council's website and provided a foundation on which work could commence on the POP.
		Cross Boundary Issues The POP acknowledged that 'There are a host of inter-relationships between Council areas. People travel across boundaries for work, education and leisure and there can be considerable benefits from recognising the important linkages between Council areas and working in collaboration with neighbouring councils.'
		During the preparation of the POP, the LDP team worked closely with neighbouring Councils through the Development Plan Working Group which meets quarterly, the Planning Manager's Meetings and the Strategic Planning Group. This enabled the POP to be cognisant of neighbouring authorities and the issues they face.
		Details of these meetings can be found in Appendix 17.
		Draft Plan Strategy The vision for the Council's LDP derives from a spatial analysis of the Council area supported by clear evidence with the objective of meeting the outcomes of the Community Plan. Six Plan Objectives have been developed to deliver the vision for the Local Development Plan and these Objectives set out the aims of the LDP and what it seeks to achieve over the 15 year period from 2017 to 2032. These include an appropriate balance between improving quality of life, economic prosperity for all, the protection of the Council's environmental assets, and to ensure that development is sustainable in the interests of future generations.
		Consistent with the Vision and Plan Objectives, the dPS is supported through a range of Strategic Policies that provide the basis for the suite of Operational Policies for housing, economic development, our city and town centres, tourism, infrastructure and the natural and historic environment.
		The Spatial Strategy, having regard to the LDP vision and objectives, gives effect to the purpose and principles of planning as set out in the Regional Development Strategy (RDS) and the Strategic Planning

 - 1
Policy Statement for Northern Ireland (SPPS). It provides the basis for the LDP strategic policies which address the Council's priorities for the development and use of land across the Council area, underpinned by furthering the principles of sustainable development and improving well-being.
The Settlement Hierarchy provides the basis for the framework upon which the LDP is devised. It is consistent with the RDS Spatial Framework recognising the relationship between people and places with an appreciation of where people live, work and access services. The settlement hierarchy will ensure that growth of settlements, the provision of housing, employment land, other key land uses and related infrastructure, are in the right place to benefit the community as a whole.
Technical Supplements
The Plan Strategy is underpinned by a robust evidence base which will
be reviewed periodically to inform the future Local Policies Plan. The
policies and proposals contained within the Plan Strategy are informed by and assessed against relevant available evidence.
A series of 8 <u>Technical Supplements</u> were published alongside the
dPS. These provided the evidence base that was used to inform the
preparation of the dPS and set out the rationale and justification for the strategic policies, allocations and proposals within the dPS.
Professional consultants were appointed to provide independent
expert advice in relation to specific subject areas. Each of the studies considered the regional strategic direction set out in the SPPS, the RDS as well as any relevant strategies.
Cross Boundary Issues
Whilst there is no legislative duty to co-operate with neighbouring Councils, we acknowledge that we share a common Housing Market
Area (HMA) with those Councils forming the BMA, and employment
allocation and policies are cognisant of the context provided by the
wider Functional Economic Area (FEA). There are also cross boundary
issues in respect of infrastructure and landscape designations. With regards to cross boundary issues as outlined in C4, the Council
has taken part in various Working Groups and forums to discuss such
issues with neighbouring Councils, to demonstrate that the LDP has
been developed having cognisance of neighbouring authorities.
Importantly, the evidence which has been gathered by the Council in
drawing up its draft Plan Strategy, indicates that the regional policy
approach is a sound one, particularly in respect of the Council's growth strategy (including for example, taking account of the HGI and
the regional policy direction for employment) and does not give rise
to significant cross-boundary issues as a consequence.
The Council meets regularly with the Metropolitan Area Spatial
the regional policy direction for employment) and does not give rise to significant cross-boundary issues as a consequence.

		and North Down Borough Council. In addition to these meetings, the
		Council met separately with our remaining neighbours, Armagh, Banbridge and Craigavon Borough Council and Newry Mourne and Down District Council in October 2017 and June 2018. The LDP team also participated in a number of other Working Groups to demonstrate that the dPS was developed having cognisance of neighbouring authorities and issues of common interest. In addition to the quarterly Development Plan Working Group (attended by all eleven Development Plan Principal LDP Officers), the Working Groups involving neighbouring Councils are: Lough Neagh Forum Minerals Working
		The Council developed a <u>'Consultation and Engagement Strategy'</u> in the Spring of 2019 and this was accompanied by two workshops with our neighbouring Councils:-
		Belfast City Council
		 Antrim and Newtownabbey Borough Council Ards and North Down Borough Council
		 Armagh City, Banbridge and Craigavon Borough Council
		 Newry Mourne & Down District Council.
		The Consultation Strategy provided the opportunity to fulfil the following aims:-
		 identify cross boundary issues in the areas of economic
		 development, housing, transport and general infrastructure; advise neighbouring Councils of matters of collective interest including the evidence base which informs the Plan Strategy; seek agreement and co-operation, where possible, on the cross boundary issues identified; ensure that regional policy development, local transport plans
		and joint working is appropriately linked to the decision making role.
		Following the workshops on the 21 st and 28 th June 2019, comments were sought from attendees and any issues of concern were further discussed in advance of publication of the Plan Strategy. Minutes from the workshops are attached at Appendix 28. It must be noted that each neighbouring Council is at a different stage in the preparation of their LDP and the Council acknowledges that it would be unreasonable to expect all Plans to align.
CE2 The strategy, policies and	Yes	The dPS is supported by an extensive evidence base which is aligned
allocations are realistic and		with regional policy.
appropriate having considered		
the relevant alternatives and		Preferred Options Paper
are founded on a robust		As part of the preparation of the <u>Preferred Options Paper (POP)</u> , a
evidence base.		series of 14 thematic Position Papers were published on the Council's website and provided a foundation on which work could commence on the POP. Each Position Paper considered the existing baseline position and considered how future policies may be formulated within

the context of the Regional Development Strategy and regional planning policy. In addition to the Position Papers, the LDP team set up and regularly met with our Stakeholder Group (see Appendix 7 for details of members) and consulted with key consultees prior to the publication of the POP (see Appendix 18). Appendix 17 provides details of meetings with consultees pre POP publication. The POP, published in March 2017 with an 8 week public consultation period, outlined the vision, strategic objectives and a range of options for dealing with the key planning issues affecting the Council area.
A total of 181 formal responses were received to the POP and a Public Consultation Report was published in September 2017. This summarised the key findings arising from the representations received and indicated what key areas or issues needed to be considered and addressed in the preparation of the dPS.
Draft Plan Strategy The dPS was published on the 11 th October 2019 with a 4 week pre- consultation period, followed by a 9 week formal consultation period.
The dPS was developed taking account of the views of residents, council members and key consultees. A series of meetings were held with our statutory consultees in January / February 2019 and again in March / April 2019 to ensure our dPS to ensure our strategy, policies and allocations were realistic and did not conflict with regional guidance or policies.
A series of 8 Technical Supplements were published alongside the dPS. These provided the evidence base that was used to inform the preparation of the dPS and set out the rationale and justification for the strategic policies, allocations and proposals within the dPS. Professional consultants were appointed to provide independent expert advice in relation to each of the subject areas. Each of the studies considered the regional strategic direction set out in the SPPS, the RDS as well as any relevant strategies.
Throughout the preparation of the dPS, the Council also continued to meet with the Stakeholder Group, neighbouring Councils and key consultees to ensure that any emerging strategies, policies or allocations were realistic and founded on a robust evidence base. Details of these meetings can be found at Appendix 17.
The <u>dPS and supporting documents</u> can be found on the Council's website.
Sustainability Appraisal A <u>Sustainability Appraisal</u> has been carried out alongside preparation of the Local Development Plan, from Preferred Options Paper stage this will continue through to adoption of the Local Policies Plan. This assessment helps the Council to identify the relative environmental, social and economic performance of possible strategic, policy and site

options and to evaluate which of these alternatives may be more sustainable.
The <u>Scoping Report</u> is the first formal output of the Sustainability Appraisal process and presents information about the topics being assessed under the Sustainability Appraisal which incorporates Strategic Environmental Assessment.
The first phase of the LDP process, the POP, underwent Sustainability Appraisal and a SA Interim Report which were published for consultation in March 2017 alongside the Preferred Options Paper. Several of the strategic options and alternatives for policy were appraised in the SA Interim Report published alongside the POP, which helped shape the Plan Strategy, it was not considered necessary to re-appraise reasonable alternatives.
 The information presented in the SA Scoping Report for the draft Plan Strategy has been updated to reflect the current evidence and also to take account of the representations received in the previous consultation. The 27 Strategic Policies, 3 Strategic Mixed Use Policies and 114 Operational policies proposed for delivering the draft Plan Strategy underwent further appraisal. In all cases, no reasonable alternative was identified for the policy option, mainly due to:- the option is required to uphold the aims of current legislation, regulations or directives, or the option is required to uphold the aims or policy approach of the RDS, SPPS or other regional or local plans or strategies.
Each policy option was assessed against the sustainability framework to ensure consistency in the approach. The social, economic and environmental features of the Plan area are presented across 14 topics and for each topic the international, national, regional and strategic context is presented. This is followed by the baseline information which presents the most up to date evidence for each topic. An assessment of what might happen if a new LDP is not brought forward is also included and Key Sustainability Issues for the plan area are also presented for each topic.
The SA process has helped influence the content of the draft Plan Strategy by contributing to the critical review of the strategic policies including their reasonable alternatives. Through the SA process, preferred options for implementing strategic and operational policies were identified. In all cases the preferred option represented a sustainable option.
There were two individual representations received in relation to the SA Report submitted by the Department of Agriculture, Environment and Rural Affairs (Northern Ireland Environment Agency) who are the statutory consultee on the SA; and the Department for Communities (Historic Environment Division). A further eight representations included comments on the SA Report. Details of the representations

		and their consideration can be found in the <u>draft Plan Strategy Public</u> <u>Consultation Report</u>
CE3 There are clear mechanisms for implementation and monitoring.	Yes	 Preferred Options Paper The POP was published on the 30th May 2017 with an 8 week public consultation period. Consideration and analysis of the representations received to the POP are set out in the <u>POP Public Consultation Report</u>. Monitoring and review of the LDP was outlined in the key stages diagram on page 8 of the POP. In light of the consultation process, comments received were taken into account before the preparation of the dPS. Draft Plan Strategy To assist the Council in monitoring the objectives and policies in the dPS, a Monitoring Framework has been developed which measures the relevant objectives and policies against a range of indicators and targets. Please refer to Appendix E of the <u>dPS</u> listing the indicators and targets. These include: the housing land supply taken from the annual housing monitor total housing units built on zoned housing sites, total housing provision built on windfall sites within the urban footprint and number of affordable housing units permissions on zoned employment land and amount of land remaining retail and office development permitted within the 3 strategic locations (outside city and town centres) plus the district and local centre the number of demolition consents within Conservation Areas and Areas of Town and Village Character Tree Preservation Orders Education and community facility permissions by area. This list is not exhaustive and will be subject to review at Local Policies Plan stage when zonings/designations are established. Where action is required, for example in relation to the monitoring of housing supply, this will be carried out following the adoption of the Local Policies Plan to ensure the LDP is kept up-to-date and is fully reflective of the monitoring framework.
		Additionally it is anticipated that the Monitoring Framework will be reviewed as part of the development of the new Planning Portal in order to assist Councils in monitoring of the plan policies at the LPP stage.
CE4 It is reasonably flexible to enable it to deal with changing circumstances.	Yes	Preferred Options Paper The Sustainability Appraisal Interim Report which accompanied the POP documents the appraisal of options and their reasonable

alternatives against a sustainability framework, which helped to determine the preferred options. Thirty Key Issues were appraised in the Interim SA Report and were submitted for public consultation, which has helped to shape the more specific policies brought forward in the dPS.
Draft Plan Strategy The dPS reflects existing planning policy, supplemented by Supplementary Planning Guidance. Ongoing monitoring, as set out at CE3 above, will ensure that the policies remain appropriate and effective. This includes the statutory annual monitoring report, as well as other monitoring as set out in the <u>dPS</u> at Appendix E.
Should the monitoring indicate otherwise, the Plan will be reviewed and amended as required.
It is acknowledged that better monitoring, together with regular reviews of the LDP will provide more flexibility enabling the Council to adapt to changing circumstances. The Monitoring Framework provided as Appendix E to the draft Plan Strategy has been developed to measure the relevant objectives and strategic policies against a range of Indicators and Targets.
Sustainability Appraisal The Sustainability Appraisal provides a means of ensuring that the social, environmental and economic needs of the area are considered in plan preparation. It enables the effects of plan proposals to be described, analysed and compared. It also helps identify measures to minimise negative effects and enhance positive effects. Developing options and alternatives is an important part of both plan-making and the SA process. For the dPS the Reasonable Alternatives are the different options put forward during the preparation of the Strategic, Spatial and Operational Policies.
All of the Strategic and Operational Policy objectives were examined and consideration was given to whether any reasonable alternatives to deliver the policy objectives were available. Out of the 27 Strategic Policies and 114 Operational Policies comprising the dPS, no Reasonable Alternatives were identified and details of why they were scoped out are included in the SA report.

6.0 Conclusion

Lisburn & Castlereagh City Council conclude that the information provided within this document demonstrates how the draft Plan Strategy meets all 12 tests of soundness, taking account of all relevant procedural, legislative and policy considerations.

As such, the Council considers that the draft Plan Strategy is ready for submission for Independent Examination and hereby submits the draft Plan Strategy and supporting documents to the Department for Infrastructure for examination of soundness under Section 10 of the Planning (Northern Ireland) Act 2011 and Regulation 20 of The Planning (Local Development Plan) Regulations (Northern Ireland) 2015.

Appendix A: Extract from Development Plan Practice Note 6 Soundness April 2015

PROCEDURAL TESTS

P1 Has the development plan document (DPD) been prepared in accordance with the Council's timetable and the Statement of Community Involvement?

P2 Has the Council prepared its Preferred Options Paper and taken into account any representations made?

P3 Has the DPD been subject to sustainability appraisal including Strategic Environmental Assessment?

P4 Did the Council comply with the regulations on the form and content of its DPD and procedure for preparing the DPD?

CONSISTENCY TESTS

C1 Did the Council take account of the Regional Development Strategy?

C2 Did the Council take account of its Community Plan?

C3 Did the Council take account of policy and guidance issued by the Department?

C4 Has the plan had regard to other relevant plans, policies and strategies relating to the Council's district or to any adjoining Council's district?

COHERENCE AND EFFECTIVENESS TESTS

CE1 The DPD sets out a coherent strategy from which its policies and allocations logically flow and where cross boundary issues are relevant it is not in conflict with the DPDs of neighbouring Councils;

CE2 The strategy, policies and allocations are realistic and appropriate having considered the relevant alternatives and are founded on a robust evidence base;

CE3 There are clear mechanisms for implementation and monitoring; and

CE4 It is reasonably flexible to enable it to deal with changing circumstances.

Appendix 2: LDP Timetable

Initial Timetable (June 2016)

Key Stages		Key Actions	Timescale
1	Agree/Publish Statement of Community Involvement	Informal Community Engagement carried out for 8 week period (last quarter 2015)	May 2016
Plan Preparation	Agree and publish Timetable for LDP	 Consult PAC and other consultation bodies; Seek agreement with Dfl following Council approval of timetable (4 weeks) 	August 2016
	Utilise Evidence Base in consultation with statutory consultees and key stakeholders	 Commission specific studies required; Identification of key issues with relevant statutory consultees and key stakeholders; Consult with Consultation Bodies on scope of Sustainability Appraisal (SA); Initial EQIA and HRA Screening; Consult with Council in advance of publication 	September- December 2016
	Publish Preferred Options Paper with Sustainability Appraisal Interim Report	 Publish SA Scoping and Interim Reports; Minimum 8 week statutory consultation period Input representations on LDP database 	December 2016
	Consider responses to POP	Prepare Public Consultation Report for Council	
2 Plan Strategy	Publish Draft Plan Strategy with Sustainability Appraisal Report (incorporating SEA) Independent Examination	 Publish SA Report; Publish draft Habitats Regulations Assessment, EQIA and Rural Proofing; 8 week consultation period for representations; 8 week period for counter representations; Prepare Public Consultation Report for Council Advisory Report from PAC sent to Dfl; Dfl issues Binding Report to Council; 	3 rd Quarter 2017
	ADOPTION OF PLAN STRATEGY	Council considers Binding Report Publish SA Adoption Statement; Publish Habitats Regulations Assessment, EQIA and Rural Proofing	1 st Quarter 2019
3 Local Policies Plan	Publish Draft Local Policies Plan with Sustainability Appraisal Report (incorporating SEA)	 Publish updated Scoping Report and updated SA Report; Publish draft Habitats Regulations Assessment, EQIA and Rural Proofing; 8 week consultation period for representations; 8 week period for counter representations; Prepare Public Consultation Report for Council 	3 rd Quarter 2019
	Independent Examination	 Advisory Report from PAC sent to Dfl; Dfl issues Binding Report to Council; Council considers Binding Report 	1 st Quarter 2020
	ADOPTION OF LOCAL POLICIES PLAN	 Publish Sustainability Appraisal Adoption Statement (incorporating SEA); Publish Habitats Regulations Assessment, EQJA and Rural Proofing 	Last Quarter 2020
		- Annual Monitoring including Housing Monitor Reports;	
4	Monitoring and Review of Local Development Plan	 5 and 10 year review leading to commencement on a replacement LDP; 	

LDP Timetable (Revision 1 – November 2018)

Key Stages	Key Acti	ons	Timescale
1	Agree/Publish Statement of Community Involvement	Informal Community Engagement carried out for 8 week period (last quarter 2015)	Q2 2016
Plan Preparation	Agree and publish Timetable for LDP	 Consult PAC and other consultation bodies; Seek agreement with Dfl following Council approval of timetable (4 weeks) 	Q3 2016
	Utilise Evidence Base in consultation with statutory consultees and key stakeholders	 Commission specific studies required; Identification of key issues with relevant statutory consultees and key stakeholders; Consult with Consultation Bodies on scope of Sustainability Appraisal (SA); Initial EQIA and HRA Screening; Consult with Council in advance of publication 	Q4 2016
	Publish Preferred Options Paper with Sustainability Appraisal Interim Report	 Publish SA Scoping and Interim Reports; Minimum 8 week statutory consultation period Input representations on LDP database 	Q1 2017
2	Consider responses to POP	Prepare Public Consultation Report for Council	Q3 2017
Z Plan Strategy	Publish Draft Plan Strategy with Sustainability Appraisal Report (incorporating SEA)	Preparation and publication of Draft Plan Strategy & Associated documents for informal viewing-4 weeks* - 8 week statutory consultation period for representations; - 8 week statutory period for counter representations; - Consideration of representations (statement including summary of main issues)	Q3 2019 - Q2 2020
		*Includes SA Report, draft Habitats Regulations Assessment, EQIA and Rural Proofing;	
	Soundness Based Independent Examination	 Submit documents to Department for IE; Advisory Report from PAC sent to Dfl; Dfl issues Binding Report to Council; 	Q3 2020 - Q3 2021
	ADOPTION OF PLAN STRATEGY	 Council considers Binding Report Changes made to finalise Plan Strategy; Publish Sustainability Appraisal Adoption Statement (incorporating SEA); Publish Habitats Regulations Assessment, EQIA and Rural Proofing 	Q4 2021 - Q1 2022
3 Local Policies Plan	Publish Draft Local Policies Plan with Sustainability Appraisal Report (incorporating SEA)	Preparation and publication of draft Local Policies Plan & Associated documents for informal viewing-4 weeks ⁺ - 8 week statutory consultation period for representations; - 8 week statutory period for counter representations; - Consideration of representations (statement including summary of main issues)	Q4 2022
		*Includes SA Report, draft Habitats Regulations Assessment, EQIA and Rural Proofing;	
	Soundness Based Independent Examination	 Submit documents to Department for IE; Advisory Report from PAC sent to Dfl; Dfl issues Binding Report to Council; 	Q2 2023
	ADOPTION OF LOCAL POLICIES PLAN	 Council considers Binding Report Changes made to finalise Local Policies Plan Publish Sustainability Appraisal Adoption Statement (incorporating SEA); Publish Habitats Regulations Assessment, EQIA and Rural Proofing 	Q4 2024
4 Monitor and	Monitoring and Review of Local Development Plan	 Annual Monitoring including Housing Monitor Reports; 5 and 10 year review leading to commencement on a replacement LDP; Monitoring of SA and other Assessments 	On-going

LDP Timetable (Revision 2 – December 2020)

Lisburn & Castle	reagh City Council Local Develo	opment Plan Timetable	
Key Stages	Key Acti	ons	Timescale
1	Agree/Publish Statement of Community Involvement	Informal Community Engagement carried out for 8 week period (last quarter 2015)	Q2 2016
Plan Preparation	Agree and publish Timetable for LDP	 Consult PAC and other consultation bodies; Seek agreement with DfI following Council approval of timetable (4 weeks) 	Q3 2016
	Utilise Evidence Base in consultation with statutory consultees and key stakeholders	 Commission specific studies required; Identification of key issues with relevant statutory consultees and key stakeholders; Consult with Consultation Bodies on scope of Sustainability Appraisal (SA); Initial EQIA and HRA Screening; Consult with Council in advance of publication 	Q4 2016
	Publish Preferred Options Paper with Sustainability Appraisal Interim Report	 Publish SA Scoping and Interim Reports; Minimum 8 week statutory consultation period Input representations on LDP database 	Q1 2017
7	Consider responses to POP	Prepare Public Consultation Report for Council	Q3 2017
Plan Strategy	Publish Draft Plan Strategy with Sustainability Appraisal Report (incorporating SEA)	 Publish Draft Plan Strategy & Associated documents for informal viewing – 4 weeks* 8 week statutory consultation period for representations; 8 week statutory period for counter representations; Consideration of representations (statement including summary of main issues) Consideration of any focussed or minor changes 	Q3 2019 – Q4 2020
		*Includes SA Report, draft Habitats Regulations Assessment, EQIA and Rural Proofing;	
	Soundness Based Independent Examination	 Submit documents to Department for IE; Advisory Report from PAC sent to DfI; DfI issues Binding Report to Council; 	Q1 2021 - Q1 2022
	ADOPTION OF PLAN STRATEGY	 Council considers Binding Report Changes made to finalise Plan Strategy; Publish Sustainability Appraisal Adoption Statement (incorporating SEA); Publish Habitats Regulations Assessment, EQIA and Rural Proofing 	Q2 2022 – Q4 2022

3 Local Policies Plan	Publish Draft Local Policies Plan with Sustainability Appraisal Report (incorporating SEA)	 Publish Local Policies Plan & Associated documents for informal viewing – 4 weeks* - 8 week statutory consultation period for representations; - 8 week statutory period for counter representations; - Consideration of representations (statement including summary of main issues) 	Q4 2023
		*Includes SA Report, draft Habitats Regulations Assessment, EQIA and Rural Proofing;	
	Soundness Based Independent Examination	 Submit documents to Department for IE; Advisory Report from PAC sent to DfI; DfI issues Binding Report to Council; 	Q4 2024
	ADOPTION OF LOCAL POLICIES PLAN	 Council considers Binding Report Changes made to finalise Local Policies Plan Publish Sustainability Appraisal Adoption Statement (incorporating SEA); Publish Habitats Regulations Assessment, EQIA and Rural Proofing 	Q4 2025
4 Monitor and Review	Monitoring and Review of Local Development Plan	 Annual Monitoring including Housing Monitor Reports; 5 and 10 year review leading to commencement on a replacement LDP; Monitoring of SA and other Assessments 	On-going

Appendix 3: LDP Timetable Approval from Dfl

Initial Timetable (June 2016)



Lois Jackson Principal Planning Officer Civic Headquarters Lagan Valley Island Lisburn BT27 4RL First Floor Clarence Court 10-18 Adelaide Street BELFAST BT2 8GB

Tel: 02890540647

Date: 12 August 2016

Dear Lois

Lisburn and Castlereagh City Council Local Development Plan Timetable

Thank you for your correspondence enclosing Lisburn and Castlereagh City Council's local development plan timetable which was received by the Department on 19 July 2016.

In accordance with Section 7(2) of the Planning Act (Northern Ireland) 2011 and Regulation 7 of the Planning (Local Development Plan) Regulations (Northern Ireland) 2015, the Department hereby agrees the Council's Local Development Plan timetable.

You are reminded of the publicity requirements regarding availability of the timetable under Regulation 8 of the Planning (Local Development Plan) Regulations (Northern Ireland) 2015.

If you have any further queries regarding this matter please do not hesitate to contact myself or Suzanne Bagnall.

Yours faithfully

CAROL RAMSEY Director of Strategic Planning Strategic Planning Division



Conor Hughes Head of Service Planning and Capital Projects Lisburn & Castlereagh City Council Civic Headquarters Lagan Valley Island Lisburn BT27 4RL Clarence Court 10-18 Adelaide Street BELFAST BT2 8GB Tel: 0300 200 7830

Email: <u>Alistair.Beqqs@infrastructure-ni.qov.uk</u> <u>George.Turkington@infrastructure-ni.qov.uk</u>

20 December 2018

Dear Conor,

LISBURN & CASTLEREAGH DISTRICT COUNCIL – REVISED LOCAL DEVELOPMENT PLAN TIMETABLE

Thank you for your correspondence received 30 November 2018, enclosing Lisburn & Castlereagh District Council's revised Local Development Plan Timetable for agreement.

In accordance with Section 7(2) of the Planning Act (Northern Ireland) 2011 and Regulation 7 of the Planning (Local Development Plan) Regulations (Northern Ireland) 2015, the Department hereby agrees the Council's Local Development Plan timetable.

Council must satisfy itself that any changes to the Timetable are, where necessary, reflected in the Statement of Community Involvement.

E-mail: planning@infrastructure-ni.gov.uk Website: www.planningni.gov.uk You are reminded of the publicity requirements regarding availability of the Timetable under Regulation 8 of the Planning (Local Development Plan) Regulations (Northern Ireland) 2015.

If you have any further queries regarding this matter please do not hesitate to contact myself or Suzanne Bagnall.

Yours sincerely,

Alistair Beggs Director

Timetable (Revision 2 – December 2020)

Strategic Planning Directorate



Infrastructure An Rolm Bonneagair

www.infrastructure-ni.gov.uk

Clarence Court 10-18 Adelaide Street BELFAST BT2 8GB Tel: 0300 200 7830

Email: <u>sus an wikin@infrastructure-ni.gov.uk</u> juje meroadi@infrastructure-ni.gov.uk

Your Reference: Our Reference:

18 December 2020

Dear Conor

Re: Lisburn & Castlereagh City Council – Revised Local Development Plan Timetable

Thank you for your correspondence received 16 December 2020 enclosing Lisburn & Castlereagh City Council's revised Local Development Plan timetable for agreement.

In accordance with Section 7(2) of The Planning Act (Northern Ireland) 2011 and regulation 7 of The Planning (Local Development Plan) Regulations (Northern Ireland) 2015, the Department hereby agrees the Council's Local Development Plan timetable.

It is noted the Council has acknowledged that there are a number of factors that could potentially impact upon the timescale for LDP delivery. Whilst no further details are provided in relation to these risk factors, the Department would encourage the Council to continue to monitor potential risks, including the wider situation in respect of any impact on the LDP programme as a consequence of the current pandemic.

The Council must also be satisfied that any changes made to the timetable are, where necessary, reflected in the Statement of Community Involvement.

You are reminded of the publicity requirements regarding availability of the timetable under regulation 8 of The Planning (Local Development Plan) Regulations (Northern Ireland) 2015.

> E-mail: planning@infrastructure-ni.gov.uk Website: www.planningni.gov.uk

If you have any further queries regarding this matter please do not hesitate to contact myself, Suzanne Bagnall or Claire Patton.

Yours sincerely

SUSAN WILKIN Deputy Director

Appendix 4: LDP Timetable Consultee Notification

Initial Timetable PAC Notification (June 2016)

Lisburn & Castlereagh City Council

Civic Headquarters Lagen Valley Island Lisburn BT27 4RL Tel: 028 9250 9250 www.lisburncastlereagh.gov.uk



Date: 9 June 2016

Ms Elaine Kinghan Planning Appeals Commission Park House 87-91 Great Victoria Street Belfast BT2 7AG

Our Ref: LDP

Dear Elaine

REF: LDP Timetable Lisburn & Castlereagh City Council

Further to our meeting on Wednesday 18 May 2016, I enclose a copy of the revised Timetable which I trust will satisfy your requirements.

While the timetable has been approved by the Planning Committee, it should be noted that it is still subject to Council approval due to meeting schedules.

I can advise that we will consult with you again should any change occur.

Yours faithfully

Barbara Elliott Planning Manager

Enc.

Initial Timetable Consultee Notification (August 2016)

Lisburn & Castlereagh City Council

Civic Headquarters Logan Valley Island Lisburn 8727 4RL Tel: 028 9250 9250 www.lisburncastlereagh.gov.uk



Your Ref: Our Ref: LDP Timetable

Permanent Secretary Executive Office Office of the First Minister & Deputy First Minister Stormont Castle Stormont Estate Belfast BT4 3TT

Date: 19 August 2016

Dear Sir/Madam

REF: The Local Development Plan Timetable for Lisburn & Castlereagh City Council

In accordance with Regulation 5 of the Planning (Local Development Plan) Regulations (Northern Ireland) 2015, Lisburn & Castlereagh City Council wishes to consult with you on its Timetable for the Local Development Plan. The Timetable has been approved by resolution of the Council and agreed by the Department for Infrastructure. The Timetable will be advertised and published on the Council's website in due course.

I would be grateful if you have any comments to forward them to the Local Development Plan Team at the above address, within two weeks of the date of this letter.

Yours faithfully

Barbara Ellott Planning Manager

LDP Timetable PAC / Consultee Notification (Revision 1 – November 2018)



Civic Headquarters Lagan Valley Island Lisburn BT27 4RL Tel: 028 9250 9250

Tel: 028 9250 9250 www.lisburncastlereagh.gov.uk



Date: 9th November 2018

Our Ref: Our Ref COR/LDP/SC/Revised Timetable

Dear Sir/Madam

Re: The Local Development Plan Timetable for Lisburn & Castlereagh City Council – Revised

In accordance with Regulation 5 of the Planning (Local Development Plan) Regulations (Northern Ireland) 2015, Lisburn & Castlereagh City Council wishes to consult with you on its revised Timetable for the Local Development Plan.

I would be grateful if you have any comments to forward them to the Local Development Plan Team at the above address or at LDP@lisburncastlereagh.gov.uk, within two weeks of the date of this letter.

Following approval by resolution of the Council, the Timetable will be submitted to the Department for Infrastructure prior to it being advertised and published on the Council's website.

Yours faithfully

^{I ℓ}Conor Hughes Head of Planning and Capital Projects

LDP Timetable PAC / Consultee Notification (Revision 2 – December 2020)



Civic Headquarters Lagan Valley Island Lisburn BT27 4RL Tel: 028 9250 9250 www.lisburncastlereagh.gov.uk



Date: 3rd December 2020

By email

Our Ref: Our Ref COR/LDP/SC/Timetable Revision 2

Dear Sir/Madam

Re: Local Development Plan for Lisburn & Castlereagh City Council – Revised Timetable

In accordance with Regulation 5 of the Planning (Local Development Plan) Regulations (Northern Ireland) 2015, Lisburn & Castlereagh City Council wish to consult with you on its revised Timetable for the Local Development Plan.

I would be grateful if you have any comments to forward them to the Local Development Plan Team at the above address or email LDP@lisburncastlereagh.gov.uk within ten days of the date of this letter.

Following approval by resolution of the Council, the Timetable will be submitted to the Department for Infrastructure for agreement prior to it being advertised and published on the Council's website.

Yours faithfully

Conor Hughes Head of Planning and Capital Development

Appendix 5: Statutory Consultees Development Plan²

The following consultation bodies are statutory consultees for the Local Development Plan process (for further details see pages 54 to 57).

- 1. Northern Ireland Government departments;
- 2. The adjoining Council(s);
- 3. Water or sewerage undertakers;
- 4. The Northern Ireland Housing Executive;
- 5. The Civil Aviation Authority;
- 6. Any person to whom the electronic communications code applies;
- Any person who has a licence granted under Article 10(1) of the Electricity (Northern Ireland) Order 1992;
- 8. Any person who has a licence granted under Article 8 the Gas (Northern Ireland) Order 1996.

² As set out in The Planning (Local Development Plan) Regulations (Northern Ireland) 2015 Part 1 Section 2 (1 a-h)

LDP Statutory Consultee Details³

Office of the First Minister & Deputy First Minister Department of Agriculture, Environment & Rural Affairs **Department for Communities Department of Education** Department for the Economy Department for Infrastructure **Department of Finance** Department of Health Department of Justice Director of Strategic Planning - Department for Infrastructure Chief Planner - Department for Infrastructure Director of Public Transport - Department for Infrastructure Director of Rivers - Department for Infrastructure Director of Transport Policy - Department for Infrastructure Director of Water & Drainage Policy - Department for Infrastructure Armagh City, Banbridge & Craigavon Borough Council **Belfast City Council** Antrim and Newtownabbey Borough Council Ards and North Down Borough Council Newry, Mourne and Down District Council NI Water Northern Ireland Housing Executive NATS Ltd **AB Internet Limited Airband Community Internet Limited Airwave Solutions Limited** Affiniti Integrated solutions limited Affinity Water Ltd Aquind Limited Argiva Communications Ltd Argiva Services limited Argiva Limited Argiva No 2 Limited Argiva No 3 Limited Anglian Water Services Ltd AT & T Global network services (UK) B.V. Atlas Communications NI Limited (aq) Limited Atlas Tower Group Limited Axione UK Limited Aylesbury Vale Broadband Limited Fibrus Networks Ltd

ΒT

Bolt Pro Tem limited **Boundless Networks Ltd** Box Broadband Ltd **Bristol Water Plc** Britannia Towers II Ltd Broadband for the Rural North limited **Broadway Partners Limited** Bytel Networks Ltd Call Flow Solutions Ltd Cambridge Fibre Networks Ltd **Cellnex Connectivity Solutions Limited Cellnex UK Limited Central North Sea Fibre Telecommunications Company Limited** Centric Telco Itd CityLink Telecommunications Limited **CityFibre Metro networks Llimited** Cogent Communications UK ltd **COLT Technology Services Community Fibre limited Concept Solutions People Itd** Cornerstone Telecommunications Infra Ltd **County Broadband Limited** Dwr Cymru Cyfyngedig **EE** Limited Eircom UK Ltd **Energis Communications Itd Energis Local Access Itd** The Environment Agency EU Networks Fiber UK limited Eurobell (south west) Limited Eurobell (sussex) limited Eurobell (west kent) limited Exascale Limited F&W Networks **Fibre Assets Limited Fibrenation Limited** FibreSpeed Limited **Fibrewave networks NWP Street Ltd** FLAG atlantic UK limited Fuiitsu services limited Full Fibre Ltd G. Network Commuications Gamma Telecom Holdings Ltd **GeneSYS** Telecommunications limited **GEO** metro Limited

³ Correct as at October 2019

GEO networks limited **Gigaclear Limited Glide Business Limited Grain Communications Limited** GTT International B.V. Hen Beudy Services Limited Hibernia Atlantic (UK) Ltd Hibernia Express (UK) Limited **Highlands & Islands Enterprise** Hutchison 3G UK Ltd Hyperoptic Ltd **I4** Technology Group Limited In Focus Public Networks Ltd. Infolines Public Networks Ltd InTechnology Smart Cities Limited Integrated Digital Services Limited Internet Central Ltd **Internet Connections Limited** Internetty Ltd Interoute Networks Limited **ITS Technology Group Ltd IX Wireless Limited** Jurassic Fibre Limited **KCOM Group Limited** Lancaster University Network Services Limited Liberty Networks Lightning Fibre Ltd Lonsdale Network Services Ltd Lothian Broadband Networks Ltd M 12 Solutions Limited M3Com 11 Limited, Bermuda Michael Aubrey Partnership Ltd MLL Telecom Ltd MS3 Networks Ltd My Fibre Ltd NATS (En Route) PLC Neos Networks Ltd Netomnia Limited Net Support UK Limited Network Rail Infrastructure Limited NextGenAccess Ltd Northumbrian Water Limited Otix Sites No 1 Ltd Virgin Media Orange Personal Communication Services Ltd Open Fibre Networks Ltd **Open Network Systems Limited Optical Fibre Infrastructure Limited** Quickline Communications Limited PCCW Global Networks (UK) Ltd **Peoples Fibre Limited**

Persimmon Homes Ltd **Railsite Telecom Limited Ranston Farm Partnership** Reach Europe Ltd Redshelf Ltd Scottish Water Sea Fibre Networks Ltd Severn Trent Water Ltd Severn Trent Retail Services Limited Sky Telecommunications Services Limited Sky UK Limited Smallworld Media Communications Limited South East Water Limited South West Water Limited Sprintlink UK Ltd Spyder Facilities Limited SSE Telecommunications Limited Subtopia Limited Sutton and East Surrey Water Plc Swish Fibre Limited Tata Communications (UK) Limited **Telecom Infrastructure Limited Telewest Limited** TalkTalk Communications Ltd Telefonica UK Ltd Telia Carrier UK Ltd Thames Water Utilities Ltd The Wireless Infrastructure Company Ltd The Wireless Asset Company Ltd **Telecommunications Wireless & Infra Services Ltd** Telensa Ltd Thus Group Holdings Ltd **Telent Technology Services Limited** TIBUS (The Internet Business LTD) **Timico Partner Services Ltd** Tiscali UK Ltd Toob Ltd **Truespeed Communications** Ulstercom Ltd United Utilities Plc Urban Innovation (UIC) Limited UK Broadband Ltd Verizon UK Ltd ContourGlobal Solutions (NI) Virgin Media Wholesale Ltd Vodafone Enterprise UK Vodafone Ltd Voneus Limited Vorboss Limited Vtesse Networks Ltd VX Fiber Limited

Wifinity Limited Wightfibre Limited Wildcard UK Ltd Woosh Broadband Ltd WPD Telecoms Ltd Yorkshire Water Service Ltd Zayo Group UK Limited Zayo Infrastructure Uk Ltd Zzoomm PLC AES Ballylumford (Premier Power Ltd) Board Gāis Energy Ltd **Brookfield Green Energy Budget Energy Ltd** Click Energy **Electric Ireland** Electricity Supply Board (ESB) ElectroRoute Energy **Energia Customer Solutions NI Ltd** Evermore ES Ltd Firmus Energy (supply) Ltd Go Power (LCC Power Ltd) LCC Group Ltd Naturgy Ltd **ONI Electricity Limited** Power NI (NIE Energy Ltd) **NIE Networks** SSE Airtricty Energy Supply Limited 3T Power Limited AES Ballylumford (Ballylumford Power Ltd) AES Kilroot Ltd (Kilroot Power Ltd) Altahullion Wind Farm Altamuskin Wind Farm Ltd Altaveedan Energy Limited Antrim Wind Energy Ltd – Elginny Hill Wind Farm **Brockaghboy Windfarm Ltd** Carn Hill Windfarm Ltd **Cornavorrow Windfarm** Church Hill Energy Ltd Willmount Ltd (Castlecraig Wind Farm) AC Automation (UK) Ltd DSU generation license AC Automation (UK) Ltd DSU Supply Licence Wessex Water Services WHP Telecoms Limited **Crighshane Energy Ltd** Crockagarran Wind Farm Ltd Crockandun Wind Farm Ltd Curryfree Wind Farm Ltd Dunbeg Windfarm Ltd **Dunmore Wind Farm Limited**

EEB7

ERE Developments Limited Full Circle Generation Ltd Garves Wind Ltd Gortfinbar Windfarm Ltd Gruig Wind Farm Ltd Hunters Hill Wind Farm Ltd Hunter's Hill Wind Farm Ltd Carrickatane Site Hunters Hill Wind Farm Ltd Crockdun Site Hunters Hill Wind Farm Ltd - Eglish Site Inishative Wind Farm Limited Lendrum's Bridge Wind Farm Ltd Lightsource SPV 10 Ltd Lightsource SPV 48 Ltd Lightsource SPV 94 Ltd Lightsource SPV 231 Ltd Lightsource SPV 231 Ltd Long Mountain Wind Farm Ltd Lough Hill Wind Farm Ltd Mantlin Ltd (Slieve Rushen Wind Farm) Molly Wind Limited Monnaboy Wind Farm Limited Ora More Energy Ltd Owenreagh Wind Farm Rasharkin Solar PV Wheelhouse Energy (NI) Ltd Scottish Power Renewables (UK) Ltd Screggagh Windfarm Ltd Short Brothers PLC T/a Bombardier Aerospace Slieve Divena Wind Farm Ltd Slieve Divena Wind Farm No. 2 Ltd Smulgedon Windfarm Ltd SSE Renewables UK Limited Generation License) Tappaghan Wind Farm (NI) Ltd Teiges Mountain Wind Farm (NI) Naturgy Ltd Thornog Windfarm Ltd Tyrone Wind Energy Licence WEL Solar Park 15 Ltd (now Lisburn Solar Ltd) Premier Transmission Limited (PTL) **Electric Ireland** West Transmission Limited (WTL) GNI (UK) **Phoenix Natural Gas Limited Firmus Energy Limited** SGN Natural Gas Limited Firmus Energy (Supply) Ltd- Ten Towns Firmus Energy (Supply) Ltd- Greater Belfast Area **NI Projects**

Activation Energy DSU Ltd Generation license Activation Energy DSU Ltd Supply License Electricity Exchange Ltd Generation Licence Electricity Exchange Ltd Supply Licence Empower Generation Ltd Generation License Empower Generation Ltd DSU Supply License Energy Trading Ireland DSU Ltd DSU Generation License

Energy Trading Ireland DSU Ltd DSU supply License iPower Solutions Ltd DSU Generation License iPower Solutions Ltd DSU Supply License Kiwi Power Limited DSU Generation License Kiwi Power Limited DSU Supply License Powerhouse Generation Ltd DSU Generation License Powerhouse Generation Ltd DSU Supply License Wire-Lite Sensors Ltd DSU Generation License Wire-Lite Sensors Ltd DSU Supply License SONI

Belfast Gas Transmission Limited

Go Power Flogas Natural Gas Limited Energia ESB Gas Supply Licence Power NI Energy Limited SSE Airtricity Gas Supply (NI) Ltd SSE Airtricity Energy Supply (NI) Ltd SSE Energy Supply Ltd Shell Energy Europe Ltd Viridian Energy Limited Bord Gāis Energy Ltd **AES Ballylumford Limited** British Gas Trading Limited Coolkeeragh ESB limited Power NI Energy Limited (formally NIE plc) **ElectroRoute Energy Trading Ltd** Islandmagee Storage Limited Northern Ireland Authority For Utility Regulation

Appendix 6: LDP Non-Statutory Consultees

Sustrans NI Lagan Valley Regional Park Royal Society of Ulster Architects Royal Society for the Protection of Birds (NI) Renewable NI Woodland Trust Mencap NI Council for Nature Conservation & the Countryside (CNCC) MLK Development Corporation Ulster Aviation Society National Trust

Appendix 7: LDP Stakeholder Group

LCCC Director of Service Transformation	LCCC Statistician	LCCC Director of Service Support
LCCC HOS Planning	LCCC Director of Leisure Services	LCCC Biodiversity Officer
LCCC HOS Economic Development	LCCC HOS Building Control	LCCC Community Planner
LCCC Director Environmental Services	LCCC Community Support Team	Shared Environmental Service
LCCC HOS Parks and Leisure	NI Water	RDS - Plan Scrutiny Team
Translink	Rivers Agency	DFI, Advice and Guidance Team
Historic Building Council	Inland Fisheries	Education Authority
Ministerial Advisory Group	Lagan Canal Trust	Department for Infrastructure Transport NI, Eastern Division
Lagan Valley Regional Park	Natural Environment Division, NIEA	SERC
NIHE	Historic Environment Division Heritage Records & Designation Branch	SIB
Invest NI	LCCC Performance Improvement Officer	Tourism NI
DETI Minerals & Petroleum Branch	LCCC Waste Services Manager	Quarry Products Association NI
National Farmers Union		

Appendix 8: LDP Community / Voluntary Groups⁴ Consultees

2nd Lisburn Boys Brigade **3D Youth Centre** Aghalee Village Hall ASCERT Atlas Women's Centre Autism NI Support Group **Ballinderry War Memorial Committee** Ballybeen Improvement Group **Ballybeen Men's Motivation Group** Ballybeen Women's Centre **Ballymacash Regeneration Network** Ballymacward Pre-School Play Group Ballycarrickmaddy Primary School Ballyoran Community & Arts Group Bandanas for the Brave **Beechland Community Group Brookmount Cultural & Educational Society** Calligraphy Group Carryduff Historical Society **Carryduff Playcare Centre** Carryduff Pre School Carryduff Regeneration Forum Carryduff Retirement Group Castlereagh Lifestyle Forum Causeway Meadows Community Assoc **Community Advice Lisburn & Castlereagh Community Dementia Care NI** Compassionate Friends (The) **Crosspoint Youth** Damask Community Outreach Derriaghy Village Community Assoc. Dream Scheme NI Dromara Community Group Dromara Connect Dromara Local History Group Drumbeg Community Association Drumbeg Women's Institute Drumbo & District Community Assoc. **Drumlough Community Association Dundonald Bowling Club** Dundonald Elim **Dundonald FC** Dundonald Food Bank Dundonald Ladies Group Dundonald Women's Institute **Dundonald Historical Society**

Lagan Valley Vineyard Church Laganview Enterprise Centre Lambeg & District Ratepayers Larchfield Community Development Assoc. LCC Community Trust LCC Community Choir LCCC Cross Community Group Lisburn Downtown Centre Lisburn LEO Talking Newspaper Assoc. Lisburn North Community Association Lisburn Historical Society Lisburn Outlook Lisburn Sea Cadets **Lisburn Temperence Junior** Lisburn YMCA Logic Lurganville & District Community Assoc. Maghaberry Community Assoc Maghaberry Parent Teacher Association Manor Park Community Association Manor Park Resident's Association Maze Brookfield Women's Institute Mazetown Rural Action Collective **Moat Park Rangers** Moira Friendship Group Moneyreagh & District Community Association Needlecraft Maze Brookfield Women's Institute Mazetown Rural Action Collective Newtownbreda Community Association Newtownbreda WI **Old Mills Bowling Group** Old Warren Community Association Pride of Ballybeen Community Flute Band Pound Bridge & District Community Association **Redwoods Tenants Associaiton Resurgam Community Development Trust Resurgam Youth Intiative Rural Community Network** Saintfield Road Presbyterian Church St Patrick's Youth Club St Patrick's Pastoral Centre Sarah Crothers Centre Senior Citizens Saturday Club Seymour Hill & Conway Residents Association Shopmoblity Lisburn

⁴ Provided by LCCC Community Services (Correct as at October 2019)

Edgar Boyd Tennant's Association **Emerge Councelling** Friday Fun Club Gap Community Centre Moira **Glenavy Community Partnership Glenavy Youth Project Glenclare Friendship Group** Halftown Resident's Association Harmony Hill Community Group Hilden Community Association Hillhall Regeneration Group Hillsborough & District Village Committee Hillsborough Community Centre Ltd Homestart Lisburn / Colin Intercultural Friendship Killynure Community Association Knockbreda Parish Thursday Club Knockmore Community Association

Stoneyford Youth & community Association Stoneyford Jubilee Committee Supporting Communites Surestart The Thursday Club The Lambeg Project The Waterways Community The Welcome Project Timeout Toddle In Pre School (Moneyreagh) Tonagh Neighbourhood Initiative **Ulster New Zealand Trust** University of the 3rd Age Whitemountain & District Community Assoc. Yallaa YOGA

Appendix 9: LDP Section 75 Groups⁵ Consultees

Accord NI **Action Cancer** Action for Children NI Action on Hearing Loss Action Mental Health Action MS Adopt NI Advice NI Age NI Age Sector Platform Alliance Party NI Alzheimer's Society NI Antrim & Newtownabbey Borough Council An Munia Tober Ards & North Down Borough Council Armagh City, Banbridge & Craigavon BCl Arthritis Care NI Arts Council NI Arts & Disability Forum Autism NI Aware NI Bahai Council NI Baptist Union of Ireland (NI) **Belfast Butterfly Club Belfast City Council Belfast Islamic Centre British Deaf Association** Bryson Charitable Group **Cancer Focus NI** Cara Friend CARE NI Carers Forum on Learning Disability (Lisburn) **Carers NI** Causeway Coast & Glens Borough Council **Cedar Foundation** Chief Officers 3rd Sector **Chinese Welfare Association NI** Children in NI Children's Law Centre Chrysalis Women's Centre

Coiste

Commissioner for Older People NI Committee on the Administration of Justice **Community Development & Health Network NI Community Places Consumer Council NI** Council for Homeless NI **Cruse Bereavement Care Democratic Unionist Party Department for Communities** Department for the Economy Department for Health Department for Infrastructure Dept of Agriculture, Environment & Rural Affairs Department of Education **Department of Finance Department of Justice** Derry City & Strabane District Council **Diabetes UK Disability Action Disability Forum Disability Sport NI Early Years Education Authority NI Employers for Childcare Employers for Disability NI** Enable NI **Equality Coalition Equality Commission NI** Extern NI Fermanagh & Omagh District Council Gender Jam NI Guide Dogs (NI) IMTAC **Include Youth Inspire Mental Health** Institute of Directors Irish Congress of Trade Unions NI Irish Council of Churches Irish Methodist

⁵ Provided by LCCC Equality Officer – Correct as at January 2020

Jewish Faith L&CCC Lagan Valley Rural Transport Law Centre NI Leonard Cheshire Disability Lisburn Chamber of Commerce Lisburn Enterprise Local Government Staff Commission Mencap Mid & East Antrim Borough Council Mid Ulster District Council Mind Wise NI Mind Yourself **Muscular Distrophy MS Society NI** National Deaf Children's Society **NSPCA** Newry Mourne & Down District Council NI Assoc Care & Resettlement of Offenders NI Commissioner for Children & Young People **NI Community Relations Council** NI Chest Heart & Stroke Association NICVA NI Downs Syndrome Association NIHE NI Muslim Family Association **NI Public Service Alliance** NI Youth Forum Playboard NI Parenting NI Ltd Pobal **Polish Association NI** Polish Educational & Cultural Association Praxis Care **Presbyterian Ireland Progressive Unionist Party** PSNI Queen's University Belfast Radar NI Respond (Ostomy Supplier) **Rethink Mental Illness RNIB NI Rural Community Network**

Rural Development Council NI Rural Support SAIL Save the Children (NI) Sense NI SDLP Simon Community NI SEHSC Trust Sinn Fein South Eastern Regional College Sport NI The Executive Office **Tourism NI Training for Women Network Transgender NI** Translink **Ulster Scots Agency Ulster Unionist Party** Unison Ultach Volunteer Now Women's Aid NI Women's Forum NI Women's Resource & Development Agency Women's Support Network Workers Party Youth Link

Appendix 10: POP Public Notice

1st Public Notice - 30th March 2017

Pathic Relices Pathic	Nutices	Public Notices	Public Notices	Public Matices	Public Notices	1000	Antiques Act
LCCCC Littlan A Conferencial City Councel		Dr The	nesa Donaldson Charl Executivo demoglugovuk	101VD./president meconics in exponencies while the series and robustom (No Coner 2008) meaning on 10 Acceptor 2019	AA/THOMITY INI, INI THA AMERICANDUS INI DATABASE AMERICANDUS INI DATABASE AMERICAN AT IN DATABASE AMERICAN AMERICAN A spread to content the federation	5 HPLIMOI	Grand Church Active Service in Art 11 and 12 and 12 and 12 Antonion, 21 and 12 Antonio, 21 and 21 Antonio, 20 Antonio, 20 Antonio, 20 Antonio, 21 Antonio,
LOCAL DEVELC PREFERED OPTIONS P In accordance with Regulation Regulations Nathern Insteind 2 notice that, on 32th March 2017 Prefered Options Pager (POP) of 8 weeks which classs on 25th The POP is a consultation page strategic plasming issues which Local Development Plan II group a range of possible actions on 1	APER 0 of the Plan 015, Lisburn 1, the Council for its emergin 1 May 2017 r intended to will influence ides the visio	ning 8.ocal Developmer 8 Castlemagh City Cruz will contrivence consult ng Local Development I promote delate in relat the preparation of Raje 0 s, strategic objective).	nig) hereby given ation on the familiar a period ion to key Council's new, key iosues and	 Approx Fill Programmer State Bart Receivery State Bart Directory and Bart Programmer State State Programmer State State Programmer State Barton Receiver State State Barton Receiver State Sta	The effective e	General Englisymood	Mindada Angela and Ang
planned growth for the Council the POP together with relevant	area. The Co			Cortacita			The local second
The POP is being published alo which are subject to an 8 week a Sustainability Appraical Intern Appendent 1, a Sustainability 5	ng with a nur public consu t Report (inc	itation period. These do prpovating Strategic Env	ourrienta include -	4	Republic of Ireland	351	
The POP and all relevant support website at www.lsbumcasteres between the hours of 9em - 5p	Igh gov sk al	id will also be available.	for examination	ROLDATS treationer	KELIYS	West to prove compared that while the set of the set of the transition of the set of the set of the compared of the set of the set of the compared of the set of the set of the	Arbuirs for Eal Brand new Elect
Civic Headquarters, Legen Va			rologi (n.	Northern Ireland		The second secon	Rise Reckner
Planning Staff will be available a as part of our public consultation			working hours		PASSION	The state of the second state	Bargaine Just roses (27) Not tartis (27)
How to Respond				23	FOR	the without the	Test Missistaris from 10 Changer Hart Ship Prod Flow Officers
You can respond in a number of your views on line by visiting ou the online survey for the Pretern Alternatively you can complete LDPGIsburncastlensigh goru & A written submission may also b	r Local Deve ed Options P the Preferred	opment Plan webpape aper at sewel/sturncas Options Response Firm	and completing fersagh gos uk n and email 8 to	Spring Special	CAUDCENTS "Reserve have Town" 1000 - 1200 Age(0 Water to get Phones, Paul, Joint of poor officients Joint of poor officients	SALES / WARTS	Tel: (028) 9083 411 energial 9083 411 energial (080 61) (09099 60000 600 (09099000) (09099000) (09099000)
A written submission may also t Liaburn & Castleneigh City Cou 8127 481				Overnight	TV2's Gadget Ours Colin Baker		Souther Condition (12) Two colds along colds
THIS CONSULTATION WILL C Planning Drop-In Events We are able footing in sumber o area, and invite interested parts Options Paper with Council Off	f drop-in eve to ito attend a	nts during this period ac ind discuss appects of t	road the Council te Preferred	B&B, and a welcome cocktail on arrival.	for all the tips advice on the latest gistrees and gatgets. Final Missivezia. GOLF CLEMICS	Antiques Art Interna Bateria B	Addeter Banke RECORDS WANTED TOP
Verue Oak Room, Lagan Valley	Event Type Dogo-In	Date Thursday Ott April	Time 14.00 - 16.00	From £55pps	- Gardening - Parting and bis more Midwaek Packages	Chipat Fine.	PRICES
Island, Lisburn	2.070.02	11003003000000	dissection.	Telephone	(00353) 53 9132114	The Pase Sale Ramp in Sering, Ann Facts Employee Tell, 028 (3026) 7431	CALL ANDY
Oak Room, Lagan Valley Island, Usburn	Drop-In	Thursday 6th April	18.30 - 20.20	028 4372 1066 hastingshotels.com	www.kellys.ie	many more through the lot	17738.297980
Function Suite, Bradford Court, Upper Galwaly, Belfast	Drop-In	Tuesday 1191 April	14.00 - 16.00	Property and has a come	a a subsequent	The start will said	TO STATUTE
Function Suite, Bradford Court, Upper Galwally, Belfast	Drop-in	Sunday 11th April	18.30 - 20.30	A Dark P start with the P reserved of the second start of the seco	Carevane for Sale	Caravanx for Sala	Example for Sa
Lough Moss Leisure Centre, Hillsborough Read, Carrydulf	Drap-in	Thursday 13th April	18.33 - 20.30	The second secon	(
Enter Community Centre, 9 Graigieth Drive, Dundonakt	Desp-In	Wednesday 19th April	18.39 - 20.30	Aepublic of ireland	Johnstons	The second second second	ection of Pre-owned
Maghaberry Community Centre, Maghaberry Post Maghaberry	Deep-In	Wednesday 76th April	18.39 - 20.30	The state of the second	Caravans Lt Letterkeney	d. holiday l	homes in stoc
Hilfsborough Village Centre, 7 Ballynahinch Road, Hilfsborough	Drap-In	Tuenchey 2nd May	18.30 - 20.30	NAME OF OCCUPANT & DESIGN OF OCCUPANT OF O	100 million	in Marbl	
		B	egy for the new		1811		ps, Melmore

2nd Public Notice – 7th April 2017

Public Nations Public	Matkats	Patrix Notices	Pablic Netices	Puest	e NelleesP	ublic Motices Pa	Blic Nations	Patrie No.
LCCC		Or The	ress Donatchion	Pla	anning		100	Belfast
Cartereage City Council		www.isterncer	Chief Executive (Breagh-govus).	Ap	plicatio	ns	9	City Cour
LOCAL DEVELO	PMEN	NT PLAN		Automatic secondaria unitaria Car	A of the following prevents, miniput, period, brinning the environment that the environment of the second secon	applications, including related p and to the Local Gaussian that enhal Street; behavior: 6 Starr at	reprint and plane. I rel todo, al the Battle of 5 Digen, Manufacto	ne available to need a d Planning Salvice av e Proble, by calling
PREFERRED OPTIONS P	APER			Written of	prevents should be palled	F 0642, or by smalling planning8 top within the cent 14 days		
In accordance with Regulation Regulations (Northern Instand) 2 notice that, on 30th March 2011 Preferred Options Paper (POP) of 8 weeks which closes on 25t	015, Lisbury 7, the Gounc for its enterg	A Castlereigh City Could will commence consult	ation on the	App Ref Control	n, with the patient of manager disatures for Ballant area Longiture - Streeper Dr	Proposal (in low) Single states and economic		
		Same new m		100m/	10 Supergrade 240 113 Filosophice 244	Single Holly, has adversion a Alteratives to their secondary		1000
The POP is a consultation pape strategic planning issues which				1000	+)+ Erick Red read	Loft administration with doublest	Party of the party of	
Local Development Plan. It prov	vides the visi	on, strategic objectives.	key issues and	Denty?	10 Gentured Dr. C. 13 47 House Ave.	Single Monte the actions of the sector of th		
a range of possible options on t planned growth for the Council				DiMP.	· isotok Web	2 More than the and some states		
the POP together with relevant.	with Feation	where the sum of the sum	are indicated in	10.09/	of Hogelan Pa	Single shores was automasin	10000	and the second
The PCP is being published alo		mber of other key subpo	ting documents	10017	12 Calverage Ph.	Conversion of galage to along Single threes lead internation	reader reading	sensions' charges
which are subject to an 8 week.	public conta	utation period. These do	cuments include	10329	13 Care Gate	lings story maintenant of	-	
a Sustainability Appraisal Intern Assessment), a Sustainability S	n Neport (inc cobing Rend	sorporating Strategic Env et and an Equality Isroe	Honorential	(SA97	Polonge Ad	en Regiliguarisen portscalor		
The POP and all selevant suppo				1004.0	10 Husseam, Sumbalated 11 Antapagnati-Chem	Erign slowy ade acterious frage slowe has asterious		
website at wew, laburncaetiers	aph poviuk s	nd will also be available	for examination	100114	12 sincerety 50	Charge of Lee Inst sifes in	Factor termination	apprint to 1 stores
between the hours of 9am - 5pr	m (Monday i	a Friday) in the Douncil o	ritices at	iner	In site the case Manual P	watersion and flat cost may dr b) 3 dealtings betrokent-har		
Civic Headquarters, Lagan Va	Bey Island, I	Lisburn BT27 4RL			C 1014 monthly 10	Charge of use from office to marganisation. 3 story rate of	I shart series againing	-
Planning Staff will be available a as part of our public consultate	it Lager Val is on the PD	ey tiland during normal s P	earlying hours	1998	Carvin Laborator 1 and 3 Stargan Put	Stight string size or arrival	ta ACM	
How to Respond				0.010	101104-00400	Change of use of ground line direk for consumption on the minimum deadling and galage	Part offer and the	als for the sale of the
You can respond in a number of your views on line by visiting ou the online survey for the Prefer Alternatively you can complete LDPB1eburncestleresph.gov uk A written submission may also 1 Linburn & Castleresph City Cou B177 Attu-	r Local Deve ed Options F the Preferred be forwarded	fopment Plan webpage a haper at www.lisburncast I Options Response Forn I to Local Development I	and completing temagh, gov uk, n and email if to "	0075/F 0575/L8 0576/F 0076/F 0106/F 0106/F	- FLinepe D	Conservation of Inserting to the Dependence of internals was also Delarge of use from reactions 2 storing and angle storing all drift, conservation and associng 2 storing and angle storing the 3 storing and angle storing.	al far si Har malls 4 far sffaran 4 actoristica 1935 fra far bar satar	8
	A. 1993		All and a second second	11437	141 Diversitie Ref	Tel Roll extension, front and works	ne provi fast are	
THIS CONSULTATION WILL C Planning Drop-In Events We are also holding a number o	f drop-i-l eve	ents during this period ap	tons the Council	1997 Date	(10.1pps/ Matrix Its) (0.150/was) Aux	Remove garage, 2 stores man alteratorie to cancular artime Single storey tear avtension	ca sui pade pasi	
area, and invite interested partie Options Paper with Council Offi	is to attend a cials. Debails	and discuss aspects of the	In Pretamod	mart.pc	Larma at hi List Bolge	Charige of unit to residential, frequency of compliance 3, 4 at		
Venue	Event Type	Date .	Toria 1		To wrist accelerant cut Languardiantic Feb			
Oak Room, Lagan Valley	Drop-M	Thursday fith April	14.00 - 16.00		17 Oprimper (h	Senator and spinor with	right stores hubbles	
Island, Lisburn	2000	S SUCKY STOR	0.000	2227-0	Theorem (a)	factor office and processo	on he have been set	-
Oak Room, Lagan Valley Island, Lisburn	Dep-in	Trundler Bh Apre	18.30 - 29.30	01134	PERCENTER PR	2 shows also and lear enter- party area tensorial beauty 2 apartments tensorial with	ent and oright stores man	the other and t
Function Suite, Breaford Court, Upper Galwoly, Beitast Function Suite, Breaford Court,	Drap-in Drap-in	Tenday 11th April Tenday 11th April	14.00 - 16.00	-	In Frankriker Steeparts			
Upper Galwally, Belfast Lough Moss Leisure Centre.		130-033904_1	1000000000	ever bell	at 2 go A period	offen al tead for days serves as	Per o scalate a	
Hillaborough Road, Carrydulf	Deap-In	Thursday 13th April	18.35 - 29.30					
Enler Community Centre, 9 Craigeth Drive, Dundonaid	Diop-In	Wednesday 1995 April	18.30 - 20.30	6			Ngaes. Art	-
Maghaberry Community Centre, Maghaberry Road, Maghaberry	Drap-In	Wednesday 26th April	10.30 - 20.50				Antiques Far	
Hillsborough Village Centre,	Drog-in	Tuesday 2nd May	18.30 - 20.30	45/	ANEHALS SAL	the state of the s	Instant Report & South Instant Report & South Instantion	Ave Artsport
7 Ballynafwrch Roed, Hillsborougt								

Appendix 11: Draft Plan Strategy Local Advertisements

DPS Formal Consultation 1st Local Advertisement – 1st November 2019

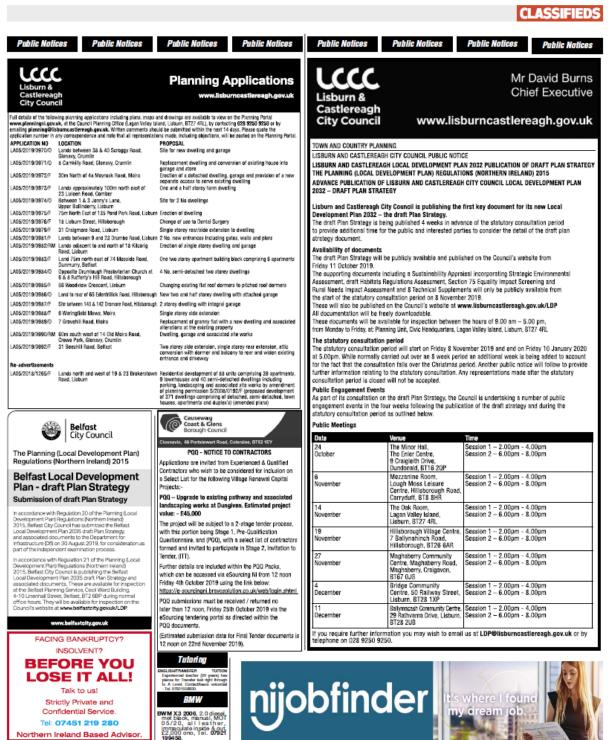
FRIDAY NOVEMBER 1 2019 RELEAST TELEGRAPH 44 CLASSIFIEDS Public Natices $\boldsymbol{\alpha}$ Mr David Burns Planning Applications Lisburn & Castlereagh City Council Chief Executive Lisburn & www.lisburncastlereagh.gov.uk Castlereagh **City Council** Full details of the following planning applications including plans, maps and divavings are available to view on the Planning Portal www.planning@ilsourses.the Council Planning Office (Lagon Valley bland, Libourn, 8172 ARI), by contacting (028 9550 9550 or by emailing planning@ilsoursessfbereagh.gov.uk. Written comments should be automated within the next 14 days. Please quote the application number in any correspondence and next that all representations made, including objections, wild be parted in the Planning Portal. www.lisburncastlereagh.gov.uk TOWN AND COUNTRY PLANNING LOCATION PROPOSAL EVID Sub East of SE Knockcalm Read, Durating New entrance from Knockcalm Read to excess land Lands to near of ne. 67 Blans Read, Liseum Dapley and sale of mater vehicles Sto Ballyworty Read, Hisberough Single storey schemation to size and read of building and alternations to devalutions. APPLICATION NO LA05/2019/1078/F LA05/2019/1079/F LA05/2019/1080/F LISBURN AND CASTLEREAGH CITY COUNCIL PUBLIC NOTICE LISBURN AND CASTLEREAGH LOCAL DEVELOPMENT PLAN 2032 PUBLICATION OF DRAFT PLAN STRATEGY So Ballyworty Road, Histosrougn
 atheritähen to sevariant
 atheritähen
 atheritähen to sevariant
 atheritähen
 atheritäh THE PLANNING (LOCAL DEVELOPMENT PLAN) REGULATIONS (NORTHERN IRELAND) 2015 LA05/2019/1081/F In accordance with Regulation 15 of The Planning (Local Development Plan) Regulations (Northern Ireland) 2015 notice is hereby given that Lisburn and Castlereagh City Council is publishing its Local Development Plan 2032 - draft Plan Strategy for a period of public consultation. The statutory consultation period will commence LA05/2019/1082/F 11 Jersey Avenue, Lisburn Demoition of sumsom and o extension to rear of property LAGS/2019/1082/7
 Lads/2019/1082/7
 Lads/2019/1082/7
 Lads/2019/1082/7
 Lads/a at Baimeral Park, Haittevin Road, Maze, Storage canopy
 Lads/2019/1084/7
 Devin Reyal Park Receivance, Gravehill Road,
 LoSs/2019/1084/7
 LoSs/201 on Friday 8 November 2019 and close at 5pm on Friday 10 January 2020. While normally carried out over an week period an additional week is being added to account for the fact that the consultation falls over the Christmas period. Any representations made after the statutory consultation period closes will not be accepted. Availability of the draft Plan Strategy and supporting documents LA05/2015/1085/F 47 Kash Raad, Lizbum Replacement manse and two new 2 storey develops LA05/2015/1083/F 47 Kash Raad, Lizbum Develops, garage and associated alle works (Renewal ef exting, garage and associated alle works (Renewal ef exting garage and associated alle works (Renewal ef exting garage and associated alle works (Renewal ef exting and the permission) LA05/2015/1080/F 71 Cambare Read, Camyault 2 storey alle extinuion Cambare Read, Lizbum Read, Camyault 2 storey alle exting and that floor before workers are stored as areas areas and contacting and that floor before contacting and that floor before The supporting documents including a Sustainability Appraisal incorporating Strategic Environmental Assessment, draft Habitats Regulations Assessment, Section 75 Equality Impact Screening and Rural Needs Impact Assessment and 8 Technical Supplements will be available from the start of the public consultation period on 8 November 2019. . These will also be published on the Council's website at www.lisburncastlereagh.gov.uk/LDP LA05/2019/1091/F 58 Carr Road, Lisburn Garage extension to create games room above. Demolition of existing hipped roof, new gables with raised pitch roof, increased eaves ridge height All documentation will be freely downloadable. Increased series steps height Dennifieren operage construction of new two storey risk extension with garage on gread filter internal near-figuration of layout and new stemmi render to working devaluation Greas house for horticultural products Damage of house type, sensioned under LAOS/2017/0857/F and LAOS/2019/05327/F These documents will be available for inspection between the hours of 9.00am - 5.00pm from Monday to LA05/2019/1092/F & Magheralave Park East, Lisburn Friday at: Planning Unit, Civic Headquarters, Lagan Valley Island, Lisburn, BT27 4RL. LA05/2019/1036/F 175m East of 75 Gransha Read, Dundensield LA05/2019/1039/F Lands between 24 & 30 Carrickneveagh Road, Libbum LA05/2019/1101/F 87 Ballyosan Road, Ballycewan, Beifast How to Respond Representations should be made in writing using one of the following methods: Convert the dwelling into two semi-detached dwellings, existing conservatory demolished and replaced with a single storey extension Via our online consultation portal existing conservativity demiliated and replaced with a single stratey obtained. Variation of condition to 05 of planning approval UAS/2021308/27 under the Planning Act (Narthern Inexa) (2011 Section 54 from "the construction of the desiling heneigy permitted, mixulated the counting of fuscal, previous the intervention of status surregist of Surre 2013 to deminister all inside on thoradistons have been removed and the site nations is accordance with the desils on the approve gistra'. Variated condition to 5 "the existing develop coloured graces on the approved plan 01 status of Status 2015 the deministration complication of the advection, new vehicular access Bord space concretion with the desilting hending participation Storey and a half extension to the southern grace develop and a strate grade of any end of the advection, new vehicular access Bord space concretion with changes to existing find and Storey and a half extension to the southern gable develop and a stratege domains to near and endomains. ding a copy of the response form from our website and emailing it to the Local Development Plan LA05/2019/1102/F 97 Fort Road, Ballylesson, Belfast Team at LDP@lisburncastlereagh.gov.uk or Requesting a copy of our response form to be posted to you or collecting a hard copy from the Planning Unit, Civic Headquarters, Lagan Valley Island, Lisburn, BT27 4RL and returning it to the Local Development Plan team at the same address. Further information on how to respond and how the Council will deal with representations made is available on the Council's website. Public Engagement Events LA05/2019/1104/F LA05/2019/1105/F LA05/2019/1106/F 19 Newtownbreda Road, Belfast 1 Brackenwood Drive, Knockbrucken 4A Cumbertand Park, Dundonsid 39 Crumlin Road, Ballinderry Upper Further to the public meetings held during the 4 week pre-consultation period, the Council is undertaking further ten drop-in sessions where the draft Plan Strategy and associated documents will be availab LAD5/2019/1107/ and planning officials present to respond to any queries. These are as follows:-Date LA05/2019/1108/F Unit 2, Riverside Commercial Centre, Young Street, Lisburn 14 November The Oak Room, Lagan Valley Island, Lisburn, BT27 4RL Session 1 - 2.00pm - 4.00pm Session 2 - 6.00pm - 8.00pm Datification with ancitary trade counter: Progoad dwelling & detacted garage (as per extant planning permission RFI: LASSY000342F) with annealde pasition of new garage, minor internal annealde pasition of new garage, minor internal mew proposed garden backter, larended description) we residential overlevement of 7 noverhouse estimate 2 blocks and associates made and landscape (garanded proposed equipment) of new provinces estimate 2 blocks and associates made and landscape (garanded proposed equipment) of new well and landscape (garanded information - atriange plan nal landscape mangement plan) methods and another than and a dwellings, realignment of Spine Road granted approval under V2008/0000 ML access armagements, car park dwellings, landscapeng and associated approval ander V2008/00000 ML access armagements, car park (garanded approval application under Science 54 of the Proving Act Application under Science 54 of the Proving Act LASSY01510/VCO. Replocement dwelling, which reads -The dwelling shall be stee within the area hatched block of the attached from pumperal discription) **Re-advortisementa** LA05/2018/0364/F Hillsborough Village Centre, 7 Ballynahinch Road, Hillsborough, BT26 6AR Approx 40m NE of 5 Temple Road, Ballinderry Upper, Lisburn 19 November Session 1 – 2.00pm - 4.00pm Session 2 – 6.00pm - 8.00pm Maghaberry Community Centre, Maghaberry Road, Maghaberry, BT67 0JG 27 Novembe Session 1 – 2.00pm - 4.00pm Session 2 – 6.00pm - 8.00pm LA05/2018/0452/F Lands to the rear of 16 School Read, 50 Railway Street, Lisburn, BT28 1XP 4 December Bridge Community Centre, 50 Railway Street, Lisburn Session 1 – 2.00pm - 4.00pm Session 2 – 6.00pm - 8.00pm Lands sumounsing 3 Millmount Read comprising lands motheast of Comber Greenway, east of Millmount Read and 150 metres west and southwest of 60 Greengrav Road, Dundenald Adjacent to 28 Lany Read, Lisbum LA05/2018/0512/F B128 CAP Ballymacash Community Centre, 29 Rathvarna Drive, Lisburn, BT28 2UB Session 1 – 2.00pm - 4.00pm Session 2 – 6.00pm - 8.00pm 11 December LA05/2018/1133/F Please note that any representations received later than 5.00pm on 10th January 2020 will not be considered. Personal Personal Personal Personal Concert Tickets Tele-Post Friends Tele-Post Friends Tele-Post Friends FREE BIBLE COURSE CLEANER WANTED to SACRED HEART OF JESUS In the past i have asked form any for a special favour, (mention if, like) it doer yours and pace, within your father sees it, and then in Hs mettild eyes it will become Yours days, promise publication and revour known to fail J. McK. the RP DON'T BE ALONE ol Me clean home, immediate start, 2-3 hours per week. - Tel. 07815 508838 (no texts) ATTRACTIVE LADY Redind, professional, 62, N/S, genuine, honest and considerate positive outhook, varied interests including out-mespectable, similar Gent mespectable, similar Gent per and a lasting because together, per haps leading to romance and a lasting because the constant con No. 070065 m. Know Your Bible, 89 Retired, Refined, Respectable Gentieman (72) W.L.T.M. lady in age group 60 - 78 years to enjoy the golden years ahead to gether. Please no ties/ Cal Two's Company Dating Prosentable Gent (70) WLTM Lady for friendship / companionship Enjoys drives, TV, GSOH, solvent with car Ards Peninsula / Belitast areas Genuine reples only clease leifast Rd, Bangor BT20 3PW o x3 Seated Tickets For Cher's Here We Go Again Tour 3rd November 2019 SSE Anna Roor Seating, Row 16 2465 for the 3 Tel. 07889 669465 Ladies Special Discou Tel. 07805 321977 broadwaycoo@yahoo.com Discount Concert Tickets THANK YOU CHER - 2 premium tickets for 3rd November in SSE ARENA -, bought for £156 each. Best offer accepted tel. 078 1318 5214 Sacred Heart of Jesus Lady Seeks Lady Pensioner For holidays Box No. 069594 For favour granted. bag gage/commitments, send full details/facts to Box No. 069617 please Box No. 069965 J' ON

DPS Formal Consultation 2nd Local Advertisement – 8th November 2019

		Public Notices Public Notices		ces Public Notices	Public Notices Public Notices
		Mr David Burns			Planning Applications
Lisburn & Castlereagh		Chief Executive	Lisburn & Castlereag City Coun		www.lisburncastlereagh.gov.uk
City Counci		urncastlereagh.gov.uk	www.planningni.gov emailing planning@l	Auk, at the Council Planning Office (Lagan Valley & Isburncastlerwagh.gov.uk, Written comments sho	and drawings are available to view on the Planning Portal Isand, Lisburn, 8127 4RL), by contacting 028 9250 9250 or by Nel be submitted within the next 14 days. Please quale the Ians made, including objections, will be posted on the Planning Porta
OWN AND COUNTRY PL			- APPLICATION NO		PROPOSAL
ISBURN AND CASTLERE	EAGH CITY COUNCIL PUBLIC NOTICE EAGH LOCAL DEVELOPMENT PLAN 20 DEVELOPMENT PLAN) REGULATIONS	132 PUBLICATION OF DRAFT PLAN STRATEGY S (NORTHERN IRELAND) 2015	LA05/2019/1109/F LA05/2019/1111/F	53 Rathvarna Drive, Lisburn 254 Killowen Grange, Lisburn	Extension to curtilage of the existing property Retrospective application for the erection of a domestic garage and new access
		opment Plan) Regulations (Northern Ireland)	LA05/2019/1112/F	Lands adj to and 10m West of 17 Aghalee, Craigavon	Vehicular valeting yard and associated building, store and canopy (retrospective application)
2015 notice is hereby give	en that Lisburn and Castlereagh City C	Council is publishing its Local Development Plan	LA05/2019/1113/F	591 Saintfield Road, Carryduff	Dispersed washroom facilities and relocation of 2 no glamping pods (retrospective)
on Friday 8 November 201	19 and close at 5pm on Friday 10 Jan	he statutory consultation period will commence uary 2020. While normally carried out over an r the fact that the consultation fails over the		591 Saintfield Road, Carryduff 591 Saintfield Road, Carryduff	Retrospective application for the retention of storage land 4 no additional anciliary guest accommodation units (3 no giamping domes, 2 no retrospective) and 1 no giamping hut (retrospective) 1 no biole/shower block (retrospective) and
Christmas period. Any rep	presentations made after the statutory	consultation period closes will not be accepted.	1405	Cost Palatifield David Country	1 no electrical distribution shed (retrospective)
	Plan Strategy and supporting docu		LA05/2019/1116/F	591 Saintfield Road, Carryduff	Revised supporting cable park hub to approved building and use under LA05/2018/0803/F including: store room, plant room provides departing black tolet black light. (All adversariation)
Assessment, draft Habita Impact Assessment and 8	ats Regulations Assessment, Section 7 8 Technical Supplements will be avail	I incorporating Strategic Environmental 75 Equality Impact Screening and Rural Needs lable from the start of the public consultation	LA05/2019/1117/F	150m South West of 5 Hannahstown Road, Stievenadoy, Lisburn	reception, changing block, toilet block, jetty. (All retrispective) sand sperts area adjacent to cable park (proposed) Application under Section 54 of the 2011 Planning Act to vary Candition 4 (for an anaerobic digetion plant relating to the requirement submission of Nutrient Management Plan)
period on 8 November 20 These will also be publick	019. shed on the Council's website at www	lisburnenstlerensb.cov.uk/I.DP		Ad Designations (Marco Define)	approval reference LA05/2015/0716/F
All documentation will be		, nabumbasubragh, gov. up Ebr		C 11 Purdysburn Village, Belfast	Internal refurbishment to include re-wire, re-plumb, new kitchen & bathroom, new WC and further internal works
	available for inspection between the	hours of 9.00am - 5.00pm from Monday to		Approx 165m South East of 97 Fort Road, Belfast	Change of house type for 2 storey dwelling with attic rooms an garage previously approved under LA05/2016/1059/RM
Friday at: Nanaina Unit, Civin Head	dquarters, Lagan Valley Island, Lisburn	PT27 4PI	LA05/2019/1120/F LA05/2019/1121/0	16 Ferndene Gardens, Dundenald 60m North East of and opposite	Dermer window to rear of dwelling Erection of off-site replacement dwelling and garage
low to Respond	nguerrera, Lagan valley island, Lisbarn), DT27 4NL.	LA05/2019/1123/F	122 Ballymacormick Road, Dromore 2 Knockburn Avenue, Lisburn	Roof space conversion to existing two storey dwelling
	be made in writing using one of the fo	Allowing methods:	LA05/2019/1124/F	75 Steps Road, Magheralin 24b Lisburn Street, Hilsborough	Single storey granny flat for supported living to rear of dwellin New roof to internal enclosed countyard
Via our online consultat		and emailing it to the Local Development Plan	LA05/2019/1126/F	Lands between 62 Pond Park Road & rear of	Two storey detached dwelling and garage with associated
Team at LDP@lisburnc		and emailing it to the Local Development Plan		2 Tynedale Park, Lisburn	vehicular access (site 2 of extant outline approval LA05/2016/1265/0)
 Requesting a copy of or 	our response form to be posted to you	or collecting a hard copy from the Planning	LA05/2019/1127/F	Hillsborough Forest Park, Park Street, Hillsborough	Construction of 10 no individual sculptures (with lighting and associated works) or various sizes to form a sculpture trail and
Unit, Civic Headquarter: Plan team at the same		4RL and returning it to the Local Development	LA05/2019/1128/F	33 Earisfort, Moira	all associated site works Single storey rear living room extension
			LA05/2019/1130/F LA05/2019/1134/F	5 Richmond Crescent, Lisburn Lands approximately 265 metres North of	Roof space extension and single storey extension to the rear Product maturation building, dry storage unit, gas storage unit
Further information on ho on the Council's website.		III deal with representations made is available	Linda Long Tiger	Killaney Lodge, 19 Carryduff Road, Lisburn	retaining structure and landscaping associated with hinch distillery (under construction)
Public Engagement Ever				73 Belfast Road, Glenavy	Conversion of pig sheds to 8 dog kennels for small dogs
Further to the public mee	etings held during the 4 week pre-cor	nsuitation period, the Council is undertaking	LA05/2019/1136/0	Road, Lisburn	Erection 1 no dwelling house and garage with associated amenity space and parking
and planning officials pre	esent to respond to any queries. These		LA05/2019/1137/0 LA05/2019/1138/0	6 Edentrillick Hill, Hillsborough	Renewal of planning approval LA05/2017/0710/0 for a proposed dwelling and garage as per PPS 21 CTV8 Farm dwelling and garage
Data 14 November	Value The Oak Room, Lagan Valley	time Session 1 – 2.00pm - 4.00pm	Re-advertisements LA05/2017/1075/F	3 Ballynahinch Road, Hillsborough	Proposed extract ventilation system and new Velux roof window
	Island, Lisburn, BT27 4RL	Session 2 - 6.00pm - 8.00pm	LA05/2018/1265/F	Lands North and West of 19 & 23	to adjacent apartment (amended proposal description) Residential development of 79 units comprising 42 apartments
19 November	Hillsborough Village Centre, 7 Ballynahinch Road, Hillsborough, BT26 6AR	Session 1 – 2.00pm - 4.00pm Session 2 – 6.00pm - 8.00pm	CAUSIZOTETZEOF	Brokerstown Read, Lisburn	3 detached & 34 semi-detached dwellings including parking, landscaping, public open space and associated site works by amendment of planning permission S/2008/0132/F
i e norentedi	• •	Session 1 - 2.00pm - 4.00pm			(proposed development of 371 dwellings comprising of detached, semi-detached, town houses, apartments and
27 November	Maghaberry Community Centre, Maghaberry Road, Maghaberry, BT67 0JG	Session 2 – 6.00pm - 8.00pm	S/2014/0884/F	Land East of Knockmore Road, South of	duplex's) (amended proposal) Proposed new rall halt and park and ride facility (incorporating
	Maghaberry Community Centre, Maghaberry Road, Maghaberry,	Session 2 – 6.00pm - 8.00pm Session 2 – 6.00pm - 8.00pm Session 1 – 2.00pm - 8.00pm	S/2014/0884/F	Land East of Knockmore Road, South of 68-80 Addison Park and no's 8-10 Knockmore Road and North of Flush Park Lisburn	

DPS Pre Consultation 1st Local Advertisement – 4th October 2019

BELFAST TELEGRAPH FRIDAY OCTOBER 4 2019



45

DPS Pre Consultation 2nd Local Advertisement – 11th October 2019

14					FRIDAY OCTO	DBER 11 2019 BEL	FAST TELEGRAPI
CLASSIFI	EDS						
Dublia Nation	Dublia Maliana	Dublic Notices	Dublic Notions	Dublia Nationa	Public Melieco	Dublin Nations	Dublic Nolisso
Public Notices	s Public Notices	Public Notices	Public Notices	Public Notices	Public Notices	Public Notices	Public Notices
		Planning A	pplications			Mr	David Burns
Lisburn &		-					ief Executive
Castlereagh City Council		www.lisbu	rncastlereagh.gov.uk	Lisburn &		Gh	er Executive
city council				Castlereagh			
	g planning applications including plans, maps and , at the Council Planning Office (Lagan Valley Island			City Council	www.lis	burncastlere	eagh.gov.uk
emailing planning@lisbu	mcastlereagh.gov.uk. Written comments should	be submitted within the next 14	days. Please quote the				
	correspondence and note that all representations r		e posted on the Planning Portal.	TOWN AND COUNTRY PLAN			
APPLICATION NO LA05/2019/0994/F	LOCATION 148 Belfast Road, Carryduff	PROPOSAL Single storey extension to a	ide of dwelling and detached		H CITY COUNCIL PUBLIC NOTION TH LOCAL DEVELOPMENT PLA		DRAFT PLAN STRATECY
LA05/2019/0996/F	94 Main Street, Moira	garage for domestic use on	ly nd new 2 storey rear extension		ELOPMENT PLAN) REGULATI		
		Demoition of existing singl	e storey annex to allow for		LISBURN AND CASTLEREAGE	I CITY COUNCIL LOCAL D	EVELOPMENT PLAN
LA05/2019/0999/F	24A Marvvale Road, Moira	new 2 storey rear extension Extension to front and side		2032 – DRAFT PLAN STRAT	EGY		
	55m south of 7 Bog Road, Maze, Lisburn	Dwelling within an existing			ity Council is publishing the	first key document for i	ts new Local
LA05/2019/1001/F	48 Denamore Avenue, Moira 192 Unear Madeurah Read, Comuterf		alterations to existing building	Development Plan 2032 - t The draft Plan Strategy is be	he draft Plan Strategy. ing published 4 weeks in adva	ince of the statutory cone	ultation period
LA05/2019/1002/F LA05/2019/1003/F	102 Upper Mealough Road, Carryduff Land to the west of 7 Knockbracken Road, Belfas	Replacement dwelling and st. Change of house type previ		to provide additional time for	r the public and interested par		
	Land between 3 & 5 Bushfield Road.	LA05/2018/0417/F		strategy document.			
LA05/2019/1004/0	Moira, Lisburn	Site for dwelling and garage (renewal of LA05/2015/000	3/0)	Availability of documents The draft Plan Strategy will be	e publicly available and public	shed on the Council's web	seite from
LA05/2019/1005/0	Land between 1 & 3 Bushfield Road, Moira, Lisburn	Site for dwelling and garage (renewal of LADS/2017/055		Friday 11 October 2019.			
LA05/2019/1006/0	Land fronting existing lane between 83 & 89/99a Halthern Board Lichurg	Site for dwelling and garage	e (renewal of permission	The supporting documents in Assessment, draft Vahilate	ncluding a Sustainability Appra Regulations Assessment, Section	isal incorporating Strateg	ic Environmental ection and
LA05/2019/1007/F	89/89a Halftown Road, Lisburn 9 Royal Oeks, Belfast	granted under LA05/2016/1 Ground floor extension to re			ent and 8 Technical Suppleme		
LA05/2019/1008/F	52A Laverys Bridge Road, Moira	New vehicular access	-		sultation period on 8 Novembe		
LA05/2019/1009/F	Unit F7, Inspire Business Park, Dundonald	Change of use from class B Martial Arts Training Facility	4: storage or distribution to a	All documentation will be fre	on the Council's website at w elv downloadable.	ww.lisburncastiereagn.	gov.uk/LDP
LA05/2019/1011/F	8 Scroggy Road, Upper Ballinderry, Glenavy, Lisbur	 Redevelopment of mechani parking for vintage vehicles 			allable for inspection between		
LA05/2019/1012/F	112m WSW of 320 Comber Road, Lisburn	Domestic stables and sand		The statutory consultation	ning Unit, Civic Headquarters, La	gan valley Island, Lisburn, b	1127 4INL
LA05/2019/1013/F	46m west of 46 Moniough Road, Ballyknockan, Ballypowan	Provision of a new private a	ccess lane		period ariod will start on Friday 8 Nov	ember 2019 and end on F	riday 10 January 2020
LA05/2019/1014/0	25B Ballinderry Read, Aghalee	Construction of a new two	forey dwelling and an	at 5.00pm. While normally ca	arried out over an 8 week perio	od an additional week is b	being added to account
LA05/2019/1018/F	Site to south of 8 Gransha Road, Belfast	associated new access New two storey private dwe	eling		tion falls over the Christmas p o the statutory consultation. A		
LA05/2019/1019/RM	11 Gulf Road, Hillsborough	Replacement detached dwe	iling and replacement	consultation period is closed			
LA05/2019/1020/F	21 Carricknadarriff Road, Hillsborough	outbuilding (for garage, sto 2 storey garage to rear of e		Public Engagement Events As part of its consultation on	the draft Plan Strategy, the C	ouncil is undertaking a nu	mber of public
LA05/2019/1021/0	Lands between 32 & 34 Station Road, Upper Ballinderry, Lisburn	Site for new dwelling and g	arage	engagement events in the fo	ur weeks following the publics	ation of the draft strategy	and during the
	9 Myrtledene Road, Belfast	Single storey rear extension	and increase of boundary fence	statutory consultation period	as outlined below.		
Re-advertisements LA05/2018/0080/F	Land approximately 175 metres south west of	Eraction of free cappa pould	where with 2 on feed bios	Public Meetings		_	
196022010000001	6 Tullyrusk Road, Knockcaim, Dundrod, Crumii	in washing collection tank, stu littler storage shed and asso	indby generator building,	Date 24	Venue The Minor Hall,	Time Session 1 – 2.00pm - 4	1.00pm
		contain 16,000 free range of		Öctober	The Enler Centre,	Session 2 - 6.00pm - 8	8.00pm
LA05/2018/0164/F	107-109 Antrim Road, Lisburn	information received) Demolition of 2 No. existing	dwellings and provision of 9		9 Craigleith Drive, Dundonald, BT16 20P		
			opment including associated	6	Mezzanine Room,	Session 1 - 2.00pm - 4	1.00pm
LA05/2019/0566/F	57 Ballycean Read, Belfast	Alterations to existing dwelling	ig to include infill single storey	November	Lough Moss Leisure Centre, Hillsborough Road,	Session 2 - 6.00pm - 8	s.uopm
		extension to existing garage front and rear of main dwelling	ng house with single storey		Carryduff, BT8 8HR	Courier 1 0.00cm	
		extensions and terrace to re- include 1.5m entrance wall v	with sliding gate and 1.5m	14 November	The Oak Room, Lagan Valley Island,	Session 1 – 2.00pm - 4 Session 2 – 6.00pm - 8	8.00pm
		front boundary fence and he dwelling to be thermally upg	raded and externally clod in	10	Lisburn, BT27 4RL	_	
		timber or render (amended d	escription)	19 November	Hillsborough Village Centre, 7 Ballynahinch Road,	Session 1 – 2.00pm - 4 Session 2 – 6.00pm - 8	
Dorsonal	Parsonal	ele-Post Friends	Tutodog		Hillsborough, BT26 6AR		-
Personal			Tutoring	27 November	Maghaberry Community Centre, Maghaberry Road,	Session 1 – 2.00pm - 4 Session 2 – 6.00pm - 8	1.00pm 8.00pm
Grave For Sale	C	le 60°s, Own house & ar. Enjoys travel, eating	Dysiexia Specialist Dysiekia diagnostic Assessments		Maghaberry, Craigavon, BT67 OJG		
Roselawn Cemeter	CLEANER WANTED to 0	n. Looking for Female	Specialised Iteracy tutoring. Tol. 07845706530	4	Bridge Community	Session 1 - 2.00pm - 4	
Tel. 07590 6871 55	week Tel. 07815 _ o	rith similar positive utlock k No. 068604	dysiexiani@hotmail.com	December	Centre, 50 Railway Street, Lisburn, BT28 1XP	Session 2 - 6.00pm - 8	8.00pm
Tel. 07590 687155	o construction of the second	OF. GENT 58 yrs, rigle, WLTM lady late		11	Ballymacash Community Centre,	Session 1 - 2.00pm - 4	
Personal Servic	ces Personal Services	os early 60's for utings, music etc for		December	29 Rathvarna Drive, Lisburn, BT28 2UB	Session 2 – 6.00pm - 8	s.uupm
	fr fr	riendship possibly ading to romance.	Tutoring	If you require further inform	nation you may wish to email	us at LDP@lisburncas	tiereagh.gov.uk or by
	BANKRUPTCY?	k No. 066980		telephone on 028 9250 925	50.		,
	b	URA - It's been a while ut it was a sunderstanding. /ould_love to hear from	PHYSICS AND MATHS TUITION up to GCSE, AS and A2-Level. Tel		Date Comer		
		ould love to hear from ou, David. Box No.	AS and A2-Level. Tel 02890644549	Home Help	Pets Corner	Antiques, Art	Antiques, Art
	E IT ALL!	ou, David. Box No. 68397		Lady to look after elderly lady (who enjoys getting			
LOSI	CIIALL: II-		Businesses for Sale	and fund only a formid	A REAL PROPERTY AND INCOMENTS	ULSTER	1
	Falk to us!	Tutoring	Duaniesaes for Ouro	a non care capacity.	A YAK MARKEN AND	WATERCOLOUR	1
т		Tutoring		out) in her own home in a non care capacity. Mob. 075 13826362	10 A.	SOCIETY EXHIBITION	
T Strict	Talk to us!	Tutoring	Café/Bistro Business for	Pets Corner	and the second second	SociETY EXHIBITION Sea Holly Gallery Above the Harp Bar	Gold, Silver items, clock watches, paintings,
T Strict Confid	Falk to us! Ity Private and dential Service.	O AND NUTRITION TUTOR - A wel Food and Natifion Ion/Forme Economics budg r more dealers - Tel 07070		Pets Corner	RHODESIAN RIDGEBACK Pups for sale, vel chacked, chops of a fist velocities	Society EXHIBITION Sea Holly Gallery	i BUY ALL ANTIQUES Gold, Silver items, clock watches, paintings, furriture, military medals militaria, coins, gold jewellery, top prices pair

Appendix 12: DPS Public Notice in Belfast Gazette

DPS Formal Consultation Belfast Gazette Public Notice – 8th November 2019



OFFICIAL PUBLIC RECORD

Notice details

Town and Country Planning

Type: Planning

> Town and Country Planning Publication date: 8 November 2019, 12:00 Edition: The Belfast Gazette Notice ID: 3422198 Notice code: 1601

LISBURN AND CASTLEREAGH CITY COUNCIL TOWN AND COUNTRY PLANNING LISBURN AND CASTLEREAGH CITY COUNCIL PUBLIC NOTICE LISBURN AND CASTLEREAGH LOCAL DEVELOPMENT PLAN 2032 PUBLICATION OF DRAFT PLAN STRATEGY THE PLANNING (LOCAL DEVELOPMENT PLAN) REGULATIONS (NORTHERN IRELAND) 2015

In accordance with Regulation 15 of The Planning (Local Development Plan) Regulations (Northern Ireland) 2015 notice is hereby given that Lisburn and Castlereagh City Council is publishing its Local Development Plan 2032 – draft Plan Strategy for a period of public consultation. The statutory consultation period will commence on Friday 8 November 2019 and close at 5pm on Friday 10 January 2020. While normally carried out over an 8 week period an additional week is being added to account for the fact that the consultation falls over the Christmas period. Any representations made after the statutory consultation period closes will not be accepted.

Availability of the draft Plan Strategy and supporting documents The supporting documents including a Sustainability Appraisal incorporating Strategic Environmental Assessment, draft Habitats Regulations Assessment, Section 75 Equality Impact Screening and Rural Needs Impact Assessment and 8 Technical Supplements will be available from the start of the public consultation period on 8 November 2019.

These will also be published on the Council's website at www.lisburncastlereagh.gov.uk/LDP

All documentation will be freely downloadable.

These documents will be available for inspection between the hours of 9.00am - 5.00pm from Monday to Friday at:

Planning Unit, Civic Headquarters, Lagan Valley Island, Lisburn, BT27 4RL.

How to Respond

Representations should be made in writing using one of the following methods:

Via our online consultation portal

· Downloading a copy of the response form from our website and emailing it to the Local Development Plan Team at LDP@lisburncastlereagh.gov.uk or

 Requesting a copy of our response form to be posted to you or collecting a hard copy from the Planning Unit, Civic Headquarters, Lagan Valley Island, Lisburn, BT27 4RL and returning it to the Local Development Plan team at the same address.

Further information on how to respond and how the Council will deal with representations made is available on the Council's website.

Public Engagement Events Further to the public meetings held during the 4 week preconsultation period, the Council is undertaking a further ten drop-in sessions where the draft Plan Strategy and associated documents will be available and planning officials present to respond to any queries. These are as follows:-

Date	Venue	Time
14 November	The Oak Room, Lagan Valley Island, Lisburn, BT27 4RL	Session 1 – 2.00pm - 4.00pm
		Session 2 – 6.00pm - 8.00pm
19 November	Hillsborough Village Centre, 7	Session 1 – 2.00pm - 4.00pm
	Ballynahinch Road, Hillsborough, BT26 6AR	Session 2 – 6.00pm - 8.00pm
27 November	Maghaberry Community Centre,	Session 1 – 2.00pm - 4.00pm
	Maghaberry Road, Maghaberry, BT67 0JG	Session 2 – 6.00pm - 8.00pm

4 December	Bridge Community Centre, 50 Railway Street, Lisburn, BT28 1XP	Session 1 – 2.00pm - 4.00pm Session 2 – 6.00pm - 8.00pm
11 December	Ballymacash Community Centre, 29 Rathvarna Drive, Lisburn, BT28 2UB	Session 1 – 2.00pm - 4.00pm Session 2 – 6.00pm - 8.00pm

If you require further information you may wish to email us at LDP@lisburncastlereagh.gov.uk or by telephone on 028 9250 9250. Please note that any representations received later than 5.00pm on 10th January 2020 will not be considered. Mr David Burns Chief Executive www.lisburncastlereagh.gov.uk

DPS Pre Consultation Belfast Gazette Public Notice – 11th October 2019



Notice details

Town and Country Planning

Type:

Planning > Town and Country Planning Publication date: 11 October 2019, 12:00 Edition: The Belfast Gazette Notice ID: 3399082 Notice code: 1601

LISBURN AND CASTLEREAGH CITY COUNCIL

TOWN AND COUNTRY PLANNING

LISBURN AND CASTLEREAGH CITY COUNCIL PUBLIC NOTICE LISBURN AND CASTLEREAGH LOCAL DEVELOPMENT PLAN 2032 PUBLICATION OF DRAFT PLAN STRATEGY

THE PLANNING (LOCAL DEVELOPMENT PLAN) REGULATIONS (NORTHERN IRELAND) 2015

ADVANCE PUBLICATION OF LISBURN AND CASTLEREAGH CITY COUNCIL LOCAL DEVELOPMENT PLAN 2032 - DRAFT PLAN STRATEGY

Lisburn and Castlereagh City Council is publishing the first key document for its new Local Development Plan 2032 – the draft Plan Strategy.

The draft Plan Strategy is being published 4 weeks in advance of the statutory consultation period to provide additional time for the public and interested parties to consider the detail of the draft plan strategy document.

Availability of documents

The draft Plan Strategy will be publicly available and published on the Council's website from Friday 11 October 2019.

The supporting documents including a Sustainability Appraisal incorporating Strategic Environmental Assessment, draft Habitats Regulations Assessment, Section 75 Equality Impact Screening and Rural Needs Impact Assessment and 8 Technical Supplements will only be publicly available from the start of the statutory consultation period on 8 November 2019.

These will also be published on the Council's website at www.lisburncastlereagh.gov.uk/LDP

All documentation will be freely downloadable.

These documents will be available for inspection between the hours of 9.00 am – 5.00 pm, from Monday to Friday, at: Planning Unit, Civic Headquarters, Lagan Valley Island, Lisburn, BT27 4RL

The statutory consultation period

The statutory consultation period will start on Friday 8 November 2019 and end on Friday 10 January 2020 at 5.00pm. While normally carried out over an 8 week period an additional week is being added to account for the fact that the consultation falls over the Christmas period. Another public notice will follow to provide further information relating to the statutory consultation. Any representations made after the statutory consultation period is closed will not be accepted. **Public Engagement Events**

As part of its consultation on the draft Plan Strategy, the Council is undertaking a number of public engagement events in the four weeks following the publication of the draft strategy and during the statutory consultation period as outlined below.

Public Meetings		
Date	Venue	Time
24 October	The Minor Hall,	Session 1 – 2.00pm -
	The Enler Centre,	4.00pm
	9 Craigleith Drive,	Session 2 – 6.00pm -
	Dundonald, BT16 2QP	8.00pm
6 November	Mezzanine Room,	Session 1 – 2.00pm -
	Lough Moss Leisure	4.00pm
	Centre, Hillsborough	Session 2 – 6.00pm -
	Road,	8.00pm
	Carryduff, BT8 8HR	
14 November	The Oak Room,	Session 1 – 2.00pm -
	Lagan Valley Island,	4.00pm
	Lisburn, BT27 4RL	Session 2 – 6.00pm - 8.00pm
19 November	Hillsborough Village	Session 1 – 2.00pm -
	Centre,	4.00pm
	7 Ballynahinch	Session 2 – 6.00pm -

	Road, Hillsborough, BT26 6AR	8.00pm
27 November	Maghaberry Community Centre, Maghaberry Road, Maghaberry, Craigavon, BT67 0JG	Session 1 – 2.00pm - 4.00pm Session 2 – 6.00pm - 8.00pm
4 December	Bridge Community Centre, 50 Railway Street, Lisburn, BT28 1XP	Session 1 – 2.00pm - 4.00pm Session 2 – 6.00pm -
11 December	Ballymacash Community Centre, 29 Rathvarna Drive, Lisburn, BT28 2UB	8.00pm Session 1 – 2.00pm - 4.00pm Session 2 – 6.00pm - 8.00pm

If you require further information you may wish to email us at LDP@lisburncastlereagh.gov.uk or by telephone on 028 9250 9250. Mr David Burns Chief Executive www.lisburncastlereagh.gov.uk

Appendix 13: DPS Documents Available on Council's Website



Lisburn & Castlereagh City Council has published its draft Plan Strategy, the first stage of the new Local Development Plan 2032, for public consultation.

The Plan Strategy for Lisburn & Castlereagh City Council is the first document in a two-stage process, the second being the Local Policies Plan. Together these will constitute the council's new Local Development Plan.

The draft Plan Strategy provides the strategic direction for the council area over a 15 year period, which will be reviewed following adoption of the Local Policies Plan. The draft Plan Strategy aims to promote and deliver sustainable development by improving the overall quality of life and wellbeing across the entire council district up to 2032.

Contained within this draft plan strategy are Strategic Policies underpinned by a suite of Operational Policies which are the means of securing appropriate high quality development meeting both the needs of residents and the council. The Plan Strategy is based on six objectives which will help shape the council area over the Plan period.

Copies of the draft Plan Strategy and supporting documents are available to view and download from the links below and are available in different formats upon request.

Part 1 Plan Strategy

Part 2 Operational Policies

Supplementary Planning Guidance

Our online map viewer can be accessed on our ArcGIS page

A Summary Document of the draft Plan Strategy is also available to view and download.

Public Notice

Local Advertisement

Accompanying Assessments & Technical Supplements

The following Assessments to the draft Plan Strategy will be available to view and download from Friday 8th November 2019 in line with the commencement of the formal 9 week public consultation period.

- Sustainability Appraisal of the Draft Plan Strategy (incorporating Strategic Environmental Assessment) Sustainability Appraisal Report
- Sustainability Appraisal of the Draft Plan Strategy (incorporating Strategic Environmental Assessment) Non-technical Summary
- · Sustainability Appraisal of the Draft Plan Strategy (incorporating Strategic Environmental Assessment) Scoping Report
- · Draft Habitats Regulations Assessment Report of the Draft Plan Strategy
- The Draft Equality (Section 75) Screening Report of the Draft Plan Strategy
- · The Rural Needs Impact Assessment of the Draft Plan Strategy

Representations to the Sustainability Appraisal, Draft Equality (Section 75) Screening Report/Draft Rural Needs Impact Assessment can be made in the following ways:

- · Online complete the relevant surveys by clicking here
- · Email email us the appropriate form below to LDP@lisburncastlereagh.gov.uk
- In writing Local Development Plan Team, Civic Headquarters, Lagan Valley Island, Lisburn, BT27 4RL

Equality Impact Screening Report Representation Form

Habitats Regulations Assessment Report Representation Form

Rural Needs Impact Assessment Representation Form

Sustainability Appraisal incorprating Strategic Environmental Assessment Representation Form

A range of Technical Supplements have also been produced which provide the evidence base to the draft Plan Strategy which will be available to view and download from Friday 8th November 2019 in line with the commencement of the formal 9 week public consultation period.

Technical Supplement 1 - Housing Growth Study

Technical Supplement 2 - Urban Capacity Study

Technical Supplement 3 - Employment Land Review

Technical Supplement 4 - Office Capacity Study

Technical Supplement 5 - Retail Capacity Study

Technical Supplement 6 - Countryside Assessment

Technical Supplement 7 - Open Space, Sport and Outdoor Recreation

Technical Supplement 8 - Local Transport Study

Appendix 14: PAC Response to LDP Timetable

Initial Timetable - June 2016



Lagan Valley Island

Park House 87/91 Great Victoria Street Belfast BT2 7AG

Phone: (028) 9024 4710 (switchboard)

Email: info@pacni.gov.uk

Website: www.pacni.gov.uk

Your Reference: Our Reference:

Date: 14 June 2016

Island Civic Centre, The Island LISBURN Co Antrim BT27 4RL

Ms Barbara Elliott (by e-mail) Local Planning Office

Dear Ms Elliott

RE: LISBURN AND CASTLEREAGH CITY COUNCIL LOCAL DEVELOPMENT PLAN DRAFT TIMETABLE

I refer to your letter dated 9 June 2016 enclosing the draft timetable for the above Plan.

I can confirm that the Commission does not anticipate a difficulty in providing resources to conduct the Independent Examinations in accordance with the timescales set out in the timetable provided.

I would appreciate confirmation of the final timetable once agreed with the Department. I would also ask you to notify me of any changes to the timetable during the course of plan preparation which would impact on the timing of the Examination.

Yours sincerely

ELAINE KINGHAN Chief Commissioner



sq:M-EK-036

Timetable Revision 1 (November 2018)



Ms Lois Jackson Lisburn and Castlereagh City Council Civic Headquarters Lagan Valley Island Lisburn

Park House 87/91 Great Victoria Street Belfast BT2 7AG

Phone: 028 9024 4710 (switchboard)

Email: info@pacni.gov.uk

Website: www.pacni.gov.uk

Our Ref: L&C LDP

Date: 15 November 2018

Lisburn & Castlereagh City Council Area Planning Office RECEIVED

1 9 NOV 2018

BY EMAIL

Dear Lois

RE: LISBURN AND CASTLEREAGH - LOCAL DEVELOPMENT PLAN File No

I refer to the letter dated 9 November enclosing a draft amended timetable for the above Local Development Plan and our subsequent telephone conversation which confirmed the use of calendar year quarters as opposed to financial year quarters within the document.

I greatly appreciate that the Council are keeping us up to date in respect of proposed changes and I will incorporate the proposed amendment into our business planning. I would be grateful if you could confirm the timetable once you have agreed it with the Department and that you notify me of any changes to the timetable during the course of the plan preparation which would impact on anticipated timings.

Yours sincerely

Andrea Kells Chief Commissioner

Timetable Revision 2 (December 2020)



Mr Conor Hughes Lisburn and Castlereagh City Council Civic Headquarters Lagan Valley Island Lisburn BT27 4RL Park House 87/91 Great Victoria Street Belfast BT2 7AG

Phone: 028 9024 4710 (switchboard)

Email: info@pacni.gov.uk

Website: www.pacni.gov.uk

Our Ref: L&C LDP

Date: 4 December 2020

BY EMAIL

Dear Conor

RE: LISBURN AND CASTLEREAGH - LOCAL DEVELOPMENT PLAN

I refer to the letter dated 3 December 2020 enclosing a draft amended timescale for the above Local Development Plan and a subsequent email with your office which confirmed the use of calendar year guarters within the timeline.

I greatly appreciate that the Council are keeping us up to date in respect of proposed changes and I will incorporate the proposed amendment into our business planning. I would ask you to note that restrictions relating to the COVID-19 pandemic may impact on how we progress with the independent examination. At present we may need to plan on holding the oral hearing sessions virtually or in person with social distancing in place. Our experience to date indicates that this is likely to affect programming and extend the time required for the hearing stage of the independent examination. I would be grateful if you could confirm the timetable once you have agreed it with the Department and that you notify me of any changes to the timetable during the course of the plan preparation which would impact on anticipated timings.

Yours sincerely

Andrea Kells Chief Commissioner

Appendix 15: LDP Timetable Public Notice

Initial Timetable - 1st Advertisement (19th August 2016)

CLASSIFIE	DS					FRIDAY AUGUST 19 2016 BE	LFAST TELEGR
Public Notices	Public Notices	Public Notices	Public Notices	Public No	lices Public No	Nices Public Natices	Northern Irel
and tak	an anti-indiana functi	FIRMUS ENER	GY (SUPPLY) LTD	LOCA	DEVELOPMONT PLAN TIMETLARIE	1000	
LBN	ng natural gas furth	C F	ICE OF	Sector 7 II to Payzage alteration for the property	ka del 2011 majore o Curral la projet, end la Alt del 2011 majore o Curral la projet, end la Alt initiation d'Ito Curral Space (posse)		
	nus			Double Jane 2015, Later Pay Stretable, which we	a. & Californigh Die Court 2 spreed to Local on bergande approved to the Department to contacts with Properties that the Perception	Lisburn &	62
	anerav		TION FOR A	Links white the '11	7	Charles and the second second	
`	Grigy	GAS SUPPL	IER LICENCE	Lintern & Casherwark (M) Dreatible is possible for	Charled Premise gives notice that the Cased Dem with Interaction during resmal critica leaves at	Castlereagh	
holas u herdy prot Bul Broas an artistation in Ri hered par supply lic	ngy Caugeys Limited Ran applied for an	11 When a finding of 22% of some of the	stars provide 2 of all application trees	Laters & California Ch.	Churcl Planny Unit,	City Counci	Coasta
Tel none of the applicance		By a body conjunction of the partnership on a a Blade of body test with an unflegal aut	en anecosystemi association carryinger en la prait, the namecia and addresses;	Conc International Concentration			Escape
Brown arways diverses (London 2 Address of the spectra bits or, in the	case of a beely corporate, the regularies of	of the belowing of such shares physics characteristic the sumper of physics hop-upoint number of shares of the co	provided spectrying in each case the	Close of the second state	the site of second of the s	eff) website at www.telcarcastlewayth.gov.ck.Acces.com	CONCEPTION AND
presided office formal analogy Supplet Linebook 35 Graph St. Indeans		Privatus Emiliatin destructurations un 25 Grand St. Neines, Landon, England 3	Million and Person	and to obtained by writing	to be more those of a many being the	Allow California (Constraints)	Enjoy Superio Double Report E
London, Empanel. (1234 647-05368		fernus energy (Distribution) Landes ou Disponys Landes in the form of 1 borns	ng 100% at staves of terms address	full dynamic of the Indone	PLANNING APPL	LICATIONS	and the second se
3 White the approach is a partnership conjuncted the many and address a	i en ell'en pierté venture (athan in an a same- l sath party concerned	12 Deters of any Roscott uses the Decar	or the Exercision descent second factors	Portal write preminipal. 6000 200 7630 or by ret	enville, all the Council Planning Office Su white planning@biblamcasileneeph per ut	rupo and deterrings are available in view of the Planning Agen Velley Indexet, Lalawak, \$727 49kJ, by carriaceing In Wetlan converse allocals for automated writes the next ance and astiv that all representations analy, including	Thrones them
Hiz Applicable	unter al Bis paratet et paratets la selues	the try the approximities the far as is from	ef increased ally an informated to be applied on the specific and by an yapanton where to	atjechare, vill be porte	he application surdew in any consepond I on the Planning Partyl.	inco and role-that all representations made, including	Afternoon Te
Controlyteldence in languages concar Power HcClanagham	nang the approximation attende to detected	a minimal person in makeurs in the apple Ten Territo Gae Separty Leaster multi by	THAS DEAP OUTLINETO	APPLICATION NO	LOCATION	PROPOSAL	Frem £75pj
New analysis of the second state of the second	Antron, Billet A.2	Nation Read Decisity Supply Like UNITO		U05291608251.85	Hiteborough Cattle Exists The Spam Hiteborough	 New marker and setate factories including restoration of evolution states and before 	Telephone
The particular has at formulation	en see and service and service and se	Can Conveyore Rearch have by RIVAL The Meet Can Conveyority Rearch and RICE MER. TRONG LANCED - Converses	WHEN BY THINKS DRUGT			P. New make and solate facilities including restoration of 4-entrop states part and technic perform to reduce topper solate yand, towar and make facilities welled gardes, schema spectrag here bert parties, and facilitate out wellen.	028 2858 100
of these leases of termine granted to	eperative on Units tacality or an extensions of any fee applicant of the tank of the scontration	13 Controling and statement to the sector				Carmin hald decime from Developer to the	hastingshotels.
POUR Link to the Medi Workers	Lanarced Consume Section) Gain Trapping Licence in-	The applicant or where the applicant of targeting, when indicate her or her costs	a company a sense officer of the	LAP5:2016/08:307	26 Highgrove, Reveniet, Labure	bullarings, Mose week, Carterington (Cartering) mithathepe and year this walk. Simple efforty rise entenance to dwalking	
Details of any of whomes appears application to the converted part too	on la selach ite applicant webes the In Tj	to appeared to prove approved and	HOVER'S STATE TOLETING DATE: IN FORMER SPECIFIC STATE OF THE IS CONTINUE OF	CA053916/0131#	Hillsborskiph Earth Estate. The Source Hillsborskiph	New whether and autistic for littles and conferences of	HANTINGS
Include the end of the second		Provided it william (peoply/art-of The real	This content provided that he reason			Millin's pertains and proceed works at the opper fibble york lines' also status facilities, welled perfers, estates fiberbing less, test perfers, upper	
Tati liciplier 2016.	whether the spok of an and it is being	The applicant of a duly saturative and	the state of the state of the state of the state			dresses, and rollings, margane base, corringe drus, Presse's chartent lexiting, Most wall,	Furnityre
company, private tended company of	WYFTHER THE REDALAND IS & PUBLIC BINASH WYFTHER COMPANY, 4Day bedy corporate NYY 1996 Water or other write; can in the ball	in the extendation provided in that appli- the two approaching and provided any o	calion is fluit, inclusive and compute Internation in regulations in	L493-7016-06320	Scion Mill of FLA White Mountain Roa Lieburg	C. Replacement develop with new access tangenty in Sevenesis Read, diversity of 525 (3.02350)	
Cam performents of the legal statute. Provide Landed Company	ton and appear is durin 4.45 (349 M ge PM)	property or making the application at the applicant is not even of any app	Action to place if a Neurlation,	L4052018/0611F	19 Tower Lane, Hidsoursupt Real Moneystage.	 Sheet for agricultural machinery, teed and materials 	
If the ampletant at to story purpose to			Wants by analogous process of Wants process has been processing.	LA257016/0834/0	27 Beck Rood, Drambo	Densities of extelling-texas, extentionage teams & sheets'stance and toold 1 no explorement dwelling and a 20d dwelling groupse & landscaping	
te Presenante en la serie de la la England and Males		10 The applicant is acting to a proceed- opert for any underland person and the Is action as barber in considering the ac-	n the Kance application and fold as an Intelligent the supressity anthercepture	4457918/96377	8 Gebrana Rose, Garvery		
25 F Rookcalme, its reportation mana CS309/108		OF THE MORE AND INCOMES THE ADDRESS	and a link in the second se			dwitting, moluting duralitating evening detected particle, and enabled of replacement sccale. No	PARTY AND ADDRESS TO ADDRESS
Dructor or BM Trai manimo al Arboh	carient Directors (including) and shacow 1923 of the 1948 Oxford oc. shorts	Archine distribution systems population and or an UNE Funding operators data backwards intervent locarca	t b constit with the conditional the	LASS-2016 (MARS	19 Stoneylord Road, Laburh	enteling-burgelow Surger storing extendeux to over al develops	Sale See there, are a mail excellent condition, burganity \$10 starting Tell 254712
Appropriate (Fe Diversionless of the Michael Claffron - Jacquis Ray Paul Michael Maas - Prise Joint	13. MT	() he applicate superstants that because	NOT IN FREEMONY MAKING A TANK	U40-2010/0642.5M	S-te edencert to 230 Sainthoot Road Fullmunt, Sainyskitt, Bartust	I. Dwetting & garage/ starp	250712
Directors C/3		Provingerie, or maintending stationaux, or p The grant of the locate being refused, or under Article Hill of the Order	street read a crance presenter.	LA05/2016/06137	I The 444 Datementer, Daneary	n. Replazament develorg	3/3/3 eache m very pred bon cost E1820 Asy i stat 540 in ans wil bay ene 0/7/1 905385
23-Brati SI, Holana, Landon, Engany Andress Alexander Brogery Bull Michael Patrick Learnery South		Michael Pottol: Gerrari Soct. Meneging 11 In the activitie	Dividiar	1,485/016/2544:0	10 makes werd of 17a Hillinde Road Automaterica		910 07711 905540
Division C/O	National Print Artists, ST 41 4LZ	"the 1926 Act" maps the Congorise Ac "server office" maps the Cherman, cla	4 2008";	LARS/2015/06457	Life 48 80x MV at 2 Gathurey Road Ballinderry Ispee, Labors	Substitution of planning permission for dealers and parage (\$720-4/0738-0 and \$72007/4544.566	LEATHER ADMONAGE Strate estation parts DOL - Tak 07713 2418
Deryt kning King The Mill Heater All Lane, Lawrence We	Suff-of West Midwale, Bild Seld	increasing of the applicant finite p	A REAL PROPERTY OF DECIMA	LANCOH MALE		Anthening press company of CATEAge 2 no pres companye and parages in contenence with PPS21 ET1E	
The parks, address and blephana A added erivica or any relicas or pro-	andour of a person of persons audioarced so essees reducted to be personal on the applicant	An apple state in 'connected' is one get made by the same state in a state of the	and card values are at any of the	LAS/305-060-F	25 Jublio Avenue, Laborn 10 Teres Road, Laborn	Test strange a characteristic space of smathers	Gardening
Anderher Messander Gregory Bull CID		Accesses saved in the influent of these site in the decrease appendix is a stand to t	or applications want and in the practical	645781458130	Ageort is 41 Ballylant Read	Netr terrige actionator, badroors extension and construction of new single garage	BARK MULDE - Bage 1 1954a Fedda hom y Rpanal allow on tea make row 220 D. Fee Hard & Ballwood Dat Anatages, 7, 0028 [9004 www.mlangs.com
Innut-mergy Al-Al Fargeoins the Albeek Road Antine, 8311-822		Allolar y References to granes.		LA1512014-0058.1			Hald & Bollwood Day
Hickey 1129 of the 2008 Art2 of the	r felding company (urbit top America) of applicant and the name and replicand or	the matrix is all states of any states to be related to an instruction of the states	their no adverse countral, and the register to	LA05/2016/2001/F	Battart 154 Millioritugh Road, Distances	. Englis Herry estension la ruar to align garden room with conversion of bisement to TV room. Sul-Itemps and porch arlieveaux	www.miarga.aaa
THE FOOT AND IN ANY PARTY (HERE) THE FOOT ANY OF THE POPULATION AND AND AND AND AND AND AND AND AND AN	and in-can be remained in sectors 1182 m.	Harsen The copilial all the applicant, And It is relation to an Hold Card articles	fall art-to internate .	6465/2016/00521F	(Peters Ring station and Gel 3 No 204 DM Dunckmark Road, Dunklerak, Bettack	Petropoctive application for extension of class 1 initial-and	Music Shop
05308108 a jumat by:		Receiving any synamic in must be policies of the applicant, if		LAIS/1016/0658F LAIS/2016/0658F	235 Ballyterinch Road, Liabant Lande all 2 and 2A Ibain Lane, Labors	Pat foor sciencion over lidghers Change of Noule type substances of detached	-
PRIME CHERCY DELTURING		(it provide that to be addreaded to control of applicable in the pract of a working of Matery	a is the detrie of independing the		4729-25A	dwalling komment as part of larger forward development (5/2015/2100/F) with 2 no ample shorry sens-childcheil (kellings	
a evened by: NELA LINENCY CHITERPRESES LINE 668:36173	150	"Meland perior" insure. 19 m melan ^{ta} an ROPANY ang Alati at	the second s			were started the grades	7 and
t Benetite		sectors () at all the 2006 days "the server	a to become a l'annual of a	<u> </u>		Bicyclas	Etres 1
NEXA ENERGY ASSOCIATES LINES DISTRICT		naterial of the second state of the second s	MArt and		Belfast	Bicycles	VINT, RECORDS WANTED I
All repetives at 23-Greek St. Helens. I If the applicant is netting a body says	this or a noise trade, the same as shit	Shim referen is any applicate through a present of the resolution	with an underlanding or operated	6	City Council	Ladies Racing Bike	Form Hube Plant Barry National Plant Huber Plant Barry Notes July 1965 Co. George Plant Text String States
HOTHIGHT IF DE person of persons refs. Not isochiste	in where effective control of the spectrum	D'Impetitie Carrs Act: 19922 2008 C. 44			I city council	Clevide Bullet racing bia	user - ar - ra prive space
HAN HEARING		* 1992 = 12		Expre	ssion of interest	Elidevision condition	
Antiques, Art	Articles Wanled	Articles Wanted		Caterin	g Franchise in Cit	y J	· ·
Ava 2 Day			Bedrooms	In concerning the large of which the second	ast Crematorium	10, 0/436 282120	
Antiques &	RECORDS	Blythswood Care		Forn exponenced c	is seeking expressions of inte alerors for the provision and		EXPERT SERVICES
Collectors Fair	WANTED	ativitations at \$000		 Matagement of the 	calleing Franchise al City of h Ovnown as Reflections)	Collectors/Habbles	Content Activities
August August Devent Hotel, Newcastle	TOP	quality forviture citizens and betracking		The Franchise is av	E ol qu'lo borreq a rel eldale	yoars. Old Northern Irish	
11.00 Am 6.00 pm.	PRICES	Tel 028 9334 9859		Any interested parti	88 must apply in writing giving party address, telephone nu	Pre-1990 by Private Collector	Flaaring
Admesion E2 Ehidren Free	PAID	Crush No. xR7ag10	PATONS CORNER WARDADER	and emoil address,		Able to transi. Tel. 028 9299	BNC TRANG Professional Bars. extension. To: Daniel on the 100862
lichat valid Beth Blays. Valuebons on the day	CALL ANDY	(athene are	PURTORS CORNER WARDADDE Davier Comprised 227 a 178ums dong carbonal 1270 a 1284 Boyer demonster are remores. Tal ETRO MOTE		All be issued by email KAPD of expressions of intere	GB14 of 07742 619190	
The real deal. buying and salling	67738 297690	Ballirooms	renores Tal 67901 M778:	4pm on Friday 2 Se	ptember 2016	BARGON COLLECTONS A	PROFESSIONAL WOOD P
\$P794 (008) 5028 7421 P7year8que4/ adj.com		Self Billington and and rupe decars Selfroorn and and rupe decars Selfroorn plan shall and a Selfroorn condean - Fac (2791)	Function	Expressions of inter Parks Qualificant, Q	est must be sent to: 1628, Ciry and Neghbourhoo	Maryaldin CollEctions a Militaria Fair, Militaria A Pastaria Fair, Firi Bergor I Trestyterni Discos Babrier Mei 10.00 a.m 3.30 p.m.	PAGPESSIONAL NOOD F members, 75ys- dynamic heint thoping and resard Pac-balle fai (7172-11972)
	Collector Will Buy Avenue Cocke, Welchus.	408.845	Furniture	Services Departmen BT2 80D or by erra	R. 24-26 Advarde Street, Ref.	ast ast	
rticles Wanted	Mittary Mechile, Carel Bane Notes, Selver, Panange, Gold	Pholographic Equip,	INNER TABLE STAT.	parkaquotationsable	Rastony govuk	Sports Goods	Home Services
	and a second second second second		a differ total a strate frage	-		distant to the second to the	
TED BILVER C.stra 1947. El jourd par stolorg. 5 warried Bilver Teasatt, 97977 256916	Jeweller), Top peret paid Tel. (028) soar 2134	BOWENS STUDIO LIGHTS	HANNE TABLE small soud addred with & chass. ET40. Inderway bad small. F15. Brail Brethcass Habagany Billers - 40000 Teb.00., Tal. 17241 details.	-	belfastency gov uk	POR, TapLE - Links if is 27 Data path Sold point later, wetward 2 is table path later, more our next and lapar Laters dust street	BLECTRICALS Extra fig enclosis indulation protein streams indulation all and the second - T-d Cost a 0778 Minor 6/615 804203

Initial Timetable - 2nd Advertisement (26th August 2016)

46				FRIDAY	AUGUST 26 2016 BELFAST TELEGRAPH
CLASSI	FIEDS				
Public Noti	ces Public N	otices Public Notices	Legal Notices	Contracts & Tenders Contracts & Tenders	Contracts & Tenders Contracts & Tenders
	+ Diar	ning Applications	NOTICE OF A MEETING OF CREDITORS Mellon Country Hytel LTD (In Administrative Receivership)	TENDER OPPORTUNITY	TENDER OPPORTUNITY New to view this week
Lisburn &		• • •	COMPARY NUMBER INSISE?6 NOTICE IS HEREBY SIVEN In accordance with Addie SUSI of the Instance Mill Order 2009	All tender opportunities are available to view and can be downloaded under current opportunities at	All tender opportunities are available to view and can be dewnloaded under current opportunities at www.
Castlereag City Counc		www.lisburncastlereagh.gov.uk	notice is hereby given that a meeting of the creditors of the above named company will be	www.esourcingni.bravosolutions.co.uk	esourcingni.bravosolutions.co.uk
preparation and adoptic On 28th June 2016, Lis was suborquintly appr Regulation 8 of the File Lisburn & Castlerreigh I Capitor of the document investibility and a castlerreigh I Capitor of the document	in of the Gouncil's Local Development barn & Costinengh Ghy Council og word by the Department for infrastrin ming (Local Development Plan) Reg Dio Council Pereity gives notice the ring normal affice hours at: Dio Council, Penning Uhic, Chic He I can be also viewed or devenisaties ngwork. A copy can also be alstim in eagl, agvicus or by telephening (DS)	is proper, and keep under meller, a timetable for the en Pain. event Discali Development Plan Threatable which have an 110 August 2015 in according to the halfbook plat 2015. In the Land Development Plan Threatable is available obgaaters, Lapon Volley listed, Laham, 8122 49L ten the Cource's vesters at ten the Cource's vesters at ten the Cource's vesters at ten the Cource's tents at	I had a factor fit the fitness factor blanc. 15-17 Source Have Johnson Hall State State Harpeyes discussion and State State State Admittantian business and State State State Admittantian business and State State I have state State State State State I have state State State State State I have state State State I have state State State State I have state St	T65/5F - Inspection, Maintenance and Repairs of Air Conditioning Units, Heat Recovery Units, Air Handling Units, Chiller Units and to include Cleaning and Supply of Extract Ductwork within Mid and East Antrim Borough Council Buildings. For the period 1 November 2016 to 31 October 2017 Mith the option of possible 2 x 12 months extension periods). Closing date 12 noon Monday 12 September 2016	T66/5F - Review and Refresh Village Renewal Plans for the Midia and East Antrim Area and to guide and progress the Village Renewal Process in the period October 2016 to February 2017. Closing date 12 noon on Mondey 12 September 2016 Mid and East Archim Borough Council does not bind Isef to accept the lower or any Index. Late submissions will not be accepted.
Full details of the follow	PLANNING APP ing planning applications including p	lans, maps and drawings are available to view on the	Intends to be used on this or har behalf. Any could be wishing to receive a copy of war report to be load before the meeting may do	Mid and East Antrim Borough Council does not bind isself to accept the lowest or any tender.	Anne Donaghy, Chief Executive
by contacting 0300 200	7830 or by emailing planning/blisb.	ing Office (Logen Valley Island, Lisburn, BT27 4RL), amonsterength.gov.vk. Written comments should be	so by writing to the undersigned at Saatan CE Victoria Hisso, 15-27 Geocardiar Steel, Belfard, STI 415.	Late submissions will not be accepted.	
	c) H days, mease quote the application roluding objections, will be pasted or	tion number in any correspondence and note that all n the Planning Partial.	Dated: 22 August 2016 Tem Keesan and Scott Numay	Anne Donaghy, Chief Executive	Programme & Instrument form
APPLICATION NO Laos/2016/0856/F	LOCATION	PROPOSAL	Jaint Administrative Receivers	Mid & East	Mid&East
LA05/2016/0857/F	Lands between 14 & 16 Ballinderry Road, Aghalee 1A Mass Lane, Stoneylord,	One and a half storey infill dwelling and garage under CTYS of PPS21 Replacement dwelling	Goods Vehicle Operator's Licence Prentice Reefing LLP of Unit 19	Borough Council	Antrim Borough Council
LA05/2016/0858/F	1A Mass Lane, storkytore, Lisburn 27 Fourwinds Avenue, Belfast	Representent owening	Carrowreagh Business Park, Carrowreagh Road, Dundonald, Belfast, BT16 100 is applying for a	www.midandeastantrim.gov.uk	www.midandeastantrim.gov.uk
LA05/2016/0859/RM	280m west of 69 Ballymulian	domens to rear Two storey dwolling and site works	licence to use Unit 19 Carrowreagh Business Park, Carrowreagh Road,	www.midanegestanan.gov.uk	www.micandeestantrim.gov.uk
LA05/2016/0860/F	Road, Lisburn 17 Brooke Hall, Knockbrecken, Belfast	Garage conversion to habitable room	Dundonald, Belfast, BT16 100 as an operating centre for 1 goods		
LA05/2016/0661/F	Kileatan Hause, 41 Masaside Raad, Dunmurry	Alterations to front elevation to provide new labby and infill extension of central countyard to provide a covered canteen/meeting space	Vehicle and 0 trailers Owners or occupiers of land (including buildings) near the	Dr Theress Doneldson	Armagh Banbridge
LA05/2016/0682/F	90 metrus north-east of 138 Hillsborough Road, Decentere	Change of use from stables and hayloft to form three bedroom, two storey dwelling (including extension)	operating centre(s) who believe that their use or enjoyment of that land would be affected, should	Lisburn & Chief Executive Castlereagh	& Craigavon Distret Causel Tender
LA05/2016/0863/F	1096 Monayreagh Road, Noneyreagh, Newtownards	Erection of fabrication atom	make written representations to the Dfl, at Central Licensing Office,	City Council www.lisbumcastlereagh.gov.uk	
LA05/2016/0865/0	140m South-east of 20 Hannahatawn Road, Staneylord	Sile for replacement dwelling (venewal of S/2012/05/29/0)	PD Box 180, Leeds, LS9 1BU stating their reasons, within 21	Tenders are invited for: 1. WINTER SERVICE PROVISION TO COUNCIL FACILITIES	Provision of a Public Relations Agency
LA06/2016/0666/F	Within Telephone Exchange on lands c.21m north of 18 Barclay Maner, Dromana	Removal of existing mast and replacement with a 15m telecommunications mast comping 3Ne. Antennae and 2Yee, Radio distree, and associated works including 3Ne. equipment cabinets	days of this notice. Representars must at the same time send a copy of their representations to the applicant	2 THE SERVICE AND MAINTENANCE OF THE COUNCIL'S WASTE COMPACTOR MACHINES, COMPACTOR CONTAINERS AND OPEN	Cfp_538928
LA05/2016/0857/D	200m south east of 20 Hannahstown Road, Stoneyford	Site for replacement dwelling (renewal of \$/2012/05/28/0)	at the address given at the top of this notice. A Guide to Making	CONTAINERS IN VARIOUS COUNCIL SITES	Closing date for the receipt of completed tender documents is 12:00 noon 16th
LA05/2016/0858/F LA05/2016/0871/F	48 Killeaton Crescent, Dunmurty Adjacent to 195A Moira Read,	Single storey rear and side extension Revised access arrangements to serve approved dwelling (Ref LA05/2015/0746/RM)	Representations is available from the website:	Full details of tenders can be viewed on the Lisburn & Castlereagh City Council website http://www.lisburncastlereagh.gov.uk under	September 2016.
LA05/2016/0872/F	Lisbum 21 Menument Road,	Attentions and extension to dwelling (including	intrastructure-ni.gov.uk/	Current Tender opportunities Tender packs can be downloaded by registering with	Tender documents can be downloaded by registering with https://etendersni.gov.uk.
LA05/2016/0873/F	Hillsborough 250m West of Crossroads of Bellymecward, Lisburn	domer windows to attic) 11KV overhead line to facilitate connection to a wind turbine		https://e-sourcingni.bravosolution.co.uk/	
LA05/2016/0874/D	95 Ballynabinch Read, Mexikugh, Carrybuth	Two storey dwelling house in side garden		Pets Corner	
LA05/2016/0875/F	17 Dromore Read, Hillsborough	Demolition of rear lean-to and single gange and construction of new rear solension on existing footprint with associated landscaping works	BUSINESS	To All Cat Loving Readers	(599) Travel
LA05/2016/0676/F LA05/2016/0677/D	5 Fort Manor, Dundonald	Single storey rear extension and alterations Replacement dwelling		Fm Lola, a 6-7 year old Dark Toriolse Shell Cat, speyed and litter trained. I am not used to thidnese of the amount used to	
LA05/2016/0878/F	180m South exat of 20 Hannahstown Road, Stoneylord 3 Ballymacward Road, Stoneylord		Business Equipment	always lived indoors but I am sure I'd live the opportunity to	
Re-advertisements				have the use of a garden. I am currently living alone in the North Bellast area as my owner	
LA05/2016/0301/F	53 Main Street, Glenavy	Single starey extension to rear of existing dwelling (amended proposil)	Desk Warehouse, Ni's leading supplier of office furniture. Lobking for deska/chaira/dor- age for home or office? Call at our 10,000 as, flatowroom	has moved away and left me. For more datalis please ring my carers on	
LA05/2016/0382/F	8 Beechill Avenue, Castlereagh	Perch to front elevation, widening of existing whice access new front boundary walk and railing. Erretion of rever decking not built in accordance with previous approval V2012/0215/F (arended application form/ proposal exist/pluon)	at our foloo sc, manowhorn 288 Bearsbridge Rd or viait w w w . d a % k w a r a - house.co.uk.0800 RR9 6055 Open 8.30-5.30 dwily & until 13.30 on Saturday	028 9020 5377 or 028 9065 0741 (the latter number takes messages which will be	Dubai Shopping Break
LA05/2016/0785/F	18A Cetswold Avenue, Balfast	Fencing to trant and side of dwelling (change of address)	Businesses for Sale	BALLYGALLY	23 February, 2 & 16 March (£599) 2016
\$/2011/0049/0	Site to the south of 7a Lady Wallace Drive, Lisburn	Erection of three storey nursing care facility (smended plan 02A)	WEDDING HIRE BUSINESS 17 years Successful - Owner refining. To include: Limousine, website and	Pets Corner	This holiday includes: ✓ Return flights from Dublin with Emirates
			all future severage, k12,000 Gall 07901 ans 055	Coastal Escape	 ✓ Airport taxes and security charges ✓ 4 nights accommodation at 3* Ibis Styles Dubai
Tele-Post Fri	iends Tele-Post	Friends Tele-Post Friends		Enjoy Superior Double Room B&B	Jumeira ✓ Breakfast ✓ 1 piece of checked in luggage (30kgs)
Christian Gel				with a Game of	Optional Extrae - Private transfers £30 per person
with similar outlook, 5 friendship and relation	0-60. For and weeken	ds away 50-65 yrs for friendship and relationship, tall, interests.	PETS / ANIMALS	With Black Minit Pupples, 1st Vacionations, Minochipsel, Parents Family Pels, 8756 ons Call dog and south of STARD Along Call Aftermoon Tea.	Pre-book your excursions: Evening desert Satari with BBQ dinner - £45 per person</td
interests are driving, swimming, reading and	walking, d Church. lady for nice time	nes together church, reading and concerts. Genuine replies by letter to		Caravans for Sale From £75pps	 Burj Khalifa Ticket only - £25 per person Dubai City Tour (4 Hours) - £25 per person
Genuine replys only. C Co. Deny and Be	areas o	only phone number	Pets Corner	TOURING CARAVANS Wanted - 4 Gash. Tel. 07799 555221 Telephone	Find out more about these and other great value holidays
Apply to Box F			BLACK LABRADON PUPS KC	028 2858 1066	Call 028 9073 6525
Tall Christian 70's Dresses well, W attractive female for holidays away, theatre	LTM tall Likes walking, mu outings, out. Seeks lady & meals friendship an	ISIDE AND A CONTENTS 1000 CANTENTS 10000 CANTENTS 10000 CANTENTS 1000 CA	BLACK LABRADOR PUPS KC Reg. Black, m/l - Tel. 07712 419577 or 028 86764285	Killyheviin Hotel, Spa & Health	VIAL DOCENTIAL SUBJECT STREPTIL SUBJECT CONTROL VIAL SUBJECT S
out. Genuine replies or Apply to Box P8	ty piezse. 633 relationship. B Apply to Bo		WANTED GERMAN Shepherd Dog, - Tel. 07850 5372392	Club, Ennikatione Co. A hight Blat with cost Course Dimer From EDepart HATTINGS HOTELS HOTELS HOTELS	

Timetable Revision 1 - 1st Advertisement (4th January 2019)

BELFAST TELEGRAPH FRIDAY JANUARY 4 2019

41 CLASSIFIEDS

Public Notices Public Notices	Public Notices	Public Notices	Public Notices	Legal No Advertisem		Legal Notices		Notices
HSC Agency	Diabetic Eye Screening	Lisburn å Castlereagh	Chief Executive	т	HE INSOLV	BANKRUPTCY ENCY (NORTHERN IRELAND)	ORDER 198	a
Consultation on the Northern Ireland	Dishetis Fre			Name	Court No	Address & Occupation		Date of On
Screening Programme (NIDESP): Eng		LOCAL DEVELOPMENT Section 7 of the Planning Act (No		Colin Lavery	18/065462	Unknown, 11 Thorndale, Banbridge, 1 05/07/2018, Creditors Petition	BT32 3XS,	17/12/201
Diabetic eye disease is one of the leading causes of working age in the UK. The Northern Ireland Dia	f blindness in people	a Council to prepare, and keep u	nder review, a Timetable for the	David Samuel	18/079316	Unknown, 71 Erinvale Avenue, Belfas	et,	17/12/201
Programme (NIDESP) aims to detect diabetic eye a	fisease at an early stage	On 27th November 2018, Lisbu	Council's Local Development Plan.	James McAdams		BT10 1FP, 22/08/2018, Creditors Pet	1507	
nd prevent sight loss in those with diabetes aged he programme is undergoing a modernisation pro	eject to ensure that it	approved its revised Local Deve	lopment Plan Timetable,	Levinia Young	18/093291	Unknown, 43 Greenville Avenue, Balt		17/12/201
emains a sustainable service and continues to imp national standards.	prove in line with	which was subsequently agreed Infrastructure on 20th December	r 2018 in accordance with	Peter McKeever	18/091895	BT53 7BJ, 28/08/2018, Creditors Per Unknown, 76 Chapel Road, Killeavy, I		17/12/20
Ne would like to hear your views on proposals to ch lelivered. A public consultation is taking place from 2	ange how the service is	Regulation 7 of the Planning (Le Regulations (Northern Ireland) 2				BT35 8-JZ, 26/09/2018, Creditors Per	El\lan	
urther details will be available from 7 Januar		Lisburn & Castlereagh City Coun		Mark Stringer	18/106025	Unknown, 13 Abbey Drive, Bangor, B 31/10/2018, Creditors Petition	120 404,	19/12/20
ttps://pha.site/DESPconsultation everal engagement events/information sessions a	re taking place	the Local Development Plan Tim inspection during normal office h	hours at:	Verenica. Hughes	18/097438	Wedding Showroom Proprietor/Landier T/A The Wedding Village, residing 147		19/12/20
which are open to the public and all other interest	ed parties. These	Lisburn & Castlereagh City Coun Planning Unit	cl			Galbally, Dungannen, BT70 2PE, t/a Un 18 Sweep Read, Cookstown, BT80 8JN	it Sa, Block B,	
vill provide individuals/small groups with an oppo ninute appointment to meet members of the proj	ect team to discuss the	Civic Headquarters Lagan Valley Island, Lisburn, BT2	77.4BI			39a Thomhill Road, Dungannon, BT70	JLW &	
consultation, provide feedback and seek clarification These will be held on:	n on any issues.	Copies of the document can be a				37 Terrent View, Donaghmare, BT70 3 08/10/2018, Creditors Petition	SZ,	
Friday 18 January 2019, Belfast Central Miss		the Council's website at www.li A copy can also be obtained by		Thomas Jennings	18/097843	Former Shap Proprietor T/A Jen Inter residing 95 Belfast Road, Ballynshind		19/12/201
5 Glengali Street, Belfast, BT12 5AD. 10am-7 Monday 28 January 2019, Omagh Communit		by emailing planning@lisbumo		Jennings		formerty t/a 47 Scotch Street, Downe	patrick,	
2 Drumragh Avenue, Omagh, BT78 1DP. 10ar		telephoning 028 9250 9250.				BT30 GAN & Unit 9, 54 Belfast Road, Ashvale Industrial Estate, Ballynahing		
Monday 7 February 2019, (venue tbc)		Antiques, Art	Articles Wanted	Ashiev Peace	18/096954	09/10/2018, Creditors Petition Unknown, 18 Bracken Close, Omagh	BT78 588	19/12/20
io arrange an appointment please phone 028 953 Pam–5pm) or email: screening.diabeticeye@hscni.	6 1655 (Monday to Friday net	Ava & Antiques & Collectors Fair	RECORDS	Maria Connelly	18/094581	05/10/2018, Creditors Petition Unknown, 135 Dundrum Road, Tassa		19/12/20
		Sunday 6th January Glenavon House Hotel, Cookstown BT80 8JQ	WANTED	Peter Jeseph	18/068602	02/10/2018, Creditors Petition Coach Tour Operator: 38 Malone Moa		19/12/20
Belfast	Personal Services	Admission £2 No charge children	TOP	Burke		BT9 5BG, 19/07/2018, Creditors Peti	tian	
City Council		Free Valuations The Beal Deal busing	PRICES	Christopher Walker	18/123108	Digger Operator, 12 Tullykittagh Roas BT44 9JA, 13/12/2018, Debtors Peti		20/12/20
anning Act (Northern Ireland) 2011	The Children's Magic Wand Trust says thanks.	or selling Tel. 07812 156635	PAID	Claire Elizabeth McDonnell	18/123163	Sales Assistant, 86a Ellis Street, Carr BT38 8AZ, 14/12/2018, Debtors Peti		20/12/20
anning (Local Development Plan) egulations (Northern Ireland) 2015	The Children's Magic Wand Irust says thanks. Banbridge 17/11/2018, £3.76.9.9. Arma gh 22/11/2018, £286.38. Enniskillen 23/11/2018, £4.43.5.7. Newsry	or Clanryeantiques@aoLcom	CALL ANDY	Colum Eugene	18/122768	Electrician, 33 Relagh Road, Trillick, (Omagh,	20/12/20
Revised Local Development	Enniskillen 23/11/2018, £443,57. Newry 24/11/2018,£401.24.		07738 297690	McBride Jacqui Ashe	18/123535	B178 3RE, 13/12/2018, Deblors Peti Customer Assistant, 32 Abbots Walk,		20/12/20
lan Timetable	24/11/2018, £401.24. Ballymena 10/12/2018, £658.54 Lisburn	Ava & Antiques & Collectors Fair	Blythswood Care	aka Hili		BT20 4EL, 14/12/2018, Debtors Peth		
ection 7 of the Planning Act (N) 2011 places a statutory ity on councils to prepare and keep under review	24711/2016,£401.24. Ballymena 10/12/2018, £658.54. Lisburn 11/12/2018,£524.81. Limavady 13/12/2018, £245.23. Larne 14/12/2018,£306.18. Newtownards	Sunday 6th January Glenavon House Hotel, Cookstown BT808JQ	A Christian Charity is seeking donations of good	Andrew McFarland	18/093140	Heating & Plumbing Contractor, T/A Andrew McFarland Heating & Plu	umbing	21/12/20
imetable for the preparation and adoption of the suncil's Local Development Plan.	14/12/2018, £306.18. Newtownards	Admission £2 No charge children	quality furniture, clothing and bric-a-brac			Contractor, residing 16 Slievebeg Ro B178 8LB, formerly residing 6 Racol		
efast City Council adopted its initial Local Development	17/12/2018, £138.71. Belfast 21/12/2018,	Free Valuations The Real Deal buying or	Tel. 028 9334 9859 Charity No. NIC 104515			BT79 OHU, 28/09/2018, Creatilors Pe	01/0/7	
an Timetable on 1 June 2016, following approval by e Department for Infrastructure (Df). The timetable	Newfownards 17/12/2018, £138.71. Belfast 21/12/2018, £7.4.4.4.7. Derry 22/12/2018, £1,152.73. Omagh 24/12/2018, £ 704.87.	selling Tel. 07812 156635 or		Gerrard Hasson	18/105954	Vehicle Engineer, 62 Ballyvelton Read BT52 2JT, 01/11/2018, Creations Pet		21/12/20
as first revised in March 2018. It has now been subject a further revision, approved by Dfl in November 2018.	704.87.	Clarryeantiques@aoLcom Seasons Greetings to al.	Wanted By Private Collector	DATED: FRIDAY	ATH JANUAR	¥ 2019		
accordance with Regulation 8 of the Planning (Local evelopment Plan) Regulations (N) 2015, Belfast City	Personal	Anitques Vintage &	Old Watches and Fountain Pens, working or not Cash Paid					
ouncil hereby gives notice of the adoption of its revised acal Development Plan Timetable.		Collectable Fair Windsor Presbyterian	Cash Paid Tel. (028) 9096 2999	THE INSOL (NORTHERN IRELAN		THE INSOLVENCY INCRIMENT INSLAND) ODDER 1969	Legal	Notice
te revised timetable may be examined between the surs of 9am and 5pm (Monday to Friday) at Belfast	Novena to the Sacred Heart.	Church Hall, Lisburn Road, Belfast BT9 6FL		E Burns Communic Company Number		Kilmore Service Station Limited		,
ty Council, Planning Service, Cecil Ward Building, 4-10 nenhall Street, Belfast, BT2 88P.	Oh Sacred Heart of Jesus In the past I have asked	9.00 a.m 3.30 p.m. January 5th 2019	Collectors/Hobbies	By Order dated 20/12 above-named compare	(2018, the	Company Number: M642577 By Order dated 20/12/2018, the		
re revised timetable may also be viewed on the Belfast. ty Council website at www.belfastcity.gov.uk	for many favours, this time I ask You for this special	Admission Free (Public entry after 9.00 a.m.)	Re- 62,004 4	(registered office at 1) Tendragee, Craigeven	5 Aughlish Road,	above-named company (togistared office at 155 Langfield Road, Forkhill,	SEVERFIELD PL	
opies can be obtained, by writing to the above address.	favour (mention the favour). Take it dear Heart	Table Info: Tel. 07500 186526	ENGINEERING Star	ordered to be wound o Court of Justice in Ne	ap by the High	Nowry, BT35 \$5E) was ordered to be wound up by the High Court of Justice	MISSING SCHE The Trustees of t	
naling planning@belfastcitygovuk or calling 28 9050 0510.	of Jesus and place it within Your own broken	WANTED ALL ANTIQUES Clocks, Watches, Military,	Career-ing	Commencement of wir 06/11/2018	nding up,	in Northern Italand. Commencement of winding up, 06/11/2018	give notice, unde Trustee Act 1925	er Section 27 « 5. that the Sch
www.belfastolty.gov.uk	heart where Your Father sees it, then in His merciful eves it will	Medals, Coins, Militaria, Paintings, Silver, Fumiture,	B= Olina and stand	Official Receiver		Official Receiver	is being wound in this Scheme work anyong who thin	up. The Trustee uid like to hear
Home Services Home Services	become His favour and not mine. Amen. Say for 3	Gold Jewelery. Top cash prices paid.	REENGINEERINGRADIO.COMPublic Engagement funded Radio show on mytha about engineering cansers, measurch & applications -	Pets Co	rner	THE INSOLVENCY	right to a barwfit with when the T	itustees have r
SERVICE VISION TV	days. Promise publication	Tel. (028) 9042 3131	have a laten	1013 00	in ter	(NORTHERN IRELAND) ORDER 1989 Significal Ltd	already been in a to have such a ri former employee	ight, you may b
CTRICIAN Extra LCD & Plasma Wa ts sockets kitchers	granted. Never known to	antiques, docks to carrenas military ferrar, ol lamps, signaga, docks, from old lays to classic cars anything considered 07858020682	Furniture	1200		Company Number: NE15094 By Order dated 20/12/2018, the above-named company	(formerty Severt Severtield (JK) L Severtield-Webs	
wires, shower 4897 Mob: 0780	92			Now!	the state	(registered office at 19 Laurelgrove Date, Belfast, BTR 625, previously at	Limited), Severtie Buildi Limited (f)	ield (Design & screerly Attas V
atiations etc. No Job 386884	Missing Relatives	Articles for Sale	3 SEATER & 2 SEATER SLITE Boastful brown leafher Abola suite From Harveys for sale, immac cond, selling due to house move &	A HON		Oskinsount House, 2 Queens Rinad, Lisburn, 8727 472) was ordered to be	Structures Limits Limited (former) Limited, Several	NO. Severtield y Fisher Engine eld Information
4203 ROYS REMOVALS Kee Rates, 2 Men, No Jo	n b	1000	changing decor. Tel. 02925 568507	SHOW SINED LASIN KC Reg Show bro	d, for sale from	wound up by the High Court of Justice in Northern Instand. Commencement of winding up.	Limited (formerly International Lim	y Severfield-Re vited), Severtiel
Rates, 2 Men, No Jo too big or small, Ca now for a quote - Te 07802 476497	C'Brien (Graham), Mary Margaret	216	Pets Corner	health lineind pare clear eye lead, tests EIC. PCA - tel. 077	nts. Hip scored,	Commencement of winding up, 07/11/2018 Official Receiver	(Products & Proc Webson Steel Sty Kennedy Webs P	ractures Limite
CORATING Interior d Exterior, by expert Parsonal Sarvinas	Seeking family of Mary	1				Contrast Indexes	Steekraft Erection Severfield-Reeve	en Services Lin e Projecta Limit
desman, also gutters	Margalet O Brief	ROSA CLARA IST COMMUNION Gergeous spatish designer ross	19.61				Engineering Con- Limited, Rowen 3 or you may be a	atruction Itaini Structures Lini
and: Free Estimates. Fel. (028) 9064 9801 ytime. Larne. 2/11/2018, £535.11 Larne. 2/11/2018, £535.11 Larne. 2/11/2018	6 & Richard O'Brien	Gorgeoux spanish designer rose clars fai communion drass with hoop and headband, no offers collection only (2250, 07929164492		niic	h	indor	or dependent of a employee who h	auch a former its died.
PLASTERING CO. 3/11/2018, £769.2	 m. 1949, Holy Ghost Church Basingstoke. If you are of this family. 	DOUBLE MATTRESS	1		JU	inder	If you think you it please write (wit claim) to Alison (have such a cla
ly Qualified Plasteror. ternal and External. Il Insurance Carried. Job Too Small. 10 19/12/2018, £698.2	ninasa contact	Tempur Contour Elite double mattress, unused, cost as new £1,625 Tel. 07745	SPRINGER COLLIE PUPS Gorgooas pups, make great pots, maily heady. Readynow Lame area: lot 07756471412	1			claim) to Alison 0 Pic, Sevens Hous Industrial Estate.	ie, Dation Airtie
		 unused, cost as new 					I an an in the second	Y07 JJN within

Timetable Revision 1 - 2nd Advertisement (11th January 2019)

40				FRIDAY	JANUARY 11 2019 BEI	FAST TELEGRAPH
CLASSIFIED	S					
CLASSIFIED	5					
Public Notices	Public Notices Public Notices	Public Notic	es Public Notices	Public Notices	Public Notices	Public Notices
TRUSTEE ACT		l				
(NORTHERN IRELAND) 1958	LOCAL GOVERNMENT ACT (NORTHERN IRELAND) 1972	Planni	na 🔗	Belfast	THE NORTHERN IRELAND	HOUSING EXECUTIVE
In the estate of John Brian McCaul, late of Greenhaw Lodge Care Home,	The HOUSING (NORTHERN IRELAND) ORDER 1981 THE NORTHERN IRELAND HOUSING EXECUTIVE		ations 🤍	City Council	THE HOUSING (NORTHER	
42 Rececourse Road, Londonderry, 8748 80A, Decensed.	Notice of Application	Abblic	auons 🐭		Extinguishme Public Rights	
NOTICE is hereby given pursuant.	for a Vesting Order	For the state of the state	la des sistemas en situations la studios des	whether a second states	NOTICE is hereby given t	hat the Northern Ireland
to Section 28 of the Trustee Act (Northern Ireland) 1958 that all	TAKE NOTICE that the Northern Ireland Housing Executive having its principal office at 2 Adelaide Street	are available to view	lowing planning applications, including det at www.planningni.gov.uk (choose Belfast	in the Local Government	Street in the City of Belfas	its principal office at 2 Adelaide t, in pursuance of its powers
Creditors, Beneficiaries and other persons having any claims against	in the City of Belfast (hereafter called "the Executive") has applied to the Department for Communities for an	Linenhall Street) bet	Belfast Planning Service public office (Ceci tween 9.00am and 5.00pm, Monday to Frid	lay, by calling 028 9050	1981, on 30th November 2	ousing (Northern Ireland) Order 1018 made an Order, which
or interests in the Estate of the sbove-named Deceased who died	Order vesting the lands described in the Schedule in the Executive in accordance with and subject to the		28 9054 0642, or by emailing planning@be should be submitted within the next 14		will be submitted to the De approval, ordering that the	epartment for Communities for Public Rights of Way described
an the 1st day of November 2018,	provisions of the above Act and Order. The Executive desires to acquire the said land otherwise	application reference	ce in all correspondence and note that al	I written representations	in the Schedule hereunder Copies of the said Order at	
are hereby required to send on or before the 10th day of March	than by agreement for the purpose of effecting the improvement of the amenities of the area by upgrading	made, including day	jections, will be posted on www.planning	nigovuk	November 2018) referred t	to therein may be inspected at elaide Street, Belfast, BT2 #PB.
2019, particulars of such claims or interests to the undersigned	the fostpath leading from Glan Road to Hawthorne Glan and Lanadoon Estates under Article 318 of the	App Ref Location			The Housing (Northern Irel	and) Order 1961 provides that
Solicitors for the Personal Representatives of the Decessed.	above Order.	2755/ 443 Been DCA	sbridge Rd Demolition of lean to extens	sion	Department and that an Or	ect until approved by the said rder to which any objection is
AND MOTICE is hereby further	AND FURTHER TAKE NOTICE that all objections to the said Application from persons interested in the land	2859/O Lands ad		te works	made and not withdrawn s local public inquiry is held i	ihall not be approved until a into the matter.
given that after the said 16th day of March 2019, the said Personal	specified in the Application must be presented, in writing to the Secretary, Department for Communities, Causeway	2955/F 19 Mount				ust be made in writing stating indiaddressed to The Secretary,
Representative will proceed to convey or distribute the property	Exchange, 1-7 Bedford Street, Belfast BT2 7EG on or before 13 February 2019.	2000/F 10 MOUNT	t Eagles Way Single storey side and rear conversion with rear dorme		Department for Communit	
of the Deceased among the parties entities hereto having	A copy of the Application and the maps showing the land proposed to be acquired may be seen during usual office	2959/ 4 Chlorine DCA	e Gdns Demolition of building		BT2 7EG on or before 8th	February 2019. HEDULE
regard to the claims and demands of which particulars shall have	hours at the Land & Regeneration Office, Housing Centre, 2 Adelaide Street, Belfast BT2 8PB,	2962/F 12 Kensir	ngton Gdns Single storey side extension	n	Extinguishment of Public P	Sight-of-Way Order Ballybeen
been received.	Dated this 11th day of January 2019. Clark Baille - Chief Executive	West			Square No2 2018 The layby and pathway from	nting Dungoyne Park to
Dated this 8th day of January 2019 Solicitors for the	Schedule Hereinbefore Referred to as	2964/F 1 Springf			Craigleith Walk and the for Walk, Lisburn.	mer turning area at Craigieith
Personal Representative(s) CALOWELL & ROBINSON	FORMER HANNAHSTOWN HILL / GLEN ROAD, BELFAST.	2974/F 34 Malon	e Hill Pk Single storey rear and side	extension	Dated this day 11th Januar	y 2013.
ARTILLERY CHAMBERS	All that area of land more particularly delineated on the map 11th January 2019 surrounded by a red line	2975/F 167 Malo	one Rd Single storey rear and side to front boundary wall and		Clark Ballie - Chief Execut	tive
10-12 ARTILLERY STREET DERRY~LONDONDERRY	which said area includes a variant site at the former Hannahstown Hill / Gien Road location indicated on the		,,		Housing	O INTERNE Show
BT48 6RG	said map and which is situate in the Parish of Shankill and Barony of Belfast Upper and the Townland of Englishtown	www.belfastcity.gov	plications to be considered by the Planning cuk/planningcommittee at least five days b	Committee is available at efore each meeting.	Housing Executive	V NPEOPE SNW
is the Matter of	in the City and County Borough of Antrim.		www.belfastcity.gov.uk/plan	aiaa	LXecutive)
The Insolvency (N) Order 1985 And Strand Fashiers Richmond 2016 Limited	Housing OMEDIE		www.benastcrty/gov.uk/plan	hina		
Company Number HB35845 Carnet Registered Office: 35 Templemore Business Park,	Executivē					Legal Notices
Horthland Road, Derry, BT48 0LD				Dianning	Applications	
NOTICE IS HEREBY GIVEN personni to Article 84 of The Insolvency (N) Order 1988, that a meeting of the creditors	1 4 4 4					
	Mr David Rums	Lisburn &			••	database Martines to
Article 34 of The Insolvency (N) Order 1988, that a meeting of the creditors of the above-named Company will be held at McCambridge Dufy LLP; 35 Tembridge Dufy LLP;	Lisburn å Mir David Burns Lisburn å	Castlereagh			ourncastlereagh.gov.uk	Statutory Notices to Creditors and others TRUCTURE ACT
of the above-named Company will be held at McCambridge Durty LLP, 35 Templemore Basiness Park, Northand Road, Demy, 8148 DLD on 23 January 2019 at 11,00am for the		Castlereagh City Council		www.lisb	ourncastlereagh.gov.uk	Creditors and others TRUSTEE ACT (NORTHERN IRELAND) 1958
35 Removement Supress Flats, Northland Road, Benry ST48 0LD on 23 January 2015 at 11,00am for the purposes metrilined in Articles 85 to 87 of the said Order.	Lisburn à Chief Executive Castlereagh City Council www.lisburncastlereagh.gov.uk	Castlereagh City Council Full details of the follo	wing planning applications inclusing plans, in xuk, at the Council Planning Office (Loope Va	www.lisb	burncastiereagh.gov.uk le to view on the Planning Portal	Creditors and others TRUSTEE ACT (NORTHERM RELAND) 1958 In the Estate of the late FODERT KUMINEX, Decemend, late of 45 Oracley Panda, Baltat ERB 505
35 https/www.bashess.html Northind Road, Denry, 2145 0LD on 23 January 2018 at 11.00am for the purposes meritized in Arfoldes 85 to 87 of the said Grade. Englises wishing to vote at the meriting multiloge that Proce.	Lisburn & Chief Executive Castlereagh City Council www.lisburncastlereagh.gov.uk LOCAL DEVELOPMENT PLAN TIMETABLE	Castlereagh City Council Full details of the follo www.plenningni.gov by emailing planning	Auk, at the Council Planning Office (Lagan Val Silisburneastlereagh.gov.uk, Written comm	www.list naps and drawings are availab ley Island, Lisburn, BT27 4RL). ents alhouid be submitted with	burn Castloreagh gov. UK le to view on the Planning Portal by contacting 028 9250 9250 or in the next 14 days. Please quote	Creditors and others TRUSTEE ACT (NORTHERN RELAND) 1958 In the State of the NAR COERT KLAYNER, December Link of 45 Dealew Panale, Sofiaut, RIS BAS 2 date of death 22ad Neverther 2018 and are of Reset William Visiontrick
35 Interpretation disarves http: Northland Road, Denry, 2144 St.D. on 23 January 2019 at 11,00an for the purposes meritimed in Arfoldes 85 to 87 of the said Order. Creditors wishing to vote at the meeting must indge their Proce.	Libbran & Chief Executive Castlerapph City Council www.libburncestGreesph.gov.uk LOCAL DEVELOPMENT PLAN TIMETABLE Socian 7 of the Planning Act Nanham Testand 2011 requires a Council to present, and keep and review a Timetable for the	Castlereagh City Council Fuil details of the follo www.planningni.gev by emailing planning the application numbe Planning Partal.	Auk, at the Council Planning Office (Lagan Val	www.list naps and drawings are availab ley Island, Lisburn, BT27 4RL). ents alhouid be submitted with	burn Castloreagh gov. UK le to view on the Planning Portal by contacting 028 9250 9250 or in the next 14 days. Please quote	Creditors and others TRUSTER ACT (NORTHEAN RELAKID) 1968 In the States of the lark FACER RELATION CONTRACT, Second J. 45 Oracle praces, Softrat LFIS ACS 2 date of death 22nd Nevenber 2019 and and Phanet William Nicharkick and Elsen Kipatrick (see Gastew) Intro deceased.
35 Winnerson Statistics (Hern, SIAS BLD on Sonthand Hous, Bern, SIAS BLD on 23 January 2018 411, Data In the appropries instructional in Affelies 45 to 47 of the said Data. Endoise within the visit at the mention analysis to visit at the mention and the data manufacture of the mention of the data manufacture of the data and the data manufacture of the data and the data manufacture of the data and the data and the data of the data and the data and the data and the data of the data and the data and the data and the data of the data and the data and the data and the data of the data and the data and the data and the data of the data and the data and the data and the data and the data of the data and the	Libbrin 6 Chief Executive Challeversh City Council www.lisburness.steres.gh.gov.uk LOCAL DEVELOPMENT PLAN TIMETABLE Section 7 of the Planning Act (Junticen Ireland) 2011 requires a Council to prepare, and keep under review, a Timetable for the preparation and setopion of the Council's Local Development Plan.	Castlereagh City Council Full details of the follo www.planningni.gev by emailing planning the application numbe Planning Portal. APPLICATION NO	xuk, at the Council Planning Office (Lagan Val @lisburncastlereagh.gov.uk, Written comm ir in any correspondence and note that all rep LOCATION	NAME AND A CONTRACT OF A CONTR	term coastiler capin, covaria is to view on the Planning Partal by contracting 028 9290 9290 or in the next 14 days. Please quote objections, will be posted on the	Creditors and ethors TRUSTER ACT (NORTHEAM PELAND) 1958 In the State of the law PODERT PLEY/NICK, Descand, take 0 45 Conten Prinas, Johnson 1958 2 date of double Thilliam Xipathick and Ellen Xipathick these Catalony http://doceased.
3) Interpretence Salarias Traff. Browner, Salarias Traff. Browner, Salarias Traff. Browner, Salarias Traff. Browner, Salarias Salarias, Salarias Textu, S	Libbrands Castilensph City Council www.libburnessteresgin.gov.uk LOCAL DEVELOPMENT PLAN TIMETABLE Socian 7 of the Planning Act (Narthern Issiang) 2011 requires a Courcil to present, and keep and review a Timetable for the preparation and adoption of the Council's Local Development Plan. On 27th Nevember 2018, Libburn & Castlereagh City Ocurcil approved its reviewal Local Development Plan.	Castlereagh City Council Fuil details of the follo www.planningni.gev by emailing planning the application numbe Planning Partal.	Auk, at the Council Planning Office (Lagan Val Stisburnsastlereagh.gov.uk, Written comm rr in any correspondence and note that all rep	Anapo and drawings are availab live laked, Listum, BT27 481) ents should be submitted with vesenfations made, including PROPOSAL st, Change of use of e	burn Castloreagh gov. UK le to view on the Planning Portal by contacting 028 9250 9250 or in the next 14 days. Please quote	Creditors and efforts INUSTREACT INUSTREACT INFORMATION FOR In the State of the Artificial of Contexy Parals, Orbital, TRB 368 2 date of dealer Line Market, Paral and East (Notext Utilian Toparia), and and the Article and State Paralettic and the Article and State Paralettic and the Article and State Paralettic and State and State Paralettic and State and State Networks and State State and State and State Article and State Paralettic and State and State Article and State and State Artificial Artificial Article and State Artificial Artificial Artificial Artificial Artificial Artificial Artificial Artificial Artificial Artificial Artificial Artificial Artificial Artificial Artificial Artificial
2.3 Interpretent distances inter- bility of the second	Liburn & Chief Executive Castievesph City council www.licburnesstereaght.gov.uk LOCAL DEVELOPMENT PLAN TIMETABLE Section 7 of the Planning Act (Northern Ireland) 2011 requires a Council to prepare, and keep ander review, a Timetable for the preparation and adoption of the Council's Local Development Plan. On 27th Newmet 2018, Liburn & Castereagh City Council 0 no 27th Newmet 2018, Liburn & Castereagh City Council	Castlereagh City Council Full datais of the follo www.planningni.gov by emiling planning the application number Planning Protol. APPLICATION NO LADS/2019/0002/F	Luk, à the Cauncil Planning Office (Ligen Viel Wilsburnsattereagh, gevux, Written comm rr in any correspondence and note that all rep LOCATION Approx 32m north west of 125 Comber Read Hilsborrugh Friende' School Lisburn, 6 Magheralave Read,	Anaps and drawings are available ley Island, Lisaum, BT27 410, means and ad the summitted with presentations made, including or PHOPOSAL ad, Change of use of a schewaroom for sales Lisbum Prevision of floodity	WINCESSUPPORTUNE Is to view on the Planning Partial by contacting U22 3250 9230 or in the not 14 days. Please quote objections, will be posited on the visiting agricultural sheed to a di horticultural machinery ghting to pitch at the rear of school	Definition and ethem TODARD AT A Second Sec
3.5 Interpretent Statement Frag. and 3.5 interpretent Statement Frag. and 3.5 interpretent Statement Frag. Part of the state Statement Frag. Constitution of the Statement Frag. Interpretent Statement Frag. Interprete	Libborn & Chief Executive Castleveaph City Council WWW.IIIsburness.storea.ph.gov.uk LOCAL DEVELOPMENT PLAN TIMETABLE Section 7 of the Planning Act (Narthern Ireland) 2011 requires a Daurol to prepare, and keep under review. Interaktie for the preparation and adoption of the Council's Laced Development Plan. On 2011 Nevember 2018, Lisburn & Castlereagh City Dourcil approved its revised Local Development Plan Timetakie, which was auborguerity agreed by the Department for Infrastructure on 20th December 2018 in accorrance with Regulation 7 of the Planning (Local Development Plan)	Castlereagh City Council Full details of the follo www.planningni.gov by emailing planning Planning Portal. APPLICATION NO LADS/2019/0001/F	zuk, at the Caunici Manning Office (Liggen Va Billsournassteresch.govuk, Witten comm rr in any correspondence and note that all reg LOCATION Approx 32m north west of 125 Comber Rea Hildsorough	www.list naps and drawings are available they bland, Lisburn, BT27 4RU, the anotable summaries with the available summaries and the available summaries and	NUTRICESSUPPORTUNE Is to view on the Planning Partal by contracting 028 3230 9230 or in the next 14 4300 Plane quote objections, will be posited on the visiting agricultural shed to or ill bottomum machinery ghing to glich at the next school lapids, angle saves rar extended	Definition and ethem TOTAL ACCESSION AND ACCESSION AND ACCESSION TOTAL ACCESSION AND ACCESSION AND ACCESSION ACCESSI
25 arrange 2014 and 2014 an	Libern & Chief Executive Castlergebr Castlergebr City Council www.lisburm.castGreesph.gov.uk LOCAL DEVELOPMENT PLAN TIMETABLE Socian 7 of the Planning Act Narthern Iestand 2011 requires a Council to prepare, and keep under review. 3 TimeSatle for the preparation and adoption of the Council's Local Development Plan. On 27th Newmeet 2018, Libbare Acastlergebr Cly Council approved its revised Local Development Plan TimeSatlo, which was aubsequently agreed by the Department Plan Instancture on 20th December 2018 in accortance with Regulation of Home Planning Local Development Plan Regulation of Methern Testand 2018.	Castlereagh City Council Full datais of the follo www.planningni.gov by emiling planning the application number Planning Protol. APPLICATION NO LADS/2019/0002/F	July, at the Council Planning Office (Ligan Val Wilsburnasstfreedpackurk, Writer Ir in any cerrespondence and nete that all rep LOCATION Approx 32m north west of 125 Comber Rea Hilsbornugh Friedd' School Luburn, 6 Magherilave Read, 20 Dews Read, Drumbo At lands 350m north west of 146 Saintifield	PROPOSAL display and drawings are available they biand. Lisaum, BT27 48U, the a should be summitted with resentations made, including PROPOSAL di, Change of use of e showtown for sales Lisbum Provision of floosily Alterations to fronti 1 façade alterations to factoria	NUTRICESSUPPORTING Paralle is to view on the Planning Parall by cartociting 022 3250 9250 or in the not 14 days. Please quote objections, will be posited on the visiting agricultural shed to of inducultural machinery shring to pitch at the near of scheol lagode, angle shorry rar excinction, paring in strong rar and rate in backery	Designs and etcome (DOTTIGNE INFLACION) ISSUE (DOTTIGNE INFLACION) ISSUE (DOTTIGNE INFLACION) ISSUE (DITIGNE INFLACIONALISE (DITIGNE INFLACIONALISE) ISSUE (DITIGNE INFLACIONALISE) (DITIGNE INFLACIONALISE) (D
25 array 2014 11.3 Seen for the same 25 array 2014 11.3 Seen for the same 26 array 2014 11.3 Seen for the same 26 array 2014 11.3 Seen for the performance of the same and same performance of the same and same array and the same array array 2014 (array 11.3 see 11.2 Seen for the methy multi-same for the same array are same array 2014). We can same array array and same array 2014 (array 11.2 Seen for the same array 2014) array 2014 (array 2014) (array 2014) (array 2014) (ar	Libern & Chief Executive Castlevesph City Council www.lisburn.castGreesph.gov.uk LOCAL DEVELOPMENT PLAN TIMETABLE Socian 7 of the Planning Act Northern Island 2011 requires a Courcil to prepare, an keep under review, a Timetable for the presention and adoption of the Council's Local Development Plan. On 27th Newmeet 2018, Libbur A. Castlereage (CU Council approved its revised Local Development Plan Thindatos, which was subsequently agreed by the Department for Infrastructure on 20th December 2018 in accordance with Regulations Plantment Island Development Plan Regulations Plantment Island 2018 Development Plan Regulations Plantment Island 2018 in societation the Local Development Plan Theolets is available for public	Castlereagh City Council Full datais of the follo www.planningri.gov of mappication Planning Portal APPLICATION NO LADS/2019/0002/F LADS/2019/0002/F LADS/2019/0002/F	Juk, at the Council Planning Office (Ligan) will be a set of the Council Planning of the Council r In any cerrespondence and nete that all rep LOCATION Approx 320m orth west of 125 Comber Reo Hiltistorough Friendr School Listum, 6 Magherulave Road, 20 Dews Road, Drumbo At lends 350m north west of 146 Seintfield Temple, Lisbum	convertisit convertis convertisit	NUTRICESSUPPORTUNE Is to view on the Planning Portal by contacting U28 3250 3250 or in the net 14 4000 Planning Portal objections, will be posited on the objections, will be posited on the soft hortbulland machinery phing to gate story are extended by particular of the near of school hypeds, angle story are extended by partice and 1st floor balcony ing	Constitution and ethem (constitution (ELEALCH)) rests (RATINGER, December 2016) (RATINGER, DECEMBER 2016) (RATINGER
25 Anterpretent Statuters for CRE, so the 25 Anterpretent Statuters for CRE. So that 25 Anter 17 Statuters for CRE 18 Anter 18	Libern & Chief Executive Castlevesph City Council www.libburn.cestGreesph.gov.uk LOCAL DEVELOPMENT PLAN TIMETABLE Socian 7 of the Planning Act Northern Island 2011 requires a Courcil to gream, and keep under review, a Timesball for the presention and adoption of the Council's Local Development Plan. Do 27th Newmeet 2018, Libburn A. Costlerenge (DV Dourcil approved its revised Local Development Plant Timestate, which was ablesourch agened by the Department for Infrastructure on 20th December 2018 in scoretiance with Regulations (Northern Ireland) 2015. Libburn & Custlerengh (DV, Council Interby give notice that the Local Development Plant mide is available for public inspection during normal office haurs at: Libburn & Custlerengh (DV, Council	Castlereagh City Council Fuil details of the follo www.planningh.gev by empling planning the application numbe Planning Portal. APPLICATION NO LADS/2019/0002/F LADS/2019/0002/F	Juk, at the Council Planning Office (Ligan) will be a set of the Council Planning of the Council r In any cerrespondence and nete that all rep LOCATION Approx 320m orth west of 125 Comber Reo Hiltistorough Friendr School Listum, 6 Magherulave Road, 20 Dews Road, Drumbo At lends 350m north west of 146 Seintfield Temple, Lisbum	convertisit	NUTRICESSUPPORTUNE Is to view on the Planning Partal by contacting 028 3250 9280 or in the next 14 4000 Planning Partal objections, will be posited on the visiting agricultural sheet to or it horticultural machinery ghing to pitch at the near of school hapdas, angle story car extension, p swide and 1st floor balcony ling ghouse and defacted garage ghouse and defacted garage	Design: and etem (Descent Park), see the International of the International Statistics of the International Statistics (Section 1) (Section 2) and an of Section 2) (Section 2) (Section 2) and a constraints of the Section 2) and a constraints (Section 2) (Section 2) and (Section 2) (Section 2) (Section 2) (Section 2) and (Section 2) (Section 2) (Section 2) (Section 2) and (Section 2) (Section 2) (Section 2) (Section 2) (Section 2) (Section 2) (Section 2) (Section 2) (Section 2) (Section 2) (Section 2) (Section 2) (Se
25 Ansatz 2014 and 13 Space To The Space Spac	Libbran & Chief Executive Castilvespip City Council www.libburnessterespip.gov.uk LOCAL DEVELOPMENT PLAN TIMETABLE Socian 7 of the Planning Act Narthern Iestang 2011 requires a Council is presen, and keep under network a Timetable for the preparation and adoption of the Council is Local Development Plan. On 27th Nevember 2018, Libburn & Castlereagh City Council approved Its revised Local Development Plan Timetable, which was subsequently agreed by the Department for Intrastructure on 20th December 2018 in accentance with Regulations Monthern Ireland, 2015. Libburn & Castlereagh City Council Areas Development Plan Timetable is available for public Impection during ammal diffee baruars at: Libburn & Castlereagh City Council Planning Litt	Castlereagh City Council Ful datais of the follo www.planningri.gov by emailing planningri.gov by emailing planning fortal. APPLCATION NO LADS/2019/0002/F LADS/2019/0002/F LADS/2019/0002/F LADS/2019/0006/RM LADS/2019/0006/RM	Junk, at the Council Planning Office (Ligan) disburnesafterspan, pourit, Written comm ir in any cerrespondence and nete that all rep LOCATION Approx 22m onth west of 125 Comber Rea Hiltistorugh Priard School Librum, 6 Magherulaxe Reas, 20 Dews Read, Drumbo At lends 350m onth west of 146 Seinifiels Tennie, Librum Land Stim east of 111 Librurak Read, Dunthool 111 Pend Park Read, Librum	convertisit anaps and drawings are available trans. Lissum, BT27-410, trans. Including or PHOPOSAL d, Change of use of e showings of use of e showings of use of e showings of the solid Altractacts to front taçade alterations to forumin. Two shorey showing shorey side ed storey side ed	NUTRICESSUPPORTLING AVAILS is to view on the Planning Portal by contacting U28 3250 9250 or in the net 14 days. Place quote objections, will be posited on the objections, will be posited on the visiting agricultural shed to of individual machinery phing to gaits at the rear of acheol lands, single and the rear of acheol phing to gaits at the rear of acheol ing phouse and datached garage lension to narth size and single south size	Design: And demi (DOTTIONE INFLACION) See (DOTTIONE INFLACION) See (DOTTIONE INFLACION) See (DOTTIONE INFLACIONE SEE (DOTTIONE SEE (DOTTIONE SEE (DOTTIONE SEE)) SEE (DOTTIONE SEE (DOTTIONE SEE)) (DOTTIONE SEE)) (
25 Anterpretent Statutes in CRC, and 25 Anterpretent Statutes in CRC, and 25 Anterpretent Statutes in CRC and performer interface and the Statutes in Statutes performant index the Statutes in Statutes and Statutes and Statutes in Statutes in Statutes and Statutes in Statutes	Libern & Chief Executive Castlevesph City Council www.libburn.cestGreesph.gov.uk LOCAL DEVELOPMENT PLAN TIMETABLE Socian 7 of the Planning Act Northern Island 2011 requires a Courcil to gream, and keep under review, a Timesball for the presention and adoption of the Council's Local Development Plan. Do 27th Newmeet 2018, Libburn A. Costlerenge (DV Dourcil approved its revised Local Development Plant Timestate, which was ablesourch agened by the Department for Infrastructure on 20th December 2018 in scoretiance with Regulations (Northern Ireland) 2015. Libburn & Custlerengh (DV, Council Interby give notice that the Local Development Plant mide is available for public inspection during normal office haurs at: Libburn & Custlerengh (DV, Council	Castlereagh City Council Ful datais of the follo www.planningni.jev by emailing planningri.jev by emailing planning Pottal. APPLCATION NO LADS/2019/0002/F LADS/2019/0002/F LADS/2019/0002/F LADS/2019/0004/0 LADS/2019/0006/RM	Junk," at the Council Planning Office (Ligan) elifebronassfreeshap, possik, Writen comm ri in any cerrespondence and nete that all rep LOCATION Approx 32m porth west of 125 Comber Rea Hiltebrough Friends' School Liebum, & Maghanalave Read, 20 Dews Read, Drumbo All lands SSOm porth west of 146 Sentifield Temple, Liebum Land 60m eart of 11 Tulkyturk Read, Dundred	convertisit anaps and drawings are available trans. Lissum, BT27-410, trans. Including or PHOPOSAL d, Change of use of e showings of use of e showings of use of e showings of the solid Altractacts to front taçade alterations to forumin. Two shorey showing shorey side ed storey side ed	Numeossiereagh, govuik le to view on the Planning Partal i, y contacting og 2820 9230 or in the next 14 days. Place quate objections, will be posited on the visiting agricultural shed to a of horticultural machinery fingto poits that the next of school legade, angle story rear extendi- legade, angle story rear extendi- legade and to floor balcery ing house and detached garage tenden barth side and single south side	Designs and etem (Designs) (EEE Action) (See (EEE Action) (See (EEE Action) (See (EEE Action) (See (EEE Action) (See (EEE Action) (See (EE
23 array 2014 11.3 Source in the second s	Libbran a Chief Executive Castilences by Castilences by Castilences by Castilences by Castilences by Castilences by Castilence Castilences by Lgorxulk LOCAL DEVELOPMENT PLAN TIMETABLE Socials 7 of the Planning Act Narthern Issiang 2011 requires a clouroil to greame, and keap under network a Timetable for the preparation and adoption of the Council's Local Development Plan. On 27th Newmer 2018, Lisburn & Castlereagh City Ocurcil approved its revised Local Development Plan Timetable, which was subsequently agreed by the Department for Infrastructure on 2010 becomeries 2016 in accessrace with Regulation / Arthen Instandy 2015. Usburn & Castlereagh City Council Presby gives notice that the Local Development Plan Timetable is available for public Inspection during mmml office harvas at: Lisburn & Castlereagh City Council Planning Lint City Feadquarters Logan Vallay Island, Lisburn, BT27 4RJ. Copier of the document can be also viewed or downloaded from	Castlereagh City Council Fuil datais of the follo www.planningni.gev by empling planningni.gev by emplication number Planning Portal. APPLCATION NO LADS/2019/0002/F LADS/2019/0002/F LADS/2019/0002/F LADS/2019/0002/F	July, "at the Council Planning Office (Ligany A ReliablemeastFreephagewak, Written comm rin any cerrespondence and nete that all rep LOCATION Approx 32m north west of 125 Comber Rea Hilteronugh Priandr' Schoel Lieburn, 6 Magheraleve Read, 20 Dews Read, Drumbe At lends 350m north west of 146 Saintfield Termick, Lieburn Land Stom east of 111 Tulyrusk Read, Dundred 111 Pord Park Read, Lieburn Land sepasitiv north with all Vallations Read 12 Relivers Advanta, Lieburn Pails: Instants, Kaintfield Read, Approximit	convertisit constraints constrain	NUTROBUSTING AND A CONTRACT AND A CO	Construct red at the construct red at the construct red REAMON research in all at 2000 the REAMON research in all and an all how the REAMON research in a and an all how the REAMON research in a and an all how the REAMON research in the REAMON research in all research in the REAMON research in the REAMON research in the REAMON researc
25 attractions of the 13 Section for the section of the section	Libern & Chief Executive Castilenceph Castilence Castilenceph Castilence Castilen	Castlereagh City Council Ful datais of the follo www.planningri.jev by emailing planningri.jev by emailing Potal. APPLCATION NO LADS/2019/0002/F LADS/2019/0002/F LADS/2019/0002/F LADS/2019/0004/D LADS/2019/0004/D LADS/2019/0004/D	Junk," at the Council Planning Office (Ligany A Glisburnassdressph.govuk, Written comm ri in any cernespendence and nete that all rep LOCATION Approx 32m north west of 125 Comber Rea Hilterorugh Priandr School Lieburn, 6 Magherulave Read, 20 Dave Read, Drumbo At lends 350m north west of 146 Seintfield Tennice, Lieburn Land 60m east of 111 Tulyrusk Read, Dundroo 111 Pord Park Read, Lieburn Land spepariar/ north with all Vallation Read 12 Reithware Avenue, Lieburn 28 Reithware Avenue, Lieburn 29 Reithware Avenue, Lieburn 20 Reithware Avenue, Lieburn	convertisit convertis	NUTLOOSUBTOOLS, GOVUN Is to steev on the Planning Partal by contacting OSE 3550 9530 or in the nost 14 days, Place quote objections, will be posted on the visiting agricultural shed to or in horizultural machinery planting bojthat the near of school liquide, angle shory near extension, partage and tother backory ling a house and defacthed garage tension in sorth side and single garage actinistic micridians sheat pole with infegrated in diver, 4 re explored to school hard pole with infegrated micridians sheat pole with infegrated micridians sheat pole with infegrated	Lister red at the intervent of the (DOTTONE HERADAR) HEEA (INF) HEAA (INF)
ab attraption of subtracts (TWL and b) analysis (TA) Solars (TWL and b) analysis (TWL and the solar) and the solar solar (TWL and the solar) and the solar solar) (TWL and the solar) and the solar) (TWL and the solar) and the solar	Libern & Chief Executive Castilence of the Council www.libiburn.cestGereagh.gov.uk LOCAL DEVELOPMENT PLAN TIMETABLE Socian 7 of the Planning Act Northern Island 2011 requires a Council to grame, and keep under review, a Timetable for the presention and adoption of the Council's Local Development Plan. Do 72th Newment 2018, Libbon A. Costlerenge (CU Council approved its revised Local Development Plan Thindates, which was subsequently agreed by the Department for Infrastructure on 20th December 2018 in accorrance with Regulations Plantmen Island 2018 Development Plan Regulations Plantment Island 2018 Development Plan Regulations Plantment Island 2018 Development Plan Regulations Plantment Island 2018 Inspection during normal office haurs at: Listum A. Castlerenge CIV Council Planning Unit Owich Headguarters Lagen Valley listind. Libbarn, BT27 48L. Copies of the document can be also viewed or downleaded from the Council's website at www.libiburn.astlerengh.gov.uk. A capy can also be obtained by writing to the above address, by emailing Planning/Blaburn.castlerengengh.gov.uk.	Castlereagh City Council Fuil details of the follo www.planningni.gev by empling planningni.gev by emplication number Planning Portal. APPLCATION NO LADS/2019/0002/F LADS/2019/0002/F LADS/2019/0004/0 LADS/2019/0004/0 LADS/2019/0004/0 LADS/2019/0004/F LADS/2019/0010/F	Juk, at the Council Planning Office (Ligarty M Bibbonessterspan, pousik, Written comm r in any cerrespondence and nete that all rep LOCATION Approx 32m north west of 125 Comber Reo Hillstorrough Friend's School Listum, 6 Magherilave Read, 20 Davis Read, Drumbo All lends 350m north west of 146 Seintifield Tampia, Lisbum Land 80m eart of 111 Natyruck Read, Dundred 111 Pont Park Read, Lisbum Lands opposition north of 216 Waterioo Reae Lands opposition Article, Lisbum Public Rotapath, Seintifield Read, Approaches auth of the Journal, Lisbum	convertisit convertis	NUTLOOSUBTOOLS, GOVUN Is to steev on the Planning Partal by contacting OSE 3550 9530 or in the nost 14 days, Place quote objections, will be posted on the visiting agricultural shed to or in horizultural machinery planting bojthat the near of school liquide, angle shory near extension, partage and tother backory ling a house and defacthed garage tension in sorth side and single garage actinistic micridians sheat pole with infegrated in diver, 4 re explored to school hard pole with infegrated micridians sheat pole with infegrated micridians sheat pole with infegrated	Designs and etem (Designs) (EEE Action) (See (EEE Action) (See (EEE Action) (See (EEE Action) (See (EEE Action) (See (EEE Action) (See (EE
ab attemption butters in the source of the second	Libern & Chief Executive Castilences of Castilences of Castilences of Castilences of Castilences of Castilences of Castilences of Castilences of Castilences of Castilences of Castilences of Castilences of Castilence and Castilences of Castilences of Castilences of Castilence of Castilences of the Castilences of Castilences of Castilence approved its revised Local Development Film Timetation, which was able castilences of Castilences of Castilences of Castilence approved its revised Local Development Film Timetation, which was able castilences of Castilences of Castilences (Castilences of the Development Film Timetation, which was able castilences of Castilences of Castilences (Castilences of the Development Film Timetation, which was able castilences of Castilences of Castilences (Northences of the Castilences of Castilences of Castilences (Northences) (Castilences) (Cast	Castlereagh City Council Ful datais of the follo www.planningri.jev by emailing planningri.jev by emailing Potal. APPLCATION NO LADS/2019/0002/F LADS/2019/0002/F LADS/2019/0002/F LADS/2019/0004/D LADS/2019/0004/D LADS/2019/0004/D	Junk," at the Council Planning Office (Ligany A Glisburnassdressph.govuk, Written comm ri in any cernespendence and nete that all rep LOCATION Approx 32m north west of 125 Comber Rea Hilterorugh Priandr School Lieburn, 6 Magherulave Read, 20 Dave Read, Drumbo At lends 350m north west of 146 Seintfield Tennice, Lieburn Land 60m east of 111 Tulyrusk Read, Dundroo 111 Pord Park Read, Lieburn Land spepariar/ north with all Vallation Read 12 Reithware Avenue, Lieburn 28 Reithware Avenue, Lieburn 29 Reithware Avenue, Lieburn 20 Reithware Avenue, Lieburn	convertises convertis	NUTROBUSTION STATES AND ADDRESS AND ADDRES	Control of the second s
ab attractions of the set of the	Libern & Chief Executive Castilence of the Council www.libiburn.cestGereagh.gov.uk LOCAL DEVELOPMENT PLAN TIMETABLE Socian 7 of the Planning Act Northern Island 2011 requires a Council to grame, and keep under review, a Timetable for the presention and adoption of the Council's Local Development Plan. Do 72th Newment 2018, Libbon A. Costlerenge (CU Council approved its revised Local Development Plan Thindates, which was subsequently agreed by the Department for Infrastructure on 20th December 2018 in accorrance with Regulations Plantmen Island 2018 Development Plan Regulations Plantment Island 2018 Development Plan Regulations Plantment Island 2018 Development Plan Regulations Plantment Island 2018 Inspection during normal office haurs at: Listum A. Castlerenge CIV Council Planning Unit Owich Headguarters Lagen Valley listind. Libbarn, BT27 48L. Copies of the document can be also viewed or downleaded from the Council's website at www.libiburn.astlerengh.gov.uk. A capy can also be obtained by writing to the above address, by emailing Planning/Blaburn.castlerengengh.gov.uk.	Castlereagh City Council Ful datais of the follo www.planningri.gov by amaling planningri.gov by amaling planning Parming Potal ApryLaton NO LADS/2019/0002/F LADS/2019/0002/F LADS/2019/0004/0 LADS/2019/0004/0 LADS/2019/0004/0 LADS/2019/0004/0 LADS/2019/0004/F LADS/2019/0004/F	Juk, at the Council Planning Office (Ligar W) disburnessforesphage.uk. White comm if in any cerrespondence and nete that all rep LOCATION Approx 32m north west of 125 Comber Rea Hillistorough Friendri School Listum, 6 Magherilaxe Read, 20 Davis Read, Drumbo All lendri 350m north west of 146 Saintifield Timple, Lisburn Land 60m earl of 11 Tulynurk Read, Durdred 111 Pend Park Read, Lisburn Lands oppolia/ north of 216 Waterioo Read 20 Rathwana, Astrona, Lisburn Public Rotayth, Saintifield Read, Approxima Saintifield Read, Castlereagh Bellast Land adjacent to 128 Ballynahinch Read, Ci	convertise construct any and a second any and a second any	NUTROBUSTION STATES SUBJECT STATES SUBJECT STATES SUBJECT STATES SUBJECT STATES SUBJECT SUBJEC	Control of the second s
ab attraption of subtracts (TWL and b) analysis (TA) Solars (TWL and b) analysis (TWL and the solar) and the solar solar (TWL and the solar) and the solar solar) (TWL and the solar) and the solar) (TWL and the solar) and the solar	Listorn & Chief Executive Castilorappin Castilorappin Castilorappin Castilorappin WWW.IIIsburn.castGreeagth.gov.uk LOCAL DEVELOPMENT PLAN TIMETABLE Socian 7 of the Planning Act Narthern Istand 2011 requires a clouroi to preserve. an Keep under review. a Timetable for the sreparation and adoption of the Council's Local Development Plan. On 27th November 2018, Lisbum & Castlereagth City Council presed the review a Timetable for the sreparation and adoption of the Council's Local Development Plan on 27th November 2018, Lisbum & Castlereagth City Council presed the review a Timetable Requisition Statisment Plan Timetable Requisition Statisment Plan Timetable Beguidation Statisment Plan Timetable Inspection during mmind affice harms at: Lisbum & Castlereagth City Council Reuning units Council's vestality of Council Reuning units Council's vestality of Council Reuning units Council's vestality of the development Plan The Council's vestality of the development Plan Council's vestality of Vestality Social the extensity Council Reuning units Council's vestality of the development The Timetable to addition of the Vestality the development Plan Timetable the Council's vestality Social vestali	Castlereagh City Council Ful datais of the follo www.planningri.gov by amaling planningri.gov by amaling planning Parming Potal ApryLaton NO LADS/2019/0002/F LADS/2019/0002/F LADS/2019/0004/0 LADS/2019/0004/0 LADS/2019/0004/0 LADS/2019/0004/0 LADS/2019/0004/F LADS/2019/0004/F	July, "at the Council Planning Office (Ligarty A Glisbornessffersphare). White comm in any cerrespondence and nete that all rep LOCATION Approx 32m onth west of 125 Comber Rea Hilterongil Priandr School Lieburn, 6 Magheraleve Read, 20 Deve Read, Drumbo At lends 350m onth west of 146 Saintfield Termick, Lieburn Land Stom eart of 111 Tulyrusk Read, Dundrea 111 Parol Park Read, Lieburn Land soperation and read at Waterloo Read 12 Rathwama Avenue, Lieburn Pathis hotgath, Saintfield Read, Appreximile saintfield Read, Saintfield Read, Saintfield Read, Charlon Dathis hotgath, Saintfield Read, Saintfield Read, Charlow Saintfield Read, Saintfield Read,	convertise construct any and a second any and a second any	Unrecession of the Planning Partal y-ornateding 025 8250 9250 or in the next 4 size, Please quote objections, will be posited on the visiting agricultural shed to or of noticultural machinery particle of the next of school liquids, and size and single generge and faither biddony and f	Content of a damage of the content o
Bo interpretent of building in CR. 20 Jacoby 2014 11 30km in The off performant of the second of the second performant of the second of the second renders water methods the second of th	Chief Executive Castlereage Castlereage Castlereage Castlereage Castlereage Castlereage Castlereage Castlereage Castlereage Consol Castlereage Castl	Castlereagh City Council Ful datais of the follo www.planningri.gov by amaling planningri.gov by amaling planning Parming Potal ApryLaton NO LADS/2019/0002/F LADS/2019/0002/F LADS/2019/0004/0 LADS/2019/0004/0 LADS/2019/0004/0 LADS/2019/0004/0 LADS/2019/0004/F LADS/2019/0004/F	July, "at the Council Planning Office (Ligarty A Glisbornessffersphare). White comm in any cerrespondence and nete that all rep LOCATION Approx 32m onth west of 125 Comber Rea Hilterongil Priandr School Lieburn, 6 Magheraleve Read, 20 Deve Read, Drumbo At lends 350m onth west of 146 Saintfield Termick, Lieburn Land Stom eart of 111 Tulyrusk Read, Dundrea 111 Parol Park Read, Lieburn Land soperation and read at Waterloo Read 12 Rathwama Avenue, Lieburn Pathis hotgath, Saintfield Read, Appreximile saintfield Read, Saintfield Read, Saintfield Read, Charlon Dathis hotgath, Saintfield Read, Saintfield Read, Charlow Saintfield Read, Saintfield Read,	convertise c	Unrecession of the Planning Partal y-ornateding 025 3250 9250 or in the next 14 days, Please quote objections, will be posited on the visiting agricultural shed to of noticultural machinery partage and the next of school lapade, angle shorp var extension, or garde and test the next of school lapade, angle shorp var extension, or school and test the next of school lapade, angle shorp var extension accident sheat pole with infegrated m dista, Are explored tradhed partage ming agrees accident the fuel with infegrated m dista, Are explored tradhed m dista, Are explored	Control for the second
Be attenden of burgers of the set 20 attenden of burgers of the set 20 attende of 20 attendes of the set performant of the set of the performant of the set of the renden vanishing burgers of renden vanishing	Listorn & Chief Executive Castilorappin Castilorappin Castilorappin Castilorappin WWW.IIIsburn.castGreeagth.gov.uk LOCAL DEVELOPMENT PLAN TIMETABLE Socian 7 of the Planning Act Narthern Istand 2011 requires a clouroi to preserve. an Keep under review. a Timetable for the sreparation and adoption of the Council's Local Development Plan. On 27th November 2018, Lisbum & Castlereagth City Council presed the review a Timetable for the sreparation and adoption of the Council's Local Development Plan on 27th November 2018, Lisbum & Castlereagth City Council presed the review a Timetable Requisition Statisment Plan Timetable Requisition Statisment Plan Timetable Beguidation Statisment Plan Timetable Inspection during mmind affice harms at: Lisbum & Castlereagth City Council Reuning units Council's vestality of Council Reuning units Council's vestality of Council Reuning units Council's vestality of the development Plan The Council's vestality of the development Plan Council's vestality of Vestality Social the extensity Council Reuning units Council's vestality of the development The Timetable to addition of the Vestality the development Plan Timetable the Council's vestality Social vestali	Castlereagh City Council Fuil datais of the follo www.planningni.jev by emailing planningri.jev by emailing Portal. APPLCATION NO LADS/2019/0002/F LADS/2019/0002/F LADS/2019/0002/F LADS/2019/0002/F LADS/2019/0004/D LADS/2019/0004/D LADS/2019/0004/F LADS/2019/0010/F Re-advertisements LADS/2018/04/79/F	July, at the Council Planning Office (Ligar Work) RisburnassStrasph.govuk, Written comm if in any cerrespondence and nete that all rep LOCATION Approx.22m and the vest of 125 Comber Real Hilsbornugh Privati's School Listum, 6 Magheralave Read, 20 Dows Read, Drambo All lands: 350m onth west of 146 Seintfield Temple, Lisburn Land Som north west of 146 Seintfield Temple, Lisburn Land Sopositol, north vest of 214 Waterloo Road, 11 Pard Park, Read, Lisburn Pathie North, Saintfield Read, Approxime Seintfield Read, Catalenceph Bellast Land atom to 128 Ballynahinker Read, Dum Seitast	convertisit converti convertisit	Unrecession of the Planning Partal y-ornaticing 025 8250 9250 or in the next 14 size, Please quote objections, will be posited on the visiting agricultural shed to or of horticultural machinery particle and the next of school liquide, and the first balancey liquid ahouse and deflacthed garage lensize in arch side and single garage actinistio and that furthers on balance (and deflacthed garage lensize in arch side and single garage actinistio and deflacthed garage lensize in arch side and single garage actinistio and deflacthed garage lensize in arch side and single garage actinistio and deflacthed garage lensize in arch side and single garage actinistio and deflacthed garage lensize in arch side and single garage actinistio and deflacthed garage actinistio actin	Control for the second
ab attention of burgers and 20 attention of burgers and 20 attention of the states of the performance of the performance of the	Chief Executive Castlereage Castlereage Castlereage Castlereage Castlereage Castlereage Castlereage Castlereage Castlereage Consol Castlereage Castl	Castlereagh City Council Fuil datais of the follo www.planningni.jev by emailing planningri.jev by emailing Portal. APPLCATION NO LADS/2019/0002/F LADS/2019/0002/F LADS/2019/0002/F LADS/2019/0002/F LADS/2019/0004/D LADS/2019/0004/D LADS/2019/0004/F LADS/2019/0010/F Re-advertisements LADS/2018/04/79/F	July, at the Council Planning Office (Ligar Work) RisburnassStrasph.govuk, Written comm if in any cerrespondence and nete that all rep LOCATION Approx.22m and the vest of 125 Comber Real Hilsbornugh Privati's School Listum, 6 Magheralave Read, 20 Dows Read, Drambo All lands: 350m onth west of 146 Seintfield Temple, Lisburn Land Som north west of 146 Seintfield Temple, Lisburn Land Sopositol, north vest of 214 Waterloo Road, 11 Pard Park, Read, Lisburn Pathie North, Saintfield Read, Approxime Seintfield Read, Catalenceph Bellast Land atom to 128 Ballynahinker Read, Dum Seitast	convertises convertis	NUTROBUSTION STATES SUPPORT STATES SUPPORT STATES SUPPORT STATES SUPPORT SUPPO	Description of the second
ab anterprint planets (2014) ab anterprint of balance is of the performant of the second of the second performant of the second of the second render watching balance is of the performant of the second of the second render watching balance is of the render watching balance is of the balance is of the second of the second of the balance is of the second of the second of the second of the balance is of the second of the second of the second of the second of the balance is of the second of the second of the second of the balance is of the second of	Chief Executive Castlereage Castlereage Castlereage Castlereage Castlereage Castlereage Castlereage Castlereage Castlereage Consol Castlereage Castl	Castlereagh City Council Fuil datais of the follo www.planningni.jev by emailing planningri.jev by emailing Portal. APPLCATION NO LADS/2019/0002/F LADS/2019/0002/F LADS/2019/0002/F LADS/2019/0002/F LADS/2019/0004/D LADS/2019/0004/D LADS/2019/0004/F LADS/2019/0010/F Re-advertisements LADS/2018/04/79/F	July, at the Council Planning Office (Ligar Work) RisburnassStrasph.govuk, Written comm if in any cerrespondence and nete that all rep LOCATION Approx.22m and the vest of 125 Comber Real Hilsbornugh Privati's School Listum, 6 Magheralave Read, 20 Dows Read, Drambo All lands: 350m onth west of 146 Seintfield Temple, Lisburn Land Som north west of 146 Seintfield Temple, Lisburn Land Sopositol, north vest of 214 Waterloo Road, 11 Pard Park, Read, Lisburn Pathie North, Saintfield Read, Approxime Seintfield Read, Catalenceph Bellast Land atom to 128 Ballynahinker Read, Dum Seitast	convertises convertise	NUTROBUSTOR SUPPORT AND A SUPP	Description of the second
b) and provide the set of the set	Chief Executive Castlereage Castlereage Castlereage Castlereage Castlereage Castlereage Castlereage Castlereage Castlereage Consol Castlereage Castl	Castlereagh City Council Ful datais of the follo www.planningri.gov by amaling planningri.gov by amaling planningri.gov by amaling planning for LADS/2019/0002/F LADS/2019/0002/F LADS/2019/0002/F LADS/2019/0002/F LADS/2019/0002/F LADS/2019/0002/F LADS/2019/0002/F LADS/2019/0010/F LADS/2019/0010/F LADS/2019/0010/F LADS/2019/0010/F LADS/2019/0010/F	July, at the Council Planning Office (Ligarty Media) (Bisburnesstersen, Jayouk, Witten comm ri in any cerrespondence and nete that all rep LOCATION Approx 32m north west of 125 Comber Rea Hillstornugh Friendr School Librum, 6 Magherelize Read, 20 Davis Read, Drumbo At lender 350m north west of 146 Saintfield Timple, Libbur Land Som Read, Drumbo Land Som Read, Libbur Land speelation north of 216 Watchioo Rose 111 Pend Park Read, Libbur Public Roburth, Saintfield Read, Approxima Saintfield Read, Castlercegh Bellast Land adjacent to 128 Balynahinch Read, Dum Bellast 40 Old MII Heights, Hilaborough	convertises convertise	Unrecession of the Planning Partial by contracting 025820 9250 or in the next 4 size, Please quote objections, will be posited on the visiting agricultural shed to a of horticultural machinery ming to split at the next of school liquids, single sizery rear extension, a parking and list floor bidcory liquid a house and deflacthod garage tension in orth size and single south size garage actionsion microbia street pole with infegrated on Sizer (and motions on the Sizer Vizio 1001277/; be 600W what turbines on ming admeters with 1 Ne misseer and Sizer of american tension in actions physical sizery tension misseer and Sizer real sizery tension of admeters with 1 Ne misseer and Sizer real sizery tension in actions they existery tension actions a surroom. Ne action what with ne of ameters ten a size of an actions to the be a dia very tensions to the and area and exercitions.	Control terms of a deministry of a deministry of a deministry of a deministry of the
ab attention of building in CR. 30 attention of building in CR. 31 attenty 21 at 30 ben in the performant of the second of the second performant of the second of the second performant of the second of the second renders within the second of the second renders within the second of the second attention of the second of the second of the second of the second attention of the second of	Chief Executive Castlereage Castlereage Castlereage Castlereage Castlereage Castlereage Castlereage Castlereage Castlereage Consol Castlereage Castl	Castlereagh City Council Full datais of the follo www.planningril.gov by annihing Potal Hamiling Potal LADS/2018/0007/F LADS/2019/0003/F LADS/2019/0003/F LADS/2019/0003/F LADS/2019/0003/F LADS/2019/0004/0 LADS/2019/0004/0 LADS/2019/0004/F LADS/2019/0004/F LADS/2019/0011/F Re-advertisements LADS/2018/1479/F LADS/2018/1479/F	July, at the Council Planning Office (Ligar W) disburness affects planovik. Within comm if a any cerrespondence and note that all rep LOCATION Approx 32m north west of 125 Comber Rea Hillistorough Friend: School Librum, 6 Magherilave Read, 20 Davis School Librum, 6 Magherilave Read, 20 Davis School Librum, 6 Magherilave Read, 20 Davis Read, Drumbo Lands School Librum, 6 Magherilave Read, 111 Pont Park Read, Durbon Lands apposition on the vest of 146 Saintfalds 111 Pont Park Read, Librum Public Totapath, Calutorum Public Totapath, Saintfald Read, Approxima Saintfald Read, Castlereagh Belast Land adjacent to 128 Ballynahinch Read, Dur Baltat 40 Old Mill Heights, Hilaborough Land behveen 245 and 251 Hilhall Read, Librum	very disk very very very very very very very very	Aurneos Veregel, govuk is to view on the Planning Partal y controlling to 2509 8500 or is the next 14 days. Place quite objections, will be posted on the advection, will be posted on the advection, will be posted on the advection and the next of school lapse, angle story rear extension. Ing advecting advecting and places angle story rear extension advecting advecting advecting places angle story rear extension advecting advecting places angle story rear extension advecting advecting places angle story rear extension advecting advecting places and detached garage extension advecting advecting places and detached garage extension advecting advecting places and detached garage extension advecting places and detached garage extension and detached yarage extension inter dameters advecting advecti	Control terms of a deministry of a deministry of a deministry of a deministry of the
Be attractive during to the set of a search of a 11 Source for the set of a search of a 11 Source for the set of the set of the set of the rendre vanishing to white it is the white it is the rendre set of the rendre of the rendre set of the rendre set of the set of the rendre set of the rendre to the rendre set of the rendre set of the set of the rendre set of the rendre to the rendre set of the rendre set of the rendre set of the rendre set of the rendre set of the rendre set the rendre set of the set of the rendre set of the rendre set of the rendre set the rendre set of the set of the rendre set of the rendre set of the set of the rendre set of the rendre set of the set o	Chief Executive Castlereage Castlereage Castlereage Castlereage Castlereage Castlereage Castlereage Castlereage Castlereage Consol Castlereage Castl	Castlereagh City Council Ful datais of the follo www.planningri.gov by amaling planningri.gov by amaling planningri.gov by amaling planning for LADS/2019/0002/F LADS/2019/0002/F LADS/2019/0002/F LADS/2019/0002/F LADS/2019/0002/F LADS/2019/0002/F LADS/2019/0002/F LADS/2019/0010/F LADS/2019/0010/F LADS/2019/0010/F LADS/2019/0010/F LADS/2019/0010/F	July, at the Council Planning Office (Ligarty Media) (Bisburnesstersen, Jayouk, Witten comm ri in any cerrespondence and nete that all rep LOCATION Approx 32m north west of 125 Comber Rea Hillstorough Friendr School Liburn, 6 Magherelize Read, 20 Davis Read, Drumbo At lender 350m north west of 146 Saintfield Timple, Libburn Land Stom and with Liburn, 8 Magherelize Read, 111 Port Park Read, Libburn Land speaktor north of 216 Watchion Reas 112 Port Park Read, Libburn Pasiti Hotgath, Saintfield Read, Approxima Saintfield Read, Castlercegh Bellast Land adjacent to 128 Balynahinch Read, Dum Bellast 40 Old MII Heights, Hilaborough	convertises convertise	Aurnebes Vereegeb, gewunk is to view on the Planning Partal , by connucting 02 3520 3530 or 3500 sectors view of the Planning Partal , by connucting 02 3520 3530 or 3500 sectors will be posted on the visiting agricultural shed to a of hoticultural machinery phing to pitch at he ne of school faces, angle story var extension of partage and telfached garage faces, angle story var extension of partage and telfached garage telesion to north side and single south side garage extension anders, for equipment cabrels todays of the equipment cabrels today of ageneric parage mitted daments and of an exciting the story offer providing a surrorem. John of the offer offer offer offer pito alle of an exciting the story vision in the damenter pito alle of an exciting the story vision (amend work) hit mitted and an exciting the story pito alle of an exciting the story pito alle of an exciting the pito alle offer offer offer offer pito alle offer offer offer pito alle offer offer offer pito alle offer offer offer pito alle alle excited the number labor.	Control (HEAAA), 1963 In the second of the
ab attractions of the provide states in the solution of the states in the provide states in the states in the provide states in the states in the provide states in the states in the restription and base in the restription of the restription and bases in the restription of the restription and bases in the restription of the restription and the restription of the restription of the restription of the restription of the restription of the restription of the restription of the restription of restription of restription of restription of restription of restription of restription of restription of restription of restription restription of restription of restription rest	Chief Executive Castlereage Castlereage Castlereage Castlereage Castlereage Castlereage Castlereage Castlereage Castlereage Consol Castlereage Castl	Castlereagh City Council Ful datais of the follo www.planningri.jev by emailing planningri.jev by emailing intervent Planning Portal. APPLICATION NO LADS/2019/0002/F LADS/2019/0002/F LADS/2019/0002/F LADS/2019/0002/F LADS/2019/0002/F LADS/2019/0002/F LADS/2019/0002/F LADS/2019/0002/F LADS/2019/00011/F Re-advertisements LADS/2018/011/F Re-advertisements LADS/2018/011/F Re-advertisements LADS/2018/011/F Re-advertisements LADS/2018/011/F Re-advertisements LADS/2018/011/F Re-advertisements LADS/2018/011/F Re-advertisements LADS/2018/011/F Re-advertisements LADS/2018/011/F Re-advertisements LADS/2018/011/F Re-advertisements LADS/2018/011/F Re-advertisements LADS/2018/011/F Re-advertisements LADS/2018/011/F	July, at the Council Planning Office (Ligarty Media) with any cerrespondence and nete that all rep LOCATION Approx 32m north west of 125 Comber Real Hillstorough Friendri School Librum, 6 Magherelizes Read, Prindri School Librum, 6 Magherelizes Read, 20 Davis Read, Drumbo At lendri 350m north west of 146 Saintifield Timple, Libbum Land Stom and with all regulations for 111 Port Park Read, Librum Land soperation north of 21 A Wathrides Road, 210 Rathwana Astrona, Librum Public Road, Castlercegn Bellast Land adjacent to 128 Ballynahinch Read, Dum Saintifield Read, Castlercegn Bellast Land adjacent to 128 Ballynahinch Read, Dum Bellast 40 Old Mill Heights, Hilaborough Land behveen 245 and 251 Hillhall Read, Dum Bellast	very disk very very very very very very very very	Aurneos Veregel, govuk is to view on the Planning Partal y controlling to 2509 8500 or is the next 14 days. Place quite objections, will be posted on the advection, will be posted on the advection, will be posted on the advection and the next of school lapse, angle story rear extension. Ing advecting advecting and places angle story rear extension advecting advecting advecting places angle story rear extension advecting advecting places angle story rear extension advecting advecting places angle story rear extension advecting advecting places and detached garage extension advecting advecting places and detached garage extension advecting advecting places and detached garage extension advecting places and detached garage extension and detached yarage extension inter dameters advecting advecti	Control (16) Addy 163 (Control (16) Addy 163 In Control (16) Addy 16
ab anterprint during the transformer of the second of the second during the second d	Utsign at Castilwappin Chief Executive Www.linkburn.cost.64+ea.ph.gov.uk LCAL DEVELOPMENT PLAN TIMETABLE Socian 7 of the Planning Act Northern Island 2011 requires a Court of sprage, and keep under review, a Timeshells for the preparation and astroption of the Court I Local Development Plan On 27th Newmet 2018. Libban Ac Sociationage (DV Dourcil approved its revised Local Development Plan Timeshea, which was abborgoment Plan Timeshea Regulation of the Planning Local Development Plan Regulation of Norther Velopment Plan Regulation activitienega Chy Couroll Planning Unit Owich Headganters Logen Velopment Plan Timesheareagh, gov.uk. A copy con also be abband by writing to the above softrest, by enalting Hataming@libburn.comestersagh, gov.uk. A copy con also be abband by writing to the above softrest, by enalting Hataming@libburn.comestersagh, gov.uk. A copy con also be abband by writing to the above softrest, by enalting Hataming@libburn.comestersagh, gov.uk. A copy con also be abband by writing to the above softrest, by enalting Hataming@libburn.comestersagh, gov.uk or by Hilaphoning (28 250 2520 2520. Distiness Equipment Business Equipment Coless Velopment Coless Abbactors Station Coless Abbactors Distiness For Office conteens & bistors Station Coless Abbactors	Castlereagh City Council Full datais of the follow www.planningri.jew by emailing planningri.jew by emailing planningri.jew by emailing planning Planning Portal. APPLCATION NO LADS/2019/0002/F LADS/2019/0002/F LADS/2019/0003/F LADS/2019/0006/RM LADS/2019/0006/RM LADS/2019/0006/R LADS/2019/0006/F Re-advertisements LADS/2018/1230/F LADS/2018/1230/F LADS/2018/1230/F LADS/2018/1230/F LADS/2018/1230/F LADS/2018/1230/F LADS/2018/1230/F LADS/2018/1230/F LADS/2018/1243/F LADS/2018/1243/F LADS/2018/1243/F LADS/2018/1243/F	July, at the Council Planning Office (Ligar W) disburness affects planovik, Witten comm if a any cerrespondence and note that all rep LOCATION Approx 32m north west of 125 Comber Rea Historrough Friend' School Libburn, 6 Magherilave Read, 20 Davis Read, Drumbo All hands 350m onth west of 146 Semifield Temple, Libburn Land Sponson exite west of 146 Semifield Temple, Libburn Autor 111 Pond Park Read, Libburn Pasiti Fotopath, Schriftleid Read, Approxima Pasiti Fotopath, Schriftleid Read, Approxima Samifield Read, Castlereagh Belast Land appoint nerth of 32 Duniedy Read, Dunied Belast 40 Old Mill Heights, Hilsborrough Land between 245 and 251 Hillhall Read, Lib Parsonal	versuelist v	Purneos Vereageb.gov.uk Is to stev on the Planning Partial So vorticulary By 2509 9530 or is the next 14 days.Place quate objections, will be posted on the disting agricultural shed to so of hoticultural machinery phrage optical the next of school lagade, angle story rar extinaten, parage and tetface days prove and defacthed garage bases of the defacthed garage bases of the defacthed defacthed defacthed garage bases of the defacthed defacthed defacthed garage bases of the defacthed defacthed defacthed defacthed garage bases of the defacthed defacthed defacthed defacthed defacthed garage bases of the defacthed defacthed defacthed defacthed defacthed defacthed defacthed defacthed defacthed d	California data (control (HLACK)) (sis) In the second of the second of the RAMICE Observation of the second of the rest and should be the second of the rest and should be the second of the rest and second of the second of the rest and second of the second of the rest and second of the second of the rest of the second of the rest of the r
ab attraption of builting in CRC. 30 analy 21% at 13 Sum in First 30 analy 21% at 13 Sum in First bit for an analysis of the set of the restrict rate of the sector restrict rate of the sector restrict rate of the sector rate of the set of the sector rate of the sector rate of the restrict rate of the sector rate of the sector rate of the restrict rate of the sector rate of the sector rate of the sector rate of the sector rate of the sector restrict rate of the sector rate of the se	Utsign at Castilwappin Chief Executive Www.linkburn.cost.64+ea.ph.gov.uk LCAL DEVELOPMENT PLAN TIMETABLE Socian 7 of the Planning Act Northern Island 2011 requires a Court of sprage, and keep under review, a Timeshells for the preparation and astroption of the Court I Local Development Plan On 27th Newmet 2018. Libban Ac Sociationage (DV Dourcil approved its revised Local Development Plan Timeshea, which was abborgoment Plan Timeshea Regulation of the Planning Local Development Plan Regulation of Norther Velopment Plan Regulation activitienega Chy Couroll Planning Unit Owich Headganters Logen Velopment Plan Timesheareagh, gov.uk. A copy con also be abband by writing to the above softrest, by enalting Hataming@libburn.comestersagh, gov.uk. A copy con also be abband by writing to the above softrest, by enalting Hataming@libburn.comestersagh, gov.uk. A copy con also be abband by writing to the above softrest, by enalting Hataming@libburn.comestersagh, gov.uk. A copy con also be abband by writing to the above softrest, by enalting Hataming@libburn.comestersagh, gov.uk or by Hilaphoning (28 250 2520 2520. Distiness Equipment Business Equipment Coless Velopment Coless Abbactors Station Coless Abbactors Distiness For Office conteens & bistors Station Coless Abbactors	Castlereagh City Council Full datais of the follo www.planningril.gov by amaling planningril.gov by amaling planning Planning Potal LADS/2019/0007/F LADS/2019/0003/F LADS/2019/0003/F LADS/2019/0003/F LADS/2019/0003/F LADS/2019/0003/F LADS/2019/0003/F LADS/2019/0003/F LADS/2019/0003/F LADS/2019/0011/F Re-advertisements LADS/2018/1473/F LADS/2018/1473/F LADS/2018/1473/F	Location Constitution of the Classifier of the C	convertise c	Purneos Vereageb.gov.uk Is to stev on the Planning Partial So vorticulary By 2509 9530 or is the next 14 days.Place quate objections, will be posted on the disting agricultural shed to so of hoticultural machinery phrage optical the next of school lagade, angle story rar extinaten, parage and tetface days prove and defacthed garage bases of the defacthed garage bases of the defacthed defacthed defacthed garage bases of the defacthed defacthed defacthed garage bases of the defacthed defacthed defacthed defacthed garage bases of the defacthed defacthed defacthed defacthed defacthed garage bases of the defacthed defacthed defacthed defacthed defacthed defacthed defacthed defacthed defacthed d	Content (HAAR), rest (content (HAAR), rest has incur of a two HEREF HAAR), rest HAAR), rest
ab attention of burgers and 32 analysis of 13 Source in the set of the set of the set of the set performant of the set of the set renders wanted means that the set of the renders wanted means that the set of the renders wanted means that the renders wanted means that the compared wanted means that the compared wanted means that the compared m	Chief Executive Castlereage Castlereage Castlereage Castlereage Castlereage Castlereage Castlereage Castlereage Castlereage Consol Castlereage Castl	Castlereagh City Council Full datails of the follow www.planningri.jew by emailing planningri.jew by emailing planningri.jew by emailing planning planning heat statements in the statements LADS/2019/0002/F LADS/2019/0002/F LADS/2019/0003/F LADS/2019/0006/RM LADS/2019/0006/RM LADS/2019/0006/R LADS/2019/0006/F Re-advertisements LADS/2018/1230/F LADS/2018/1230/F LADS/2018/1230/F LADS/2018/1230/F LADS/2018/1230/F LADS/2018/1230/F LADS/2018/1230/F LADS/2018/1230/F LADS/2018/1230/F LADS/2018/1230/F LADS/2018/1243/F LADS/2018/1243/F LADS/2018/1243/F	Luck, at the Council Planning Office (Ligar W Wilstomeast Prespection of the Council Planning I narry cerrespections and note that all rep LOCATION Approx 32m north west of 125 Comber Rea Hillstomogin Friend's School Libburn, 6 Magherilave Read, 20 Davis Read, Drumbo All Indri 350m onth west of 146 Samifield Temple, Libburn Land Sponsoft west of 146 Samifield Temple, Libburn Land Sponsoft Archive 214 Waterloo Rose 111 Pond Park Read, Libburn Public Hotpath, Samifield Read, Approxima Samifield Read, Castlerage Bellast Land adjacent to 128 Ballynahinch Read, Duri Baltat 40 Old Mill Heights, Hilaborough Land between 245 and 251 Hillhall Read, Duri Satifield Read, Castlerage Bellast Land Sponsoft Planning Read, Duri Baltat 40 Old Mill Heights, Hilaborough Land Sponsoft Planning Read, Duri Baltat 40 Did Mill Heights, Hilaborough Land Sponsoft Planning Read, Duri Baltat 40 Did Mill Heights, Hilaborough Land Sponsoft Planning Read, Duri Baltat 40 Did Mill Heights, Hilaborough Mart Mart 1 DOT, Baseth & Baltat Charles Read, Charles Read, Duri Mart Mart 1 DOT, Baseth & Baltat Charles Read, Charles Read, Duri Mart Mart 1 DOT, Baseth & Baltat Mart Mart 1 DOT, Baseth & Baltat	versuelist v	Purneos Versegab.gov.uk Is to view on the Planning Partail So ventrating to 2500 9530 or is the next 14 days.Place quate objections, will be posted on the vising agricultural shed to so in hotous the avent schedel agradge and the next of the next of schedel agradge and the fact has a single story rear addresses parage and the fact has a single story rear addresses parage and the fact has a single south side garage and the fact has a single south side garage and detached garage and the face has single south side garage and detached garage and the face has single south side garage and detached garage and a single story rear addresses parage and detached garage and the face has with integrated m diskes. A to explorer cabned south side garage and a dard a single story rear addresses parage and a dard sched with integrated m diskes. A to explorer cabned south side garage and detached garage and a dard a dard side and a dard a dard sched lameter bite provide a surreen, and addresses in the dard sched and addresses in the dard schede bite add elever in the meter dard schede bite addresses bite addresses bite addresses bite addresses bite addresses bite addresses bite addresses bite addresses bite addresses bite addresses bite addresses bite addresses bite addresses bite addresses bite bite addresses bite addresses bite bite addresses bite addresses bite bite addresses bite bite addresses bite bite bite addresses bite bite bite bite bite bite bite bite	Content for the definition of the content of the co

Timetable Revision 2 - 1st Advertisement (22nd January 2021) Belfast Telegraph Friday January 22 2021

Classifieds 30

Public Notices		Pla Ap	anning oplicati	ons			Belfast City Counce	
City Council www.life The following documents are with the rolevant logislation of 1 LOCAL DEVELOPMENT PLAN Section 7 of the Planning Act (W to prepare, and keep under revi responsion of the	outlined below: I TIMETABLE II) 2011 requires a Council iew, a timetable for the	NI Plann assist y Anyone your co includin	ing Portal website at: www ou. wishing to make a represe mments, however there n	y diseat to the public however full details of the following wplanningnigoruuk if you are unable to access the NI Plan sensition on a publication should where possibl any be delays in processing these. Please quote the app ed on www.planningnigoruuk	ning Portal	piease email us at plannin email to planning@belfas	g@belfastcitygovuk or call 028 9050 0510 and we will toitygovuk within the next 14 days. You can also post	
Development Plan. On 15th December 2020, Lisbu				ern ireland) 2011 ronmental Impact Assessment) Reg	ulatio	ns (Northern Ire	land) 2017	
gave approval for a revision to i				mination of Environmental Impact Assessm			-	
Plan Timetable, which was sub: Department for Infrastructure o accordance with Regulation 8 o	n 18th December 2020 in If the Planning	and all n	naterial considerations as	ed that the EIA application detailed below should be appr set out in the planning report.	oved (subje	et to conditions). This dec	ision has been reached taking account of planning pol	
(Local Development Plan) Regu				posal Non of conditions 2 locational of words, statements 2 food of	on the us	n datallal Elambana'ii	and a state of the state of the set of the state of the s	
2 STATEMENT OF COMMUNITY Section 4 of the Planning Act (N a statutory duty on Councils to	lorthern Ireland) 2011 places	2020/	Embankment and deta	ation of conditions 2 (method of works statement), 3 (road o ink) of planning permission LA04/2015/0405/F to enable th ssing on Ormeau Embankment and associated works, Phas	e developn	nent to be delivered in two	phases. Phase 1 will be the construction of the toucan	
Community Involvement (SCI) for		The dete	armination can be viewed or	n the NI Planning Portal www.planningni.gov.uk via the applicati	ion referenc	e number above.		
n accordance with Regulation (Community Involvement) Regu	7 of the Planning (Statement	New a	applications for Be	lfast area				
Lisburn & Cestlereagh City Cou		Арр	Location	Proposal (in brief)	App	Location	Proposal (in brief)	
the publication of a revision to i residents, businesses and other can become involved in the play	r interested parties in the area	1858/F	Hilview Rotall Park, Crumin Rd	18 social housing units comprising two terraces, associated car parking, gardens, landscaping, site access and all other site works	0059/F	Lands including all footpaths from 246 to 322 Donegall Rd and	Donegail Rd Bridge Environmental Improvement Public Realm Scheme consisting of new landscaping works including natural stone paving and soft	
The revision relates to the inclu	sion of a consultation on	2588/F	36 Knockbreda Pk	2 storey side and rear extension with rear balcony		. Beifast, and shopfronts of the retail units within the same area	landscape features. Shop front improvements will include installation of new or refurbishment of exist	
focussed changes to ensure the soundness of the draft Plan Stra submission to the Department f	ategy are addressed before		Lamh Dhearg CLG, 168 Upper Springfield Rd	Construction of spectators stand with 253 seats, 2 wheelchair spaces and associated access facilities			shopfront security roller shutters, renewal of shopf wall dressings, rairwater goods and installation of r strip LED down-lighting	
Independent Examination.	or initiastructure to cause an	2528/F	Adjacent to 14 Edenvale Cres	Construction of 2 apartments with front and rear garden and 2 parking spaces with new access from Edenvale Pk	0050/7	Area of pavement	Ticket vending machine with electrical feeder pillar bi	
The aim of the SCI is to ensure community have full opportunity	y to contribute to the planning	2635/F	Lisnasharragh Primary and Special Education Needs School, Tudor Dr	Single storey extension with associated site works	00507	adjacent to 19 Donegal Square East		
rocess from an early stage. The SCI explains who, when ind how you can get involved in the production of Lisburn & Castlereagh City Council's new Local Development Plan and	n the production of Lisburn &	2637/F	Cregagh Primary School, Mount Merrion Ave	Single storey stand-alone building and associated site works	0061/F	Area of pavement adjacent to number 12-15 Donegall Square	Ticket vending machine with electrical feeder pillar bo and canopy	
ow to comment on planning a isburn & Castlereagh hereby g levelopment Plan Timetable an	pplications. gives notice that both its Local	0011/F	Sa Lockview Rd	Non compliance with Condition 2 of planning permission 2/2013/02/1/F to permit fried food to be produced on the premises and associated extension of existing extraction system ductorix at near of premises	0066/F	West Area of pavement adjacent to Castlecourt Shopping Centre, Royal	Ticket vending machine with electrical feeder pillar be and canopy	
in request in writing from:		0021/F	28 Marguerite Pk	Single storey rear extension	-	Shopping Centre, Koyai Ave		
isburn & Castlereagh City Cou		0029/F	72 Serview Dr	2 storey rear extension	0068/F	Area of pavement	Ticket vending machine with electrical feeder pillar be	
fanning Unit, Civic Headquarte agan Valley Island, Lisburn BT	27 4RL	0030/F	29 Casaeldona Pk	Part 2 storey and single storey rear extensions (Retention of amendments to original approval LA04/2008/1522/F)		adjacent to 3 Upper Queen St	and canopy	
Copies of these documents can		0031/F	22 Sunningdale Pk	2 storey side extension	0069/F	Footpath approx. 26m North of Howard St	20m high HE Apollo Streetworks pole with 6 antenna, equipment cabinets and 1 electrical meter cabinet	
ownloaded from the Council's website at www.lisburncastiereagh.gov.uk, Copies can also be		0032/F	13 Earlswood Rd	2 storey rear extension		North of Howard St. South, Ormeau Rd	equipment, dabinets and 1 electrical meter cabinet	
blained by writing to the above mailing planning@lisburncas	e address,		74a Shandon Pk	Single storey rear extension with flat roof, rooflight and glass patio doors and windows brick to match existing	0071/F	Area of pavement adjacent to 6-10	Ticket vending machine with electrical feeder pillar b and canopy	
elephoning 028 9250 9250.		0036/E	5 Kensington Dr	Single storey rear extension	1	Donegall Square East		

Timetable Revision 2 - 2nd Advertisement (29th January 2021) ⁽³⁾ Classifieds

Belfast Telegraph Friday January 29 2021

TENDER OPPORTUNITY New to view this week All tender appartunities are available to view and can be downloaded under current apportunities at www.e-sourcingni.bravesolution.co.uk	Mr David Burns Lations & Chief Executive Chief Executive Chief Executive www.lisburnesstieresgh.gov.uk The following decuments are updated in accentance	Lisburn & Planning Applications Castleragh www.lisburneastieragh.gov.
T331/33 Reprocessing - Recycling of Materials from MEA Household Recycling Centre's (HRC) (01/04/2021 kd.) (02/04/2021 kd.) (03/04/2021 kd.)	with the relevant tripication outlined below: 1 LOAL DEPLOPMENT PLAN THATERALE Section 7 of the Planning Act (N) 2011 requires a Council to preparat, and Adeption of the Ostunci's Local Development Plan. On 15th December 2020, Lisbum & Castlereigh City Council gave approval for a revision to its Local Development Plan. Timetabe, which was subsequently appred by the Development Plan. The Deputy of the Planning Act (Northern Healting) Local Development Plan, Regulations of the Planning Local Development Plan, Regulations (N) 2015. 2 STATEMENT OF COMMUNITY INVOLVEMENT Exercisions with Regulations of the Planning Act Community Involvement (SGI) (Plan Examined for Listense In accretiance with Regulation 7 of the Planning Statement of Community Involvement Regulation 7 of the Planning Statement of Community Involvement Regulation 7 of the Planning Statement of Community Involvement Regulation 7 of the Planning Statement (2011) Examples (Planning 2015), Planning Internet 2020.	Listerin A. Carrier Council Listerin A. Carrier Council Fiscal Accessment (Council Fiscal Accessment) Accessment (Council Fiscal Acces
HOTICE TO SULDING & GIVIL ENGINEERING CONTRACTORS GREENING FC. Invites trenders fram experiment Resolutions of a new 100-easter Grandstand and ancillary works all Greenistication Facubal (Club, Glenkeen Avenue, Greenistiand, Co. Activit. The estimated cost of the project lar 556,000 ex. WZ. Works must commonce or all no site/stan at bit Match 2021. Terders documents may be obtained on regular at hind®bearleyengineers.com Tenders are to be returned by e-mail to the address above by no later than 28th February 2021. Greg Exelsy Consulting Ltd Cred & Structurel Tenjeners	Listen & Cartereigh Chy Council hereby give notice of the publication of a revision to be 300 which redu aut here residents, businesses and other interested parties in the area, can become involved in the planning process. The revision relates to the inclusion of a consultation on focused changes to ensure that also a impacting upon the soundness of the dirt Rais Strategy an addressed before submission to the Department for Infrastructure to cause an Inferpendet Examination. The aim of the SCI is to ensure that all sections of the community have all departurity to excise an and here to community have all departurity to excise an and here you can early stage. The SCI explains who, when and here you can get invested in the production of Listen & Carteresign City Council's new Local Development Plan and here to comments on planning applications. Listen & Carteresigh hereby gives notice that beth if to Local Development Plan Timetatie and SCI are available online or an request in which instructures.	Indiscoping and planting: and query restoration Full stratu at the following planning application including plant, maps and creatings are available to view an the Planning Partial www.statenthipsi.gov.sk. at the Council Planning Planting Pla
Belfast Tenders	Planning Unit, Civic Headquarters Lagan Valley Island, Libburn BT27 4RL Copies of these documents can also be viewed or dewnloaded from the Council's website at www.libburneastierreagt.gov.kc. Copies can also be obtained by writing to the above address.	L005/0021/0076/F Between 56 and 58 Salinderny Rast, Lidoum Orange of house type than that previously opproved under L005/2013/03404/7 L005/2012/10072/F 64 Saintheir Road, Carghutt, Leftatt Buuring derengt non-1 To no eleveling (2 na. detained, 4 na. service) (2 na. detained, 4

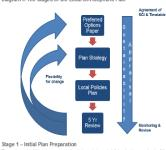
Appendix 16: Timetable Published on Council Website Initial Timetable (June 2016)

Local Development Plan





The Local Development Plan is made up of different stages (see diagram 1.), each presenting opportunities for community involvement. There are 4 key stages to plan preparation-Diagram 1. The stages of the Local Development Plan



angue to make it will be a set and the options for addressing them. This is undertaken using a topic based approach which will address particular issues relevant to the Council area.

This stage includes preparation of the Statement of Community Involvement (SCI) and the Timetable for the Local Development Plan. Position Papers (subject to review) set out the evidence base and will assist in the preparation of the Preferred Options Paper. The Position Papers are as follows:

- Population and Growth
- Housing and Settlements
 Employment and Economic Development
 Retailing, Offices and Town Centres
- Transport
 Transport
 Transport
 Telecommunications Public Services and Utilities
 Built Heritage
 Natural Heritage

- Countryside Assessment
 Development Constraints (Flood risk, Drainage and Minerals)
- Open Space, Sport and Outdoor Recreation

Timetable Revision 1 (November 2018)

We use cookies to track usage and preferences I understand

Revised LDP Timetable

Home > Resident > Planning > Local Development Plan > Revised LDP Timetable

Local Development Plan

Local Development Plan Public Consultation Report

Local Development Plan Timeline

The Planning Act (Northern Ireland) 2011 requires the Council to publish a Plan Timetable which sets out the Council's programme for the production of its Local Development Plan.

The Timetable sets out:-

• information about the main stages in the Local Development Plan process and the indicative timeframe that we are aiming for in meeting each stage;

• information on the Sustainability Assessment process that will run in parallel with the LDP process.

The Council (in accordance with the Planning (Local Development Plan) Regulations (Northern Ireland) 2015 Regulations) approved its revised Timelable in November 2018 which was agreed by the Department of Infrastructure in December 2018.

As there are many factors that could cause the Timetable to change the timeframe set out is indicative in nature. Progress against the Timetable will be monitored annually and the Council will publish further revisions to the timetable should this be considered necessary.

Timetable Revision 2 (December 2020)

Local Development Plan The Planning Act (Northern Ireland) 2011 requires the Council to publish a Plan Timetable which sets out the Council's programme for the production of its Local Development Plan. Focussed Changes Consultation to draft Plan Strategy. The Timetable sets out Representations to draft Plan Strategy. - information about the main stages in the Local Development Plan process and the indicative timeframe that we are aiming for in meeting each stage; Strategy. - information on the Sustainability Assessment process that will run in parallel with the LDP process. Counter Representations to draft Plan Strategy. - information on the Sustainability Assessment process that will run in parallel with the LDP process. Revised LDP Timetable - as there are many factors that could cause the Timetable to change the timeframe set out is indicative in nature. Progress against the Timetable will be monitored annually and the Council will publish further revisions to the timetable should this be considered necessary. Public Consultation Report Preferred Options Paper - public Consultation Report Preferred	Lisburn & Castlereagh City Council	Search Resident Business Things to do Council News Events Report, Pay, Apply Contact A-to-Z Iopment Plan > Revised LDP Timetable
Strategy. The Council (in accordance with the Planning (Local Development Plan) Regulations (Northern Irreland) 2015 Regulations) approved its revised <u>Timetable</u> on 15th December 2020 which was agreed by the Department of Infrastructure on the 18th December 2020. Revised LDP Timetable As there are many factors that could cause the Timetable to change the timeframe set out is indicative in nature. Progress against the <u>Timetable</u> will be monitored annually and the Council will publish further revisions to the timetable should this be considered necessary. Public Consultation Report Preferred Preferred Options Paper	Focussed Changes Consultation to draft Plan Strategy Representations to draft Plan Strategy.	 The Timetable sets out:- information about the main stages in the Local Development Plan process and the indicative timeframe that we are aiming for in meeting each stage; information on the Sustainability Assessment process that will run in parallel with the LDP process.
	Strategy. Revised LDP Timetable Preferred Options Paper Public Consultation Report Preferred	Its revised <u>Timetable</u> on 15th December 2020 which was agreed by the Department of Infrastructure on the 18th December 2020. As there are many factors that could cause the Timetable to change the timeframe set out is indicative in nature. Progress against the <u>Timetable</u> will be monitored annually and the Council will publish further revisions to the timetable should this be considered

Appendix 17: Meetings with Consultation Bodies

Pre POP Publication Meetings	
Date	Attendees
27 th April 2015	Spatial Data Working Group
18 th June 2015	Dfl Rivers
9 th September 2015	Economic Development & Planning (Internal)
11 th September 2015	Development Plan Working Group
28 th September 2016	Settlement Appraisal Workshop (LCCC Members)
26 th October 2015	Employment & Economic Development Workshop (LCCC Members)
23 rd November 2015	Retailing & Town Centres Workshop (LCCC Members)
30 th November 2015	Development Plan Working Group
30 th November 2015	LPS (Housing Monitor)
11 th January 2016	Tourism, Open Space & Recreation Workshop (LCCC Members)
21 st January 2016	Department for Communities
22 nd January 2016	Development Plan Working Group
3 rd March 2016	LPS (Housing Monitor)
23 rd March 2016	Planning & Housing for healthy People Workshop, NIHE
8 th April 2016	Development Plan Working Group
6 th May 2016	Planning Managers Meeting
23 rd May 2016	Strategic Planning Group Workshop
30 th June 2016	LCCC LDP Stakeholder Meeting
1 st July 2016	Development Plan Working Group
22 nd July 2016	Planning Managers Meeting
3 rd August 2016	Minerals & Petroleum Branch
12 th August 2016	Spatial Data Working Group
16 th August 2016	NI Water
23 rd August 2016	Air Quality Stakeholder Group
13 th September 2016	LCCC LDP Stakeholder Meeting
14 th September 2016	DfC Social Housing Seminar
16 th September 2016	Planning Managers Meeting
26 th September 2016	City Centre Stakeholder Meeting
29 th September 2016	Sustainable Economic Growth & Housing Workshop (LCCC Members)
7 th October 2016	Development Plan Working Group
19 th October 2016	Lagan Navigation Trust
21 st October 2016	Planning Managers Meeting
26 th October 2016	Retailing & Infrastructure Workshop (LCCC Members)
27 th October 2016	NI Transport Holding Company
2 nd November 2016	Dfl Cycling Unit & Sustrans
23 rd November 2016	Built & Natural Environment Workshop (LCCC Members)
25 th November 2016	Development Plan Working Group
24 th November 2016	Strategic Planning Group
12 th January 2017	Belfast City Council
26 th January 2017	Strategic Planning Group
3 rd February 2017	Spatial Data Working Group
9 th February 2017	Ards & North Down Borough Council
9 th February 2017	Armagh, Banbridge & Craigavon Borough Council
9 th February 2017	Newry Mourne & Down District Council
3 rd March 2017	Development Plan Working Group
10 th March 2017	Spatial Data Working Group

Date Attendees 3rd February 2017 Spatial Data Working Group 1 st September 2017 Spatial Data Working Group 4 th September 2017 Metropolitan Area Spatial Working Group 3th September 2017 LCCC LDP Stakeholder Meeting 20 th September 2017 Lough Neagh Development Forum 19 th October 2017 Development Plan Working Group 1th November 2017 Lough Neagh Development Forum 9 th January 2018 Dfl Rivers Agency 1th January 2018 Dfl Rivers Agency 1th January 2018 Dfl Rivers Agency 25 th January 2018 Dfl Rivers Agency 25 th January 2018 Dfl Rivers Agency 25 th January 2018 Dfl Northern Ireland Transport Holding Company) Translink 26 th January 2018 Dfl Weter & Drainage Policy Division 27 th January 2018 Dfl Weter & Drainage Policy Division 27 th February 2018 Development Plan Working Group 27 th February 2018 Development Plan Working Group 2 th February 2018 Development Plan Working Group 2 th February 2018 Development Plan Working Group 2 th February	Pre draft Plan Strategy Publicat	ion Meetings
21* April 2017 Spatial Data Working Group 1* September 2017 Spatial Data Working Group 13* September 2017 Lough Neagh Development Forum 13* September 2017 Lough Neagh Development Forum 19* October 2017 Development Plan Working Group 19* October 2017 Development Plan Working Group 19* October 2017 Development Plan Working Group 19* November 2017 Lough Neagh Development Forum 19* November 2017 Durking Scoup 11* January 2018 DfI Rivers Agency 11* January 2018 DETI Tourism NI 23* January 2018 DETI Mineral & Petroleum Branch 23* January 2018 DETI Mineral & Petroleum Group 21* January 2018 DFI Nivers Agency 21* January 2018 DETI Mineral & Petroleum Group 21* January 2018 DFI Water & Drainage Policy Division 14* February 2018 DfI Water & Drainage Policy Division 14* February 2018 DFI Nater & Drainage Policy Division 14* February 2018 DFI Plan Scrutiny Team 6* February 2018 DFI Plans Crutiny Team 7* February 2018 DFI Transport Planning & Modelling Unit 13* February 2018	Date	Attendees
1 st September 2017 Spatial Data Working Group 4 ^m September 2017 Metropolitan Area Spatial Working Group 13 ^m September 2017 LCCC LDP Stakeholder Meeting 20 ^m September 2017 Development Plan Working Group 1 st November 2017 Development Plan Working Group 1 st November 2017 Lough Neagh Development Forum 9 ^m January 2018 Df1 Advice & Guidance Team, Strategic Planning 1 st January 2018 DF1 Mivice & Guidance Team, Strategic Planning 2 st January 2018 DF1 Tourism NI 2 ^{stm} January 2018 DF1 Tourism NI 2 ^{stm} January 2018 Spatial Data Working Group 2 ^{stm} January 2018 Spatial Data Working Group 2 ^{stm} January 2018 Spatial Data Working Group 2 ^{stm} January 2018 DFI Worker & Drainage Policy Division 0 th Water Natural Environment Division NIEA 1 st February 2018 RDS - Plan Scrutiny Team 9 th February 2018 DI Plaubit Transport Service 1 ^{stm} February 2018 NIHE 1 ^{stm} February 2018 NIHE 1 ^{stm} February 2018 Mitscric Environment Division Heritage Records & Designation Branch 1 ^{stm} Arit 2018 Spatial Data	3 rd February 2017	Spatial Data Working Group
4 th September 2017 Metropolitan Area Spatial Working Group 13 th September 2017 LCCC LDP Stakeholder Meeting 19 th October 2017 Development Plan Working Group 1 th November 2017 Development Plan Working Group 1 th November 2017 Development Forum 1 th November 2017 Lough Neagh Development Forum 9 th January 2018 Dfl Advice & Guidance Team, Strategic Planning 1 th January 2018 DFI I Mureral & Petroleum Branch 25 th January 2018 DFI I Morthern Ireland Transport Holding Company) Translink 26 th January 2018 DFI Morthera Everopeum Rore 27 th January 2018 Spatial Data Working Group 27 th January 2018 Dfl Water & Drainage Policy Division 11 th February 2018 Pol Water & Drainage Policy Division 11 th February 2018 DS - Plan Scrutiny Team 9 th February 2018 DFI Public Transport Service 1 th March 2018 DFI Public Transport Service 1 th March 2018 Itstoric Environment Division Heritage Records & Designation Branch 1 th March 2018 Spatial Data Working Group 2 th April 2018 Spatial Data Working Group	21 st April 2017	Spatial Data Working Group
13 th September 2017 LCCC LDP Stakeholder Meeting 20 th September 2017 Lough Neagh Development Forum 19 th Ottober 2017 Development Plan Working Group 1 st November 2017 Lough Neagh Development Forum 9 th January 2018 Dfl Rivers Agency 11 th January 2018 Dfl Rivers Agency 12 st January 2018 DETI Mineral & Petroleum Branch 23 st January 2018 DETI Tourism NI 25 th January 2018 Dfl (Northern Ireland Transport Holding Company) Translink 25 th January 2018 Dfl (Northern Ireland Transport Holding Company) Translink 25 th January 2018 Dfl Water & Drainage Policy Division 0 th January 2018 Dfl Water & Drainage Policy Division 0 th Vater & Drainage Policy Division Ni Water 1 st February 2018 Development Plan Working Group 0 th Hublic Transport Service Transport NI, Eastern Division Dfl Public Transport Service Transport NI, Eastern Division 1 ^{sth} February 2018 Historic Environment Division Heritage Records & Designation Branch 7 th March 2018 LCCC LDP Stakeholder Meeting 20 th April 2018 Spatial Data Working Group 14 th March 2019 Dif Water &	1 st September 2017	Spatial Data Working Group
20 th September 2017 Lough Neagh Development Forum 19 th October 2017 Development Plan Working Group 1s th November 2017 Lough Neagh Development Forum 9 th January 2018 Dfl Rivers Agency 11 th January 2018 DFI Mineral & Petroleum Branch 23 ^{tr} January 2018 DETI Tourism NI 25 th January 2018 DFI Nineral & Petroleum Branch 23 ^{tr} January 2018 DFI Northern Ireland Transport Holding Company) Translink 26 th January 2018 DFI Wetro Politan Area Spatial Working Group 27 ^{tr} January 2018 Dfi Water & Drainage Policy Division 30 th January 2018 Dfi Water & Drainage Policy Division 30 th January 2018 Development Plan Working Group 30 th January 2018 Development Plan Working Group 6 th February 2018 Natural Environment Division NIEA February 2018 Dfi Public Transport Service 7 th Arch 2018 Development Planning & Modelling Unit 13 th February 2018 NIHE 15 th February 2018 NIHE 15 th Parch 2018 LCCC LDP Stakeholder Meeting 20 th April 2018 Spatial Data Working Group	4 th September 2017	Metropolitan Area Spatial Working Group
19 th October 2017 Development Plan Working Group 1 st November 2017 Metropolitan Area Spatial Working Group 8 th November 2017 Lough Neagh Development Forum 9 th January 2018 Dff Rivers Agency 11 th January 2018 Dff Advice & Guidance Team, Strategic Planning 18 th January 2018 DETI Tourism NI 25 th January 2018 DETI Tourism NI 25 th January 2018 DeTI Tourism NI 25 th January 2018 Spatial Data Working Group 27 th January 2018 Dff Water & Drainage Policy Division 0 th January 2018 Dff Water & Drainage Policy Division 0 th January 2018 Det Water & Drainage Policy Division 19 th February 2018 Development Plan Working Group 19 th February 2018 Dfl Public Transport Service 1 th February 2018 Dfl Public Transport Service 17 th Shortary 2018 Dfl Public Transport Service 17 th March 2018 LCCC LDP Stakeholder Meeting 20 th April 2018 Spatial Data Working Group 20 th March 2018 Minerals Working Group 20 th March 2018 LCCC LDP Stakeholder Meeting 20 th March 2018 LCCC LDP Stakeholder Meeting 20 th March 2018 Development Plan Working Group 2t th March 2019 Dfl Rivers Agency	13 th September 2017	LCCC LDP Stakeholder Meeting
1** November 2017 Metropolitan Area Spatial Working Group 8 th November 2017 Lough Neagh Development Forum 9 th January 2018 Dff Rivers Agency 11** January 2018 Dff I Advice & Guidance Team, Strategic Planning 23 th January 2018 DETI Tourism NI 23 th January 2018 DETI Tourism NI 23 th January 2018 DeTI Northern Ireland Transport Holding Company) Translink 26 th January 2018 Spatial Data Working Group 27 th January 2018 Dff Water & Drainage Policy Division 30 th January 2018 Development Plan Working Group 30 th January 2018 Natural Environment Division NIEA February 2018 RDS - Plan Scrutiny Team 6 th February 2018 Dff Public Transport Service Transport Planning & Modelling Unit 13 th February 2018 9 th Arch 2018 LCC LDP Stakeholder Meeting 20 th April 2018 Spatial Data Working Group 14 th June 2018 Minerals Working Group 14 th March 2018 LCC LDP Stakeholder Meeting 20 th April 2018 Spatial Data Working Group 18 th June 2018 Metropolitan Area Spatial Working Group 26 th September 2018 Deve	20 th September 2017	Lough Neagh Development Forum
8th November 2017 Lough Neagh Development Forum 9th January 2018 Dfl Rivers Agency 11th January 2018 DETI Mineral & Petroleum Branch 23th January 2018 DETI Tourism NI 25th January 2018 DETI Tourism NI 25th January 2018 DETI Tourism NI 25th January 2018 DETI Mineral & Petroleum Branch 27th January 2018 Detri Tourism NI 25th January 2018 Detri Tourism NI 27th January 2018 Detri Tourism NI 27th January 2018 Spatial Data Working Group 30th January 2018 Dfl Water & Drainage Policy Division 11th February 2018 Natural Environment Division NIEA February 2018 DetVelopment Plan Working Group 6th February 2018 Dfl Public Transport Service 11th Transport Planning & Modelling Unit 13th February 2018 11th Storic Environment Division Heritage Records & Designation Branch Triansport Planning Group 14th Public Transport Planning & Modelling Unit 14th June 2018 14th June 2018 Spatial Data Working Group 14th Pari 2018 LCCC LDP Stakeholder Meeting 20th April 2018 Spatial Data Working Group 2	19 th October 2017	Development Plan Working Group
9 th January 2018 Dfl Rivers Agency 11 th January 2018 Dfl Advice & Guidance Team, Strategic Planning 18 th January 2018 DETI Tourism NI 25 th January 2018 DETI Tourism NI 25 th January 2018 Dfl Water & Drainage Policy Division 27 th January 2018 Spatial Data Working Group 27 th January 2018 Spatial Data Working Group 30 th January 2018 Dfl Water & Drainage Policy Division 1s th February 2018 Natural Environment Division NIEA February 2018 Robs - Plan Scrutiny Team 6 th February 2018 Robs - Plan Scrutiny Team 8 th February 2018 Dfl Public Transport Service 7 th March 2018 Dfl Fublic Transport Planning & Modelling Unit 13 th February 2018 Historic Environment Division Heritage Records & Designation Branch 7 th March 2018 LCCC LDP Stakeholder Meeting 50 th Advice & Spatial Data Working Group 26 th September 2018 18 th Lune 2018 Spatial Data Working Group 18 th January 2019 Spatial Data Working Group 18 th March 2019 Dfl Rivers Agency 14 th March 2019 Dfl Rivers Agenc	1 st November 2017	Metropolitan Area Spatial Working Group
11 th January 2018 Dfl Advice & Guidance Team, Strategic Planning 18 th January 2018 DETI Mineral & Petroleum Branch 23 rd January 2018 DETI Ourism NI 25 th January 2018 Dfl (Northern Ireland Transport Holding Company) Translink 26 th January 2018 Spatial Data Working Group 30 th January 2018 Spatial Data Working Group 30 th January 2018 Spatial Data Working Group 30 th January 2018 Dfl Water & Drainage Policy Division 1 st February 2018 Natural Environment Division NIEA February 2018 Development Plan Working Group 6 th February 2018 Development Plan Working Group 6 th February 2018 Dfl Public Transport Service Transport NI, Eastern Division Dfl Transport Planning & Modelling Unit 13 th February 2018 Historic Environment Division Heritage Records & Designation Branch 7 th March 2018 LCCC LDP Stakeholder Meeting 20 th April 2018 Spatial Data Working Group 21 th March 2018 LCCC LDP Stakeholder Meeting 30 th November 2018 Development Plan Working Group 21 th March 2019 Defl Rivers Agency 14 th March 2019 Dfl Rivers Agency 14 th March 2019 Dfl Rivers Agency 14 th March 2019 Dfl Rivers Agency 14	8 th November 2017	Lough Neagh Development Forum
18 th January 2018 DETI Mineral & Petroleum Branch 23 rd January 2018 DETI Tourism NI 25 th January 2018 Dfi (Northern Ireland Transport Holding Company) Translink 26 th January 2018 Metropolitan Area Spatial Working Group 27 th January 2018 Spatial Data Working Group 30 th January 2018 Dfl Water & Drainage Policy Division 1 st February 2018 Dfl Water & Drainage Policy Division 6 th Netron Natural Environment Division NIEA February 2018 Development Plan Working Group 6 th February 2018 Dfl Public Transport Service Transport NI, Eastern Division Dfl Transport Planning & Modelling Unit 13 th February 2018 Historic Environment Division Heritage Records & Designation Branch 7 th March 2018 LCCC LDP Stakeholder Meeting 20 th April 2018 Spatial Data Working Group 18 th June 2018 Spatial Data Working Group 26 th September 2018 LCCC LDP Stakeholder Meeting 30 th November 2018 Development Plan Working Group 18 th June 2018 Spatial Data Working Group 26 th March 2019 Dfl Rivers Agency 14 th March	9 th January 2018	Dfl Rivers Agency
23 rd January 2018 DETI Tourism NI 25 th January 2018 Dfl (Northern Ireland Transport Holding Company) Translink 26 th January 2018 Metropolitan Area Spatial Working Group 30 th January 2018 Spatial Data Working Group 30 th January 2018 Dfl Water & Drainage Policy Division 1 st February 2018 Natural Environment Division NIEA February 2018 Development Plan Working Group 6 th February 2018 Dfl Public Transport Service Transport NI, Eastern Division Dfl 13 th February 2018 Historic Environment Division Heritage Records & Designation Branch 7 th March 2018 LCCC LDP Stakeholder Meeting 20 th April 2018 Spatial Data Working Group 14 th June 2018 Minerals Working Group 14 th June 2018 Spatial Data Working Group 14 th March 2018 LCCC LDP Stakeholder Meeting 30 th November 2018 LCCC LDP Stakeholder Meeting 30 th March 2019 Dfl Rivers Agency 14 th March 2019 Dfl River S Agency 14 th March 2019 Dfl Rivers Agency 14 th March 2019 Dfl Nater @ 2	11 th January 2018	Dfl Advice & Guidance Team, Strategic Planning
25th January 2018Dfl (Northern Ireland Transport Holding Company) Translink26th January 2018Metropolitan Area Spatial Working Group27th January 2018Spatial Data Working Group30th January 2018Dfl Water & Drainage Policy Division1st February 2018Natural Environment Division NIEAFebruary 2018Development Plan Working Group6th February 2018Development Plan Working Group6th February 2018Development Plan Working Group6th February 2018Development Plan Working Group7transport NI, Eastern DivisionTransport NI, Eastern Division13th February 2018NIHE13th February 2018NIHE13th February 2018Historic Environment Division Heritage Records & Designation Branch14th June 2018Spatial Data Working Group20th April 2018Development Plan Working Group20th March 2019Development Plan Working Group20th March 2019Development Plan Working Group20th March 2019Dfl Rivers Agency14th March 2019Dfl Rivers Agency14th March 2019Dfl Rivers Agency14th March 2019DfE Mineral & Petroleum Branch21th March 2019DAERA, NIEA-Natural Environment Division28th March 2019DfE Mineral & Petroleum Branch21th March 2019DAERA, NIEA-Natural Environment Division28th March 2019DfE Mineral & Petroleum Branch </td <td>18th January 2018</td> <td>DETI Mineral & Petroleum Branch</td>	18 th January 2018	DETI Mineral & Petroleum Branch
26 th January 2018 Metropolitan Area Spatial Working Group 27 th January 2018 Spatial Data Working Group 30 th January 2018 Dfl Water & Drainage Policy Division 1st February 2018 Dfl Water & Drainage Policy Division 1st February 2018 Natural Environment Division NIEA February 2018 Development Plan Working Group 6 th February 2018 Development Plan Working Group 6 th February 2018 Development Plan Working Group 6 th February 2018 Dfl Public Transport Service 7 th Transport NI, Eastern Division Dfl Transport Planning & Modelling Unit 13 th February 2018 NiHE 15 th February 2018 Historic Environment Division Heritage Records & Designation Branch 7 th March 2018 Spatial Data Working Group 20 th April 2018 Spatial Data Working Group 26 th September 2018 Minerals Working Group 26 th September 2018 Development Plan Working Group 3 ^{dth} March 2019 Dfl Rivers Agency 14 th March 2019 Dfl Rivers Agency 14 th March 2019 Dfl Rivers Agency 14 th March 2019 DfE Mineral & Petroleum Branch 21 st March 2019 DfE Mineral & Petroleum Branch 21 st March 2019 DfE Mineral & Petroleum Branch 21 st March 2019	23 rd January 2018	DETI Tourism NI
27th January 2018 Spatial Data Working Group 30th January 2018 Dfl Water & Drainage Policy Division 1st February 2018 Natural Environment Division NIEA February 2018 Development Plan Working Group 6th February 2018 RDS - Plan Scrutiny Team 8th February 2018 Dfl Public Transport Service Transport NI, Eastern Division Dfl Transport Planning & Modelling Unit 13th February 2018 Historic Environment Division Heritage Records & Designation Branch 7th March 2018 LCCC LDP Stakeholder Meeting 20th April 2018 Spatial Data Working Group 14th June 2018 Minerals Working Group 26th September 2018 Development Plan Working Group 26th November 2018 Development Plan Working Group 30th November 2019 Dfl Rivers Agency 4th March 2019 Dff Water & Drainage Polic	25 th January 2018	Dfl (Northern Ireland Transport Holding Company) Translink
30 th January 2018 Dfl Water & Drainage Policy Division 1st February 2018 Natural Environment Division NIEA February 2018 Development Plan Working Group 6 th February 2018 RDS - Plan Scrutiny Team 8 th February 2018 Dfl Public Transport Service Transport NI, Eastern Division Dfl Transport Planning & Modelling Unit 13 th February 2018 NIHE 20 th April 2018 Spatial Data Working Group 20 th April 2018 Spatial Data Working Group 20 th April 2018 Spatial Data Working Group 26 th September 2018 LCCC LDP Stakeholder Meeting 30 th November 2018 Development Plan Working Group 26 th September 2018 Metropolitan Area Spatial Working Group 30 th November 2018 Development Plan Working Group 31 th March 2019 Dfl Rivers Agency 14 th March 2019 Dfl Water & Drainage Policy Division 14 th March 2019 Dfl Water & Drainage Policy Division 14 th March 2019 Dfl Wat	26 th January 2018	Metropolitan Area Spatial Working Group
NI Water1st February 2018Natural Environment Division NIEAFebruary 2018Development Plan Working Group6th February 2018RDS - Plan Scrutiny Team8th February 2018Dfl Public Transport ServiceTransport NI, Eastern DivisionDfl Transport NI, Eastern Division13th February 2018Historic Environment Division Heritage Records & Designation Branch7th March 2018Historic Environment Division Heritage Records & Designation Branch7th March 2018LCCC LDP Stakeholder Meeting20th April 2018Spatial Data Working Group8th June 2018Spatial Data Working Group8th September 2018LCCC LDP Stakeholder Meeting30th November 2018Development Plan Working Group3th Andr 2019Spatial Data Working Group3th Andr 2019Difl Rivers Agency14th March 2019Difl Rivers Agency14th March 2019Difl Rivers Agency14th March 2019Difl Water & Drainage Policy Division11st March 2019Difl Wister & Drainage Policy Division12ti March 2019DAERA, NIEA-Natural Environment Division Heritage Records & Designation Branch2tit March 2019DAERA, NIEA-Natural Environment Division4th April 2019Difl Water & Drainage Policy Division4th April 2019Difl Environment Division Heritage Records & Designation Branch1th April 2019Difl Transport NI, Eastern Division1th April 2019Difl Public Transport ServiceDifl Transport NI, Eastern DivisionDifl Transport NI, Eastern Division1th April 2019Di	27 th January 2018	Spatial Data Working Group
1st February 2018Natural Environment Division NIEAFebruary 2018Development Plan Working Group6th February 2018RDS - Plan Scrutiny Team8th February 2018Dfl Public Transport ServiceTransport NI, Eastern DivisionDfl Transport Service13th February 2018NIHE15th February 2018Historic Environment Division Heritage Records & Designation Branch7th March 2018LCCC LDP Stakeholder Meeting20th April 2018Spatial Data Working Group14th June 2018Minerals Working Group26th September 2018LCCC LDP Stakeholder Meeting30th November 2018Development Plan Working Group3th March 2019Spatial Data Working Group3th March 2019Development Plan Working Group3th March 2019Dfl Rivers Agency14th March 2019Dfl Kenral & Petroleum Branch21st March 2019DAERA, NIEA-Natural Environment Division26th September 2018Development Plan Working Group14th March 2019Dfl Water & Drainage Policy Division14th March 2019Dfl Rivers Agency14th March 2019Dfl Environment Division Heritage Records & Designation Branch21st March 2019Dfl Environment Division Heritage Records & Designation Branch21st March 2019Dfl Environment Division Heritage Records & Designation Branch21st March 2019Dfl Environment Divis	30 th January 2018	Dfl Water & Drainage Policy Division
February 2018Development Plan Working Group6th February 2018RDS - Plan Scrutiny Team8th February 2018Dfl Public Transport ServiceTransport NI, Eastern DivisionDfl Transport NI, Eastern Division13th February 2018NIHE13th February 2018Historic Environment Division Heritage Records & Designation Branch7th March 2018LCCC LDP Stakeholder Meeting20th April 2018Spatial Data Working Group14th June 2018Minerals Working Group26th September 2018LCCC LDP Stakeholder Meeting30th November 2018Development Plan Working Group3rd December 2018Development Plan Working Group3rd December 2018Development Plan Working Group3rd December 2018Metropolitan Area Spatial Working Group3rd March 2019Spatial Data Working Group14th March 2019Dfl Rivers Agency14th March 2019Dfl Rivers Agency14th March 2019Dfl Rivers Agency14th March 2019DfE Mineral & Petroleum Branch21st March 2019DfE Transport NI, Eastern Division26th April 2019DfE Nourin NI26th April 2019DfE Nourin Tr		NI Water
6th February 2018RDS - Plan Scrutiny Team8th February 2018Dfl Public Transport ServiceTransport NI, Eastern DivisionDfl Transport Planning & Modelling Unit13th February 2018NIHE15th February 2018Historic Environment Division Heritage Records & Designation Branch7th March 2018LCCC LDP Stakeholder Meeting20th April 2018Spatial Data Working Group14th June 2018Minerals Working Group26th September 2018LCCC LDP Stakeholder Meeting30th November 2018Spatial Data Working Group26th September 2018LCCC LDP Stakeholder Meeting30th November 2018Development Plan Working Group31d December 2018Development Plan Working Group31d March 2019Dfl Rivers Agency14th March 2019Dfl Rivers Agency14th March 2019Dfl Nuter & Drainage Policy Division11th April 2019DEK Mineral & Petroleum Branch21st March 2019DfE Mineral & Petroleum Branch21st March 2019DAERA, NIEA-Natural Environment Division24th April 2019Dfl Strategic Planning, Advice & Guidance Team,4th April 2019Dfl Strategic Planning & Modelling Unit11th April 2019Dfl Public Transport NI, Eastern Division11th April 2019DfC Housing	1 st February 2018	Natural Environment Division NIEA
8th February 2018Dfl Public Transport Service Transport NI, Eastern Division Dfl Transport Planning & Modelling Unit13th February 2018NIHE15th February 2018Historic Environment Division Heritage Records & Designation Branch7th March 2018LCCC LDP Stakeholder Meeting20th April 2018Spatial Data Working Group18th June 2018Minerals Working Group26th September 2018LCCC LDP Stakeholder Meeting30th November 2018Spatial Data Working Group30th November 2018Development Plan Working Group31dh Water 2019Spatial Data Working Group31dh March 2019Dfl Rivers Agency4th March 2019Dfl Nivers Agency14th March 2019Dfl Mineral & Petroleum Branch21st March 2019DfE Miner	February 2018	Development Plan Working Group
Transport NI, Eastern DivisionDfl Transport Planning & Modelling Unit13th February 2018NIHE15th February 2018Historic Environment Division Heritage Records & Designation Branch7th March 2018LCCC LDP Stakeholder Meeting20th April 2018Spatial Data Working Group14th June 2018Minerals Working Group26th September 2018LCCC LDP Stakeholder Meeting30th November 2018Spatial Data Working Group26th September 2018LCCC LDP Stakeholder Meeting30th November 2018Development Plan Working Group3rd December 2018Metropolitan Area Spatial Working Group3rd December 2018Metropolitan Area Spatial Working Group14th March 2019Dfl Rivers Agency14th March 2019Dfl Rivers Agency14th March 2019Dfl Water & Drainage Policy Division14th March 2019DfE Mineral & Petroleum Branch21st March 2019DfE Mineral & Petroleum Branch21st March 2019DAERA, NIEA-Natural Environment Division Heritage Records & Designation Branch28th March 2019DAERA, NIEA-Natural Environment Division4th April 2019Dfl Yataegic Planning, Advice & Guidance Team,4th April 2019Dfl Transport NI, Eastern Division4th April 2019Dfl Transport Planning & Modelling Unit11th April 2019Dfl C Housing	6 th February 2018	RDS - Plan Scrutiny Team
Dfi Transport Planning & Modelling Unit13th February 2018NIHE15th February 2018Historic Environment Division Heritage Records & Designation Branch7th March 2018LCCC LDP Stakeholder Meeting20th April 2018Spatial Data Working Group14th June 2018Minerals Working Group26th September 2018LCCC LDP Stakeholder Meeting30th November 2018Spatial Data Working Group30th November 2018Development Plan Working Group30th November 2018Development Plan Working Group30th November 2018Development Plan Working Group31th January 2019Spatial Data Working Group18th January 2019Spatial Data Working Group14th March 2019Dfi Rivers Agency14th March 2019Dfi Rivers Agency14th March 2019Dfi Rivers Agency14th March 2019DfE Mineral & Petroleum Branch21st March 2019DfE Mineral & Petroleum Branch21st March 2019DAERA, NIEA-Natural Environment Division Heritage Records & Designation Branch28th March 2019DAERA, NIEA-Natural Environment Division4th April 2019DfI Strategic Planning, Advice & Guidance Team,4th April 2019DfI Strategic Planning, Advice & Guidance Team,4th April 2019DfI Transport ServiceDf1 Transport Planning & Modelling Unit11th April 2019DfC Housing	8 th February 2018	Dfl Public Transport Service
13th February 2018NIHE15th February 2018Historic Environment Division Heritage Records & Designation Branch7th March 2018LCCC LDP Stakeholder Meeting20th April 2018Spatial Data Working Group14th June 2018Minerals Working Group26th September 2018Spatial Data Working Group26th November 2018LCCC LDP Stakeholder Meeting30th November 2018Development Plan Working Group3rd December 2018Metropolitan Area Spatial Working Group3rd December 2019Spatial Data Working Group14th March 2019Dfl Rivers Agency14th March 2019Dfl Rivers Agency14th March 2019Dff E Mineral & Petroleum Branch21st March 2019DfE Mineral & Petroleum Branch21st March 2019DAERA, NIEA-Natural Environment Division4th April 2019DAERA, NIEA-Natural Environment Division4th April 2019Dfl Strategic Planning, Advice & Guidance Team,4th April 2019Dfl Public Transport ServiceDfl Transport Planning & Modelling Unit11th April 2019DfC Housing		Transport NI, Eastern Division
15th February 2018Historic Environment Division Heritage Records & Designation Branch7th March 2018LCCC LDP Stakeholder Meeting20th April 2018Spatial Data Working Group14th June 2018Minerals Working Group26th September 2018Spatial Data Working Group26th September 2018LCCC LDP Stakeholder Meeting30th November 2018Development Plan Working Group3rd December 2018Metropolitan Area Spatial Working Group3rd December 2019Spatial Data Working Group14th March 2019Dfl Rivers Agency14th March 2019Dfl Rivers Agency14th March 2019Dfl Water & Drainage Policy DivisionNI WaterNi Water21st March 2019DfE Mineral & Petroleum Branch21st March 2019DAERA, NIEA-Natural Environment Division Heritage Records & Designation Branch28th March 2019DAERA, NIEA-Natural Environment Division4th April 2019Dfl Public Transport Service0f1 Transport Planning & Modelling UnitDfl Housing11th April 2019DfC Housing		Dfl Transport Planning & Modelling Unit
7th March 2018LCCC LDP Stakeholder Meeting20th April 2018Spatial Data Working Group14th June 2018Minerals Working Group26th September 2018Spatial Data Working Group26th September 2018LCCC LDP Stakeholder Meeting30th November 2018Development Plan Working Group3rd December 2018Metropolitan Area Spatial Working Group3rd December 2019Spatial Data Working Group18th January 2019Spatial Data Working Group14th March 2019Dfl Rivers Agency14th March 2019Dfl Water & Drainage Policy Division14th March 2019DfE Mineral & Petroleum Branch21st March 2019DfE Mineral & Petroleum Branch21st March 2019DAERA, NIEA-Natural Environment Division Heritage Records & Designation Branch28th March 2019DAERA, NIEA-Natural Environment Division4th April 2019Dfl Public Transport Service0fl Transport NI, Eastern DivisionDfl Transport NI, Eastern Division11th April 2019DfC Housing	13 th February 2018	NIHE
20th April 2018Spatial Data Working Group14th June 2018Minerals Working Group18th June 2018Spatial Data Working Group26th September 2018LCCC LDP Stakeholder Meeting30th November 2018Development Plan Working Group3rd December 2018Metropolitan Area Spatial Working Group18th January 2019Spatial Data Working Group14th March 2019Dfl Rivers Agency14th March 2019Dfl Water & Drainage Policy Division14th March 2019DfE Mineral & Petroleum Branch21st March 2019DfE Mineral & Petroleum Branch21st March 2019Historic Environment Division Heritage Records & Designation Branch28th March 2019DAERA, NIEA-Natural Environment Division4th April 2019Dfl Strategic Planning, Advice & Guidance Team,4th April 2019Dfl Public Transport Service0fl Transport Planning & Modelling Unit11th April 2019DfC Housing	15 th February 2018	Historic Environment Division Heritage Records & Designation Branch
14th June 2018Minerals Working Group18th June 2018Spatial Data Working Group26th September 2018LCCC LDP Stakeholder Meeting30th November 2018Development Plan Working Gtroup3rd December 2018Metropolitan Area Spatial Working Group18th January 2019Spatial Data Working Group14th March 2019Dfl Rivers Agency14th March 2019Dfl Water & Drainage Policy DivisionNI WaterNI Water21st March 2019DfE Mineral & Petroleum Branch26th March 2019DAERA, NIEA-Natural Environment Division4th April 2019Dfl Strategic Planning, Advice & Guidance Team,4th April 2019Dfl Public Transport ServiceDfl Transport NI, Eastern DivisionDfl Transport Planning & Modelling Unit11th April 2019DfC Housing	7 th March 2018	LCCC LDP Stakeholder Meeting
18th June 2018Spatial Data Working Group26th September 2018LCCC LDP Stakeholder Meeting30th November 2018Development Plan Working Gtroup3rd December 2018Metropolitan Area Spatial Working Group18th January 2019Spatial Data Working Group14th March 2019Dfl Rivers Agency14th March 2019Dfl Water & Drainage Policy Division14th March 2019DfE Mineral & Petroleum Branch21st March 2019DfE Mineral & Petroleum Branch21st March 2019Tourism NI26th March 2019DAERA, NIEA-Natural Environment Division4th April 2019DfI Strategic Planning, Advice & Guidance Team,4th April 2019DfI Public Transport ServiceDfI Transport Planning & Modelling Unit11th April 2019DfC Housing	20 th April 2018	Spatial Data Working Group
26th September 2018LCCC LDP Stakeholder Meeting30th November 2018Development Plan Working Gtroup3rd December 2018Metropolitan Area Spatial Working Group18th January 2019Spatial Data Working Group14th March 2019Dfl Rivers Agency14th March 2019Dfl Water & Drainage Policy Division14th March 2019DfE Mineral & Petroleum Branch21st March 2019DfE Mineral & Petroleum Branch21st March 2019Tourism NI26th March 2019DAERA, NIEA-Natural Environment Division28th March 2019DAERA, NIEA-Natural Environment Division4th April 2019Dfl Strategic Planning, Advice & Guidance Team,4th April 2019Dfl Public Transport ServiceDfl Transport NI, Eastern DivisionDfl Transport Planning & Modelling Unit11th April 2019DfC Housing	14 th June 2018	Minerals Working Group
30th November 2018Development Plan Working Gtroup3rd December 2018Metropolitan Area Spatial Working Group18th January 2019Spatial Data Working Group14th March 2019Dfl Rivers Agency14th March 2019Dfl Water & Drainage Policy DivisionNI WaterNI Water21st March 2019DfE Mineral & Petroleum Branch21st March 2019Tourism NI26th March 2019Historic Environment Division Heritage Records & Designation Branch28th March 2019DAERA, NIEA-Natural Environment Division4th April 2019Brit Strategic Planning, Advice & Guidance Team,4th April 2019Dfl Public Transport ServiceDfl Transport Planning & Modelling UnitDfl Transport Planning & Modelling Unit11th April 2019DfC Housing	18 th June 2018	Spatial Data Working Group
3rd December 2018Metropolitan Area Spatial Working Group18th January 2019Spatial Data Working Group14th March 2019Dfl Rivers Agency14th March 2019Dfl Water & Drainage Policy Division14th March 2019Dfl Water & Drainage Policy Division14th March 2019Dfl Water & Drainage Policy Division21st March 2019DfE Mineral & Petroleum Branch21st March 2019Tourism NI26th March 2019Historic Environment Division Heritage Records & Designation Branch28th March 2019DAERA, NIEA-Natural Environment Division4th April 2019RDS - Plan Scrutiny Team0fl Strategic Planning, Advice & Guidance Team,4th April 2019Dfl Public Transport Service0fl Transport NI, Eastern Division11th April 2019DfC Housing	26 th September 2018	LCCC LDP Stakeholder Meeting
18th January 2019Spatial Data Working Group14th March 2019Dfl Rivers Agency14th March 2019Dfl Water & Drainage Policy Division14th March 2019Dfl Water & Drainage Policy Division21st March 2019DfE Mineral & Petroleum Branch21st March 2019Tourism NI26th March 2019Historic Environment Division Heritage Records & Designation Branch28th March 2019DAERA, NIEA-Natural Environment Division4th April 2019RDS - Plan Scrutiny TeamDfl Strategic Planning, Advice & Guidance Team,4th April 2019Dfl Public Transport ServiceDfl Transport NI, Eastern Division11th April 2019DfC Housing	30 th November 2018	Development Plan Working Gtroup
14th March 2019Dfl Rivers Agency14th March 2019Dfl Water & Drainage Policy Division14th March 2019Dfl Water & Drainage Policy Division21st March 2019DfE Mineral & Petroleum Branch21st March 2019Tourism NI26th March 2019Historic Environment Division Heritage Records & Designation Branch28th March 2019DAERA, NIEA-Natural Environment Division4th April 2019RDS - Plan Scrutiny TeamDfl Strategic Planning, Advice & Guidance Team,4th April 2019Dfl Public Transport ServiceDfl Transport NI, Eastern Division11th April 2019DfC Housing	3 rd December 2018	Metropolitan Area Spatial Working Group
14th March 2019Dfl Water & Drainage Policy Division NI Water21st March 2019DfE Mineral & Petroleum Branch21st March 2019Tourism NI26th March 2019Historic Environment Division Heritage Records & Designation Branch28th March 2019DAERA, NIEA-Natural Environment Division4th April 2019RDS - Plan Scrutiny TeamDfl Strategic Planning, Advice & Guidance Team,4th April 2019Dfl Public Transport ServiceDfl Transport NI, Eastern Division11th April 2019DfC Housing	18 th January 2019	Spatial Data Working Group
NI Water21st March 2019DfE Mineral & Petroleum Branch21st March 2019Tourism NI26th March 2019Historic Environment Division Heritage Records & Designation Branch28th March 2019DAERA, NIEA-Natural Environment Division4th April 2019RDS - Plan Scrutiny TeamDfl Strategic Planning, Advice & Guidance Team,4th April 2019Dfl Public Transport ServiceDfl Transport NI, Eastern Division11th April 2019DfC Housing	14 th March 2019	Dfl Rivers Agency
21st March 2019DfE Mineral & Petroleum Branch21st March 2019Tourism NI26th March 2019Historic Environment Division Heritage Records & Designation Branch28th March 2019DAERA, NIEA-Natural Environment Division4th April 2019RDS - Plan Scrutiny TeamDfl Strategic Planning, Advice & Guidance Team,4th April 2019Dfl Public Transport ServiceDfl Transport NI, Eastern DivisionDfl Transport Planning & Modelling Unit11th April 2019DfC Housing	14 th March 2019	Dfl Water & Drainage Policy Division
21st March 2019Tourism NI26th March 2019Historic Environment Division Heritage Records & Designation Branch28th March 2019DAERA, NIEA-Natural Environment Division4th April 2019RDS - Plan Scrutiny TeamDfl Strategic Planning, Advice & Guidance Team,4th April 2019Dfl Public Transport ServiceDfl Transport NI, Eastern DivisionDfl Transport Planning & Modelling Unit11th April 2019DfC Housing		NI Water
26th March 2019Historic Environment Division Heritage Records & Designation Branch28th March 2019DAERA, NIEA-Natural Environment Division4th April 2019RDS - Plan Scrutiny TeamDfl Strategic Planning, Advice & Guidance Team,4th April 2019Dfl Public Transport ServiceDfl Transport NI, Eastern DivisionDfl Transport Planning & Modelling Unit11th April 2019DfC Housing	21 st March 2019	DfE Mineral & Petroleum Branch
28th March 2019DAERA, NIEA-Natural Environment Division4th April 2019RDS - Plan Scrutiny TeamDfl Strategic Planning, Advice & Guidance Team,4th April 2019Dfl Public Transport ServiceDfl Transport NI, Eastern DivisionDfl Transport Planning & Modelling Unit11th April 2019DfC Housing	21 st March 2019	Tourism NI
4th April 2019RDS - Plan Scrutiny TeamDfl Strategic Planning, Advice & Guidance Team,4th April 2019Dfl Public Transport ServiceDfl Transport NI, Eastern DivisionDfl Transport Planning & Modelling Unit11th April 2019DfC Housing	26 th March 2019	Historic Environment Division Heritage Records & Designation Branch
Dfl Strategic Planning, Advice & Guidance Team, 4 th April 2019 Dfl Public Transport Service Dfl Transport NI, Eastern Division Dfl Transport Planning & Modelling Unit 11 th April 2019 DfC Housing	28 th March 2019	DAERA, NIEA-Natural Environment Division
4th April 2019 Dfl Public Transport Service Dfl Transport NI, Eastern Division Dfl Transport Planning & Modelling Unit 11th April 2019 DfC Housing	4 th April 2019	RDS - Plan Scrutiny Team
4th April 2019 Dfl Public Transport Service Dfl Transport NI, Eastern Division Dfl Transport Planning & Modelling Unit 11th April 2019 DfC Housing		Dfl Strategic Planning, Advice & Guidance Team,
Dfl Transport Planning & Modelling Unit 11 th April 2019 DfC Housing	4 th April 2019	
11 th April 2019 DfC Housing		Dfl Transport NI, Eastern Division
		DfI Transport Planning & Modelling Unit
	11 th April 2019	
NIHE		NIHE

11 th April 2019	Education Authority
11 th April 2019	Invest NI
12 th June 2019	Metropolitan Area Spatial Working Group
17 th June 2019	Development Plan Working Group
21 st June 2019	Spatial Data Working Group
27 th June 2019	LCCC LDP Stakeholder Meeting
12 th August 2019	Development Plan Working Group
9 th September 2019	Metropolitan Area Spatial Working Group
26 th September 2019	Minerals Working Group

Appendix 18: Pre POP Publication Consultation Notification

Initial Consultation 24th January 2017

	SSAGE					
ि Ignore X		Meeting Rules - More Move	Mark Categorize Follow	Translate	Zoom	
Delete	All Respond	More * Actions *	Unread • Up• Tags 5	÷	Zoom	~
Delete	Tue 24/01/2017 15:40	WOVE	Tags is	Editing	200m	
	Local Developmen	t Plan Team				
		CC Draft Preferred Options	s Paner			
To Lois Jackson			, aper			
Bcc						
A You forward	ed this message on 03/03/2017 16	:13.				Ţ
📕 Message	Preferred+Options+Combine	ed+-+Excluding+Aerial+Photos+-+	Copy+xx.compressed.pdf			
Dear LDP Cor	nsultee					
Please find a	ttached the draft Preferred (Options Paper (POP) for Lisbu	ırn & Castlereagh City Cour	cil and accompanying s	Sustainabilty Appraisal Scoping Paper for	
	ration and response.					
I would be o	bliged if you have any comme	ents to make on either docum	nents if you could respond	within 2 weeks of the o	date of this e-mail.	
	ourse have full opportunity to Appraisal Report in March 20		sultation of the Preferred (Options Paper (we hop	e to publish the POP and accompanying	
Owing to the	size of the files to be sent by	y email, we will send you the <i>i</i>	Appendices, SA Scoping Re	port (and Appraisal rep	oort) separately.	
Please note t additional inp		l be kept in confidence and no	ot circulated beyond the sta	ikeholder group unles	s it is entirely necessary to do so for	
Kind regards						
_						
Lois Jackson						
Lisburn &	Lois Jackson	Christiand quarters Laren Va	llouteland Ltichum 10727	401		
Castlereagh City Council		Civic Headquarters Lagan Va castlereagh.gov.uk Tel: 028 9		4KL		
city council						
		ees 3 rd March 2017				
🛛 🖯 ්		FW: IN CON	IFIDENCE: LCCC Draft Preferred Option	ns Paper - Message (HTML)		? 🖭 -
FILE MESSA			🕨 🏦 🏭 Find	0		
FILE MESSA		🔰 🖅 Rules 🛪 🛛 🚺				
FILE MESSA	Reply Reply Forward More *	OneNote	rize Follow Up v	Zoom		

١ 1 FW: IN CONFIDENCE: LCCC Draft Preferred Options Paper То

Bcc

Lois Jackson

Message A Preferred + Options + Combined + - + Excluding + Aerial + Photos + - + Copy + xx. compressed.pdf

Dear LDP Consultee

Please find attached the draft Preferred Options Paper (POP) for Lisburn & Castlereagh City Council and accompanying Sustainabilty Appraisal Scoping Paper for your consideration and response.

I would be obliged if you have any comments to make on either documents if you could respond within 2 weeks of the date of this e-mail.

You will of course have full opportunity to respond following public consultation of the Preferred Options Paper (we hope to publish the POP and accompanying Sustainability Appraisal Report at the end of March 2017.)

Owing to the size of the files to be sent by email, we will send you the Appendices, SA Scoping Report (and Appraisal report) separately.

Please note that these documents should be kept in confidence and not circulated beyond the consultee group unless it is entirely necessary to do so for additional input.

Kind regards

Appendix 19: POP Notification of Publication Letter to Consultees



Civic Headquarters Lagan Valley Island Lisburn BT27 4RL Tel: 028 9250 9250

www.lisburncastlereagh.gov.uk



addressee

Date: 30th March 2017

Dear Consultee

RE: LOCAL DEVELOPMENT PLAN PREFERRED OPTIONS PAPER

In accordance with Regulation 10 of the Planning (Local Development Plan) Regulations (Northern Ireland) 2015, Lisburn & Castlereagh City Council wishes to consult with you on its Preferred Options Paper for the Local Development Plan.

The Preferred Options Paper and accompanying Sustainability Scoping and Interim Reports are available on the Council's website at <u>www.lisburncastlereagh.gov.uk/LDP</u>

The consultation for the Preferred Options Paper runs from the 30th March 2017 to 25th May 2017.

All responses to this consultation should be submitted to the Planning Unit via the following options:-

By Online Survey: www.lisburncastlereagh.gov.uk/LDP

By Email:

By Post:

Local Development Plan Team Civic Headquarters Lagan Valley Island Lisburn BT27 4RL

LDP@lisburncastlereagh.gov.uk

I look forward to hearing from you.

Yours sincerely

For Planning Manager

POP Notification of Publication to Section 75 Groups

FILE	⊃ <> ↑ ↓ ÷ MESSAGE	Local Deve	elopment Plan Preferred Optio	ons Paper for Lisburn & Ca	stlereagh City Counc	cil - Message (HTML)		? 📧	-	a ×	
戻 Ignore 🐰	Reply Reply Forward More -	Move	Mark Categorize Follow Unread • Up •	Translate ↓ Select →	Zoom						
Delete	Respond	Move	Tags 🕞	Editing	Zoom					~	
	Tue 04/04/2017 09:49 Local Development Plan Team Local Development Plan Preferred Options Paper for Lisburn & Castlereagh City Council										
3cc										•	
Message	🔒 Letter to Consultees.pdf										

Dear Local Development Plan Consultee and Section 75 Groups

Please see attached letter in relation to Lisburn & Castlereagh City Council's Local Development Plan Preferred Options Paper which was launched for consultation on 30th March 2017.

Kind regards

LDP Team

Appendix 20: POP Publication on Council's Website



Local Development Plan

The Council is responsible for developing a Local Development Plan (LDP) for the Lisburn Castlereagh area, working with local people, to create a clear vision of how the Council area should develop and what it will look like in the years to come.

On the 30th March the Council launched its Local Development Plan Preferred Options Paper (POP) and this marked the commencement of the eight week consultation period which closes on 25th May 2017.

Preferred Options Paper (POP)

The Council has prepared a Preferred Options Paper (POP) as part of the local development plan process in accordance with Regulation 10 of the Planning (Local Development Plan Regulations) (NI) 2015. It is intended to promote debate on issues of strategic significance which are likely to influence the preparation of our new local development plan. It is also a key opportunity for the public to shape the future plan.

The POP is a consultation paper intended to promote debate in relation to key strategic planning issues which will influence the preparation of the Council's new Local Development Plan. It provides the vision, strategic objectives, key issues and a range of possible options on how the Council will deliver new development and planned growth for the Council area. The Council's preferred options are indicated in the POP together with relevant justification.

The POP is being published along with a number of other key supporting documents which are subject to an 8 week public consultation period. These documents include a Sustainability Appraisal Interim Report (incorporating Strategic Environmental Assessment), a Sustainability Scoping Report and an Equality Impact Assessment.

Documentation

Download the Preferred Options Paper (POP) (PDF - 27MB)

Download the Appendices (PDF - 14MB)

Download the POP Summary Document (PDF-3.5MB)

To share your responses on the Preferred Options Paper (POP) documents, you can:

complete our online survey, or

download our response form and email it to LDP@lisburncastlereagh.gov.uk.

Drop-in Sessions

The Council is keen to hear the views of its residents, businesses, community and voluntary groups on its Local Development Plan Preferred Options.

Thursday 6th April, 2.00pm - 4.00pm Oak Room, Lagan Valley Island, Lisburn	
Thursday 6th April, 6.30pm - 8.30pm Oak Room, Lagan Valley Island, Lisburn	
Tuesday 11th April, 2.00pm - 4.00pm Function Suite, Bradford Court, Upper Galwally, Belfast	
Tuesday 11th April, 6.30pm - 8.30pm Function Suite, Bradford Court, Upper Galwally, Belfast	
Thursday 13th April, 6.30pm - 8.30pm Lough Moss Leisure Centre, Hillsborough Road, Carryduff	
Wednesday 19th April, 6.30pm - 8.30pm Enler Community Centre, 9 Craigleigh Drive, Dundonald	
Wednesday 26th April, 6.30pm - 8.30pm Maghaberry Community Centre, Maghaberry Road, Maghaberry	
aday 2nd May, 6.30pm - 8.30pm Hillsborough Village Centre, 7 Ballynahinch Road, Hillsborough	
tainability Appraisal	

A Sustainability Appraisal (SA) is a process that is undertaken during the preparation of the Local Development Plan. It promotes sustainable development by assessing the extent to which the emerging plan will help to achieve the environmental, economic and social objectives.

A Strategic Environmental Assessment (SEA) is to ensure a high level protection of the environment and to integrate environmental considerations into the preparation and adoption of plans. Together, these processes will ensure that the options outlined in the Preferred Options Paper (POP) are the most appropriate and sustainable, having regard to the reasonable alternatives.

Documentation

Download the Sustainability Appraisal – Scoping Report (PDF - 6MB)

Download the Sustainability Appraisal - Interim Report (PDF - 4MB)

To share your responses on the Sustainability Appraisal documents, you can:

complete our online survey, or download our response form and email it to LDP@lisburncastlereagh.gov.uk

Accessibility Comments and Complaints Cookies Copyright Disclaimer Freedom of Information Jobs Privacy Refund Policy Site Map

Accessibility Tools

Appendix 21: DPS Publication Notification Letter



Civic Headquarters Lagan Valley Island Lisburn 8T27 4RL Tel: 028 9250 9250 www.lisburncastlereagh.gov.uk



Date: 11 October 2019

Your Ref: Our Ref: LDP dPS

Dear Sir/Madam

Re: Publication of Lisburn & Castlereagh City Council Local Development Plan 2032, draft Plan Strategy

Lisburn & Castlereagh City Council is pleased to announce the next stage of its Local Development Plan with the publication of the draft Plan Strategy 2032, on Friday 11th October 2019.

As a statutory consultee under Regulation 15(c) of the Planning (Local Development Plan) Regulations (Northern Ireland) 2015, we are providing you a copy of the draft Plan Strategy, and invite you to comment on the attached documents within the specified formal consultation period, details of which are provided below.

The draft Plan Strategy will be accompanied by a number of assessments including a Sustainability Appraisal, incorporating Strategic Environmental Assessment, draft Habitats Regulations Assessment, Section 75 Equality Impact Screening Report and Rural Needs Impact Assessment, which will be available to view and download on the Council's website at <u>www.lisburncastlereagh.gov.uk</u> from Friday 8th November 2019.

The Council is conducting a **nine week period of consultation on the draft Plan Strategy from 08th November 2019 to 10th January 2020.** Please note that representations received after the closing date on 10th January 2020 will not be considered. The extended consultation period takes account of the public holidays over the Christmas period.

In advance of this and to allow further time for consideration of the detail of document, we are launching the draft Plan Strategy for a **period of pre-consultation which will run from Friday 11th October 2019 to Thursday 7thNovember 2019.** Please note that no representations should be made within this period as they will not be considered outside the formal consultation period.

You may make a representation during the formal consultation period in any of the following ways:

Details regarding a number of public events organised as part of the consultation are provided on the Council's website at <u>www.lisburncastlerea.gov.uk/LDP</u> and include the dates, times and venues of the public drop-in sessions which you are also invited to attend.

Should you require a hard copy of these documents, please advise the LDP Team at LDP@lisburncastlereagh.gov.uk within 14 days of the date of this letter. If we do not hear from you by this date it will be assumed that you are content with the digital documents.

Please note your response will be made publicly available. All published data will comply with our Local Development Plan Privacy Notice which is available on our website.

We look forward to hearing from you.

Yours faithfully

Conor Hughes Head of Planning and Capital Development

Appendix 22: DPS Publication on the Council's Website



Lisburn & Castlereagh City Council has published its draft Plan Strategy, the first stage of the new Local Development Plan 2032, for public consultation.

The Plan Strategy for Lisburn & Castlereagh City Council is the first document in a two-stage process, the second being the Local Policies Plan. Together these will constitute the council's new Local Development Plan.

The draft Plan Strategy provides the strategic direction for the council area over a 15 year period, which will be reviewed following adoption of the Local Policies Plan. The draft Plan Strategy aims to promote and deliver sustainable development by improving the overall quality of life and wellbeing across the entire council district up to 2032.

Contained within this draft plan strategy are Strategic Policies underpinned by a suite of Operational Policies which are the means of securing appropriate high quality development meeting both the needs of residents and the council. The Plan Strategy is based on six objectives which will help shape the council area over the Plan period.

Copies of the draft Plan Strategy and supporting documents are available to view and download from the links below and are available in different formats upon request.

Part 1 Plan Strategy

Part 2 Operational Policies

Supplementary Planning Guidance

Our online map viewer can be accessed on our ArcGIS page

A Summary Document of the draft Plan Strategy is also available to view and download.

Public Notice

Local Advertisement

Accompanying Assessments & Technical Supplements

The following Assessments to the draft Plan Strategy will be available to view and download from Friday 8th November 2019 in line with the commencement of the formal 9 week public consultation period.

- Sustainability Appraisal of the Draft Plan Strategy (incorporating Strategic Environmental Assessment) Sustainability Appraisal Report
- Sustainability Appraisal of the Draft Plan Strategy (incorporating Strategic Environmental Assessment) Non-technical Summary
- · Sustainability Appraisal of the Draft Plan Strategy (incorporating Strategic Environmental Assessment) Scoping Report
- · Draft Habitats Regulations Assessment Report of the Draft Plan Strategy
- · The Draft Equality (Section 75) Screening Report of the Draft Plan Strategy
- · The Rural Needs Impact Assessment of the Draft Plan Strategy

Representations to the Sustainability Appraisal, Draft Equality (Section 75) Screening Report/Draft Rural Needs Impact Assessment can be made in the following ways:

- · Online complete the relevant surveys by clicking here
- · Email email us the appropriate form below to LDP@lisburncastlereagh.gov.uk
- In writing Local Development Plan Team, Civic Headquarters, Lagan Valley Island, Lisburn, BT27 4RL

Equality Impact Screening Report Representation Form

Habitats Regulations Assessment Report Representation Form

Rural Needs Impact Assessment Representation Form

Sustainability Appraisal incorprating Strategic Environmental Assessment Representation Form

A range of Technical Supplements have also been produced which provide the evidence base to the draft Plan Strategy which will be available to view and download from Friday 8th November 2019 in line with the commencement of the formal 9 week public consultation period.

Technical Supplement 1 - Housing Growth Study

Technical Supplement 2 - Urban Capacity Study

Technical Supplement 3 - Employment Land Review

Technical Supplement 4 – Office Capacity Study

Technical Supplement 5 – Retail Capacity Study

Technical Supplement 6 - Countryside Assessment

Technical Supplement 7 - Open Space, Sport and Outdoor Recreation

Technical Supplement 8 - Local Transport Study

Appendix 23: Publication of Reps & Counter Rep Period Public Notice in Belfast Gazette



Notice details

Town and Country Planning

> Town and Country Planning Publication date:

21 February 2020, 12:00

Type:

Planning

Edition: The Belfast Gazette

Notice ID: 3495987 Notice code:

1601

TOWN AND COUNTRY PLANNING PUBLIC NOTICE - LISBURN & CASTLEREAGH CITY COUNCIL THE PLANNING (LOCAL DEVELOPMENT PLAN) REGULATIONS

(NORTHERN IRELAND) 2015 LISBURN & CASTLEREAGH LOCAL DEVELOPMENT PLAN -DRAFT PLAN STRATEGY PUBLICATION OF REPRESENTATIONS CONSULTATION DATES

In accordance with Regulation 17 of the Planning (Local Development Plan) Regulations (Northern Ireland) 2015, Lisburn & Castlereagh City Council is publishing the representations received during the statutory public consultation period for the Lisburn & Castlereagh City Council Local Development Plan 2032 draft Plan Strategy. The representations will be available for inspection for eight weeks

from 9am on Friday 21 February 2020 to 5pm on Friday 17 April 2020 at the Lisburn & Castlereagh City Council Civic Headquarters, Lagan Valley Island, Lisburn, BT27 4RL during normal office hours. They are also available for inspection on the Council's website at www.lisburncastlereagh.gov.uk/LDP.

In accordance with Regulation 18 of the above Regulations, counter representations may be made on any site-specific policy representation (which is defined in legislation as any representation which seeks a change to a development plan document by adding a site specific policy to the development plan document; or altering or deleting any site specific policy in the development plan document). Such counter representations must relate to a site-specific policy representation and must not propose any change to the draft Plan Strategy document.

Counter representations must be received by Lisburn & Castlereagh City Council by Spm on Friday 17 April 2020. Any counter representation should clearly state the reference number of the representation that it relates to. HOW TO RESPOND

Counter representations can be submitted using one of the following

methods: · Via our online consultation portal (counter representation form)

· Downloading a copy of the counter representation response form from our website and emailing it to the Local Development Plan Team at LDP@lisburncastlereagh.gov.uk or

· Requesting a copy of our counter representation response form to be posted to you (telephone 028 9250 9250) or collecting a hard copy from the Planning Unit, Civic Headquarters, Lagan Valley Island, Lisburn, BT27 4RL and returning it to the Local Development Plan team at the same address.

Further information on how to respond and how the Council will deal with counter representations made is available on the Council's website.

DATA PROTECTION

In accordance with the Data Protection Act 2018, Lisburn & Castlereagh City Council has a duty to protect any information we hold on you. The personal information you provide will only be used for the purpose of Plan Preparation.

It should also be noted that in accordance with Regulation 19 of the Planning (Local Development Plan) Regulations (Northern Ireland) 2015, the Council must make a copy of any counter representation available for inspection. The Council is also required to submit the counter representations to the Department for Infrastructure (Dfl) as they will be considered as part of the Independent Examination process. For further guidance on how we hold your information please visit the privacy section at <u>www.lisburncastlereagh.gov.uk/</u> information/privacy. Counter representations will be treated in accordance with the LDP Privacy Notice which is available to view at www.lisburncastlereagh.gov.uk/LDP or is available on request by emailing LDP@lisburncastlereagh.gov.uk.

Please note that when you make a counter representation to the Local Development Plan your personal information (with the exception of personal telephone numbers, signatures, email addresses or sensitive personal data) will be made publicly available on the Council's website.


Counter representations received after 5pm on Friday 17 April 2020 will not be considered.

www.lisburncastlereagh.gov.uk/LDP

Appendix 24: Publication of Reps & Counter Rep Period Local Advertisement

1st Advertisement (21st February 2020)

BELFAST TELEGRAPH FRIDAY FEBRUARY 21 2020



41

2nd Advertisement (28th February 2020) 40

FRIDAY FEBRUARY 28 2020 BELFAST TELEGRAPH

	CLASSIFIEDS					
	Contracts & Tenders Contracts & Tenders	Legal N	otices	Legal Notices		Legal
	Armagh City Banbridge & Craigavon TENDER	THE IN	SOLVENC	BANKRUPTCY Y (NORTHERN IRELAN	10)) ORDER
	NOTICE TO CONTRACTORS	<u>Name</u> Kerry Smith	<u>Court No</u> 19/111738	Address & Occupation Unknown, residing 2 Sinclair Ro BT19 1PE, formerly Va. 40 High BT20 5AZ, 27/11/2019, Credita	Str	reet, Banger,
	CfT_2153927 Pre-Qualification applications are invited from Constructionline Registered Electrical Contractors,	Garry Lafferty	19/115409	Unknown, 53 Creggan Road, Lo BT48 9BZ, 04/12/2019, Credito	nd	ionderry.
	under the terms of the NEC3 Short Contract, who wish to be considered for inclusion on a Select List of Contractors who will be invited to tender for the	Elizabeth McCallion	20/016088	Sales Assistant, 194 Glenpark R Omagh, BT79 &PJ, 14/02/2020, Debtars Petition		ad, Gortin,
	following project: Replacement LED Floodlighting at Portadown Rugby Football Club, Chambers Park, Portadown	Prapasri Watson	20/017058	Chef, 60 Killowen Street, Belfas 18/02/2020, Debtors Petition	ŧ	BT6 aNG,
	A shortlist of EO's will be compiled (Randomly	Brian McCallion	20/016087	Unemployed, 3 Gleniee Avenue, BT79 7EU, 14/02/2020, Debters	s P	ention
	Generated if over six Applicants) and invited to submit bids for the project. The works will be for Electrical Engineering and Associated Works over a period of # weeks and will commence not before May 2020.	Gareth James Esdale	20/013938	Unemployed, residing 14 Rodge Carrickfergus, BT38 8BE, forme 11 Loughview Village, Carrickfe BT38 7PD, <i>10/02/2020, Debtor</i> .	arily argu	residing us,
	The approximate value of the project is £80,000.00 excluding VAT.	Joanna Karen Betts	20/015943	Unemployed, 51 Mount Vernon I BT15 4BJ, 14/02/2020, Debtors	s P	etition
	The closing date for the receipt of completed Pre- Qualification Documents is 12.00 noon 20th March 2020.	Joanne McGonagle Louise Conion	20/010759	Unknown, 142 Carlton Drive, St BT82 9PT, 03/02/2020, Debtors	s Pi	etition
	Pre-Qualification Documents can be downloaded by registering with https://etendersni.gov.uk/epps/home. do (eTenders NI web site).	(Partnership)	19/105770	Fish & Chip Shop Proprietor, res 37 Derryvolgie Park, Lisburn, B1 Va Simply Fish & Chips within ti of Northern Ireland, 08/11/2019 Creditors Petition	T2: he	7 4DA,
	Northern Iroland - Ireland This project has been funded by the EUX PEACE IV Programme.	Liam Conion (Partnership)	19/105768	Fish & Chip Shop Proprietor, res 37 Denyvolgie Park, Lisburn, B1 t/a Simply Fish & Chips within t of Northern Ireland, 08/11/2019	T2. the	7 4DA,
	managed by the Special EU Programmes Body (SEUPB).	Ryan Morgan	19/107578	Creditors Petition Unknown, 14 Kirk Lane, Kilcoo, BT34 5JR, 13/11/2019, Credito	No	twry, Petition
1	TENDER OPPORTUNITY	Deminic McEvoy	19/107564	Unknown, 9 Mullandra Park, Kil BT34 5LS, 13/11/2019, Credito	co	o, Newry,
	GEOTECHNICAL SITE INVESTIGATION AT	Fergal Boyle	19/109646	Unknown, 16 Carrowbane Road Belleeks, BT35 70H, 22/11/201 Creditors Petition		
	NEWFORGE COMMUNITY DEVELOPMENT TRUST	DATED: FRI	DAY 28TH F	EBRUARY 2020		
	suitably experienced site investigation Companies for the provision of a Geotechnical Site investigation for the proposal Share Space Project at the Newforge Country Club site	THE INSO	NEWCY	THE INSOLVENCY	ſ	THE II (NORTHERN IN
	The proposed works include; boreholes, CBR/DCP testing, environmental sampling and gas & water monitoring.	(NORTHERN IRELAN Cottee On High Street Company Numb	t Limited Limited er: NIE21088	(NORTHERN IRELAND) ORDER 1989 Nitro Aaset Management Limited Company Number: NI063037		IN THE MATTER I IN CREDITO LIQ We, Tom Keena
	The estimated value of the works is £30,000.00 The works will commence in March 2020.	By Order dated 11/ abave-named comp (registered affice al Warrenpaint, Newsy	nany 185 Well Road,	By Order dated 20/02/2020, the above-named company (registered office at Unit 3,		Corporate Finan Victoris House, Street, Belfast,
	Please request the tender pask by e-mail from the following address: andy.priest@shipway.org.uk	Warrengears, Newly was ordered to be a High Court of Justic Ireland.	vound up by the	100 Church Street, Dromere, BT25 1AR) was asserted to be wound up by the High Court of	I	Scott Murray of Finance Ltd, 10 House, 15-17 S
	All requests must be received on or before 3.00pm on 3rd March with completed tenders to be returned to andy priest@shipway.org.uk on or before 4th March at 3.00pm.	Commencement of 13/06/2018 Official Receiver	winding up,	Justice in Northern Ireland. Commencement of winding up, 04/12/2019	I	Belfast, BT1 4L1 we write appair of the above na 25 February 20
	Peace			Official Receiver		NOTICE IS HERE the creditors of company which
	Northern Ireland - Ireland	THE INSOL (NONTHERN INSOL Frange UK) Company Numb	ND) ONDER 1969 Limited	THE INSOLVENT PARTMERSIOPS ORDER (NI) 1995 Simply Fish & Chips (Partnership)	I	wound up, are n 3 April 2020 to by sending to th Scott Murray of Finance Ltd, 10
	European Regional Development Fund	By Order disted 20/ the above-hamed o (registered office at	00/2020, ompery Unit 5, Antrim	By Order dated 20/02/2020, the above-named partnership (principal place of business within	Ш	Finance Ltd, 10 House, 15-17 G Belfast, BT1 4L3 of the company
1	Research Tender Call	Enterprise Agency, Road, Antrim, BT41 ordered to be your	1.J2) was d up by the	the jurisdiction of Northern Ireland) was ordered to be wound up by the High	Ш	of the amounts due to them fro and, if so reque
	safefood is responsible for promoting food safety and healthy eating on the Island of Ireland. To support our	High Court of Justic Northern Iroland. Commencement of		Court of Justice in Northern Ireland. Commencement of Winding up,	I	such further det such document
	knowledge base, we would like to invite tenders for research in the following specific projects:	09/12/2019 Official Receiver		08/11/2019 Official Receiver	I	may appear to the necessary. A not proved this
	"Communicating allergen information to consumers on the island of Ireland"	Contracts &	Tenders	Contracts & Tenders		declaration of a ontitled to distu he has not part
	"Fiscal and pricing policies related to food and non-alcoholic drinks: a review of the evidence"	(All hand size				distribution of to other dividend of debt was prove Signed: Scott M
	"Review of international practice on building 'sustainability' into national healthy eating guidelines	viewed on ou www.belfasb	ity.gov.uk/ten	ders		Jeint Liquidater
	and practical implications for policy" "Secondary analysis of dietary survey data of	Shared Space	e Project.	PEACE IV Blackmountain		(NORTHEAN IN
	children's diets on the island of ireland* The closing date for receipt of tenders is	Women's Cer	tre, Shankill.			Company N By Order dated the above-norm
	4pm Thursday 9th April 2020 safefood is committed to promoting equality of		i managed by the	European Union's PEACE IV s Special EU Programmes Body.	l	(registered attic Road, Ballyclar
	opportunity.	S Per	ireland - Iroland	Belfast City Council	Ш	ordered to be v High Court of J Northern Irelan
	For more information, visit www.safetood.ou		, Director of Phy	sical Programmes	Ш	Commencemer 05/01/2020

enders Contracts & Tenders	Legal No	otices	Legal Notices	Legal	Natices	Legal Notices	Public Notices	Public Notices
rmagh City anbridge	THE IN	SOLVENC	BANKRUPTCY Y (NORTHERN IRELAN	ID) ORDER	1989	THE INSOLVENCY (NORTHERN IRFLAND) OPDER 1585 IN THE MAITUR OF CARNAWY LTD IN CREDITORS' VOLUNTARY	Lisburn å Gastierwagh	Mr David Burns Chief Executive
rough Council TENDER	Name	Court No	Address & Occupation		Date of Order	LIQUIDATION We, Tom Keenan of Keenan Corporate Finance Ltd, 10th Floor	City Council www.li	sburncastlereagh.gov.uk
O CONTRACTORS	Kerry Smith	19/111738	Unknown, residing 2 Sinclair Ro BT19 1PF, formerly t/a 40 High 3 BT20 5AZ, 27/11/2019, Creditor	Street, Banger,	17/02/2020	Votoria House, 15–17 Gloubester Street, Belfast, BT1 4LS and Scott Murray of Keenan Corporate Finance LS4, 19th Fiper Votoria	Tewn and Country Planning PUBLIC NOTICE – LISBURN & CASTL THE PLANNING (LOCAL DEVELOPME (NORTHERN INFLAND) 2015	
n applications are invited from Registered Electrical Contractors,	Garry Lafferty	19/115409	Unknown, 53 Creggan Road, Lo BT48 9BZ, 04/12/2019, Creditor		20/02/2020	Hause, 15-17 Gloscester Street, Belfast, 871 4LS, give notice that we were appainted joint liquidators	USBURN & CASTLEREAGH LOCAL D STRATEGY PUBLICATION OF REPRES	EVELOPMENT PLAN - DRAFT PLAN IENTATIONS
of the NEC3 Short Contract, who dered for inclusion on a Select List tho will be invited to tender for the	Elizabeth McCallion	20/016088	Sales Assistant, 194 Gienpark R Omagh, BT79 8PJ, 14/02/2020, Debtors Petition		20/02/2020	of the above named company on 26 February 2020. NOTICE IS HEREBY GIVEN that the creditors of the above named	CONSULTATION DATES In accordance with Regulation 17 of 0 Plan) Regulations (Northern Ireland) 2	he Planning (Local Development
t: Replacement LED Floodlighting agby Football Club, Chambers Park,	Prapasri Watson	20/017058	Chef, 60 Killowen Street, Belfast 18/02/2020, Debtors Polition	, BT6 aNG,	20/02/2020	company which is being voluntarily wound up, are required, on or before 3 April 2020 to prove their debts	Council is publishing the representation public consultation period for the Lists	ins received during the statutory um & Castlereigh City Council Local
's will be compiled (Randomly	Brian McCallion	20/016087	Unemployed, 3 Gleniee Avenue, BT79 7EU, 14/02/2020, Debters		20/02/2020	by sending to the undersigned, Scott Murray of Keenan Corporate Finance Ltd, 10th Floor Victoria	Development Plan 2032 draft Plan Sir The representations will be available fo on Friday 21 February 2020 to Spin o	r inspection for eight weeks from Sa
er six Applicants) and invited to submit ect. The works will be for Electrical Associated Works over a period of 8 commence not before May 2020.	Gareth James Esdale	20/013938	Unemployed, residing 14 Rodge Carricklergus, BT38 8BE, former 11 Loughview Village, Carrickfor BT38 7PD, 10/02/2020, Debtors	rly residing rgus,	20/02/2020	House, 15-17 Gloscenter Street, Beitast, 311 4LS, the jaint liquidator of the company, written statements of the amounts they claim to be due to them from the company and. If an ensuetted, is previde	& Castlerengh City Council Civic Hendo BT27 4RL during normal office hours. T on the Council's website at <u>www.lisbu</u> In accordance with Regulation 18 of t	uarters, Logan Valley Island, Lisburn, They are also available for inspection meastlerwagh.gov.uk/LDP he above Regulations, counter
e value of the project is £80,000.00	Joanna Karen Betts		Unemployed, 51 Mount Vernon R BT15 4BJ, 14/02/2020, Debtors	Petition	20/02/2020	such further details or produce such documentary evidence as may appear to the liquidator to	representations may be made on any (which is defined in legislation as any to a development plan document by a development plan document or altert	representation which seeks a char- dding a site specific policy to the
for the receipt of completed Pre- cuments is 12.00 noon 20th March 2020.	Joanne McGonagle	20/010759	Unknown, 142 Carlton Drive, Str BT82 9PT, 03/02/2020, Debtors	Petition	20/02/2020	be necessary. A creditor who has not proved this debt before the declaration of any dividend is not entitled to disturb, by reason that	in the development plan document). S relate to a site-specific policy repre- any change to the draft Plan Strate-	uch counter representations must sentation and must not propose
n Documents can be downloaded by https://etendersni.gov.uk/epps/home. web site).	Louise Conlon (Partnership)	19/105770	Fish & Chip Shop Proprietor, real 37 Derryvolgie Park, Lisburn, BT t/a Simply Fish & Chips within th of Northern Ireland, 08/11/2019 Creditors Petilion	27 4DA, he jurisdiction	20/02/2020	he has not participated in it, the distribution of that dividend or any other dividend declared before his debt was preved. Signed: Scott Murray	Counter representations must be nece Council by Spm on Friday 17 April 24 should clearly state the reference num relates to.	ived by Lisburn & Castlereagh City 320. Any counter representation
eace	Liam Conion (Partnership)	19/105768	Fish & Chip Shop Proprietor, resi 37 Derryvolgie Park, Lisburn, BT t/a Simply Fish & Chips within th	27 4DA, he jurisdiction	20/02/2020	Jeint Liquidster	HOW TO RESPOND Counter representations can be subm methods: + Via our anime consultation partial (or	
een funded by the EU's PEACE IV Programme, pecial EU Programmes Body (SEUPB).	Rvan Morgan	19/107578	of Northern Ireland, 08/11/2019 Creditors Petition Unknown, 14 Kirk Lane, Kilcoo, I		21/02/2020	INSOLVENCY (NORTHERN IRELAND) ORDER 1989 CALAMITY LIMITED Professor (New 2 Approxime News)	 Downloading a copy of the counter- our website and emailing it to the Li LOP@lisbumcastlereagh.covus or 	representation response form from
	Deminic	19/107564	BT34 5JR, 13/11/2019, Creditor Unknown, 9 Mullandra Park, Kilo	rs Petition	21/02/2020	Registered Office: 2 Annesley Manor, Hillsborough, Co. Down. 8726 55H Company Humber: NIE25810	LDP-Bitsburncastlereagn.gov.uk or Requesting a copy of our counter rep posted to you (telephone 028 9250 9	
ENDER OPPORTUNITY	McEvey		BT34 5LS, 13/11/2019, Creditor	rs Petition		NOTICE IS HEREBY GMEN pursuant to Article 84 of the insolvency (Northern Instand) Order 1989, that a	Planning Unit, Divic Headquarters, La and returning it to the Local Developm	gan Valley Island, Lisburn, BT27 4RL
FOR HNICAL SITE INVESTIGATION	Fergal Boyle	19/109646	Unknown, 16 Carrowbane Road, Bellecks, BT35 70H, 22/11/201		21/02/2020	Meeting of the Creditors of the above- named Company will be held at the	Further information on how to response counter representations made is avail	
AT OMMUNITY DEVELOPMENT TRUST			Creditors Petition			offices of Arthur Boyd & Company, Sh Floer Causeway Tever, 4 James	DATA PROTECTION	able on the Gourke's website.
	DATED: ERIT	NAV 28TH F	EBRUARY 2020			Street South, Reffast, 812 80M on 10 March 2020 at 11.00am for the purposes mentioned in Articles 85 to	In accordance with the Data Protection	n Act 2018, Lisburn & Castlereagh
ity Development Trust invite tenders from d Site Investigation Companies for the	DATED. PAR	20111			GLVENCY	87 of the issolvency (Northern Instand) Order 1983.	City Council has a duty to protect any personal information you provide will	only be used for the purpose of Plar
schnical Site Investigation for the proposed It at the Newforge Country Club site	THE INSOL	VENCY	THE INSOLVENCY	INORTHERM INE	AND) ORDER 1989 F OB ESTATES NI LTD	Darren McMath or Paula Watson of Arthur Bayd & Company.	Preparation. It should also be noted that in accorda	nce with Regulation 19 of the
a include; boreholes, CBR/DCP testing, pling and gas & water monitoring,	Cottee On High Street Company Number	Limited Limited r: NI621088	(NORTHERN IRELAND) ORDER 1989 Nitro Asset: Management Limited Company Number: NIO53037	IN CREDITOR LIQU	ES' VOLUNTARY Dation	Sh Floer Causeway Tower, 9 James Street South, Belfast, BT2 KDV, who are qualified to act as insolvency Practitioners, during the period	Planning (Local Development Plan) Re the Council must make a copy of any for inspection. The Council is also req-	gulations (Northern Ireland) 2015, counter representation available
a of the works is £30,000.00 The works will h 2020.	By Order dated 11/1 abave-named comp	any	By Order dated 20/02/2020, the shove-named company	We, Tom Keenon Corporate Financi Victoria House, 13	e Ltd, 10th Floor	Practitioners, during the period before the day on which the meeting is to be held, will famish streditors	representations to the Department for considered as part of the independent	Infrastructure (D1) as they will be
tender patk by e-mail from the following	(registered office at Warrenpaint, Newry,	BT24 3R5)	(registered office at Unit 3, 100 Church Street, Dromere,	Street, Bellast, B Scott Murray of K	F1 4LS and leenan Corporate	free of charge with such information concerning the company's affairs as	guidance on how we hold your inform of www.lipbume.or/iereanh.gov.uk/	ation please visit the privacy section
stiðshipway.org.uk	was ordered to be w High Court of Justice	ound up by the r in Northern	8T25 1A4) was ordered to be wound up by the High Court of	Finance Ltd, 10th House, 15-17 Glo	excepter Street.	they may reasonably require.	Counter representations will be treate Notice which is available to view at w	d in accordance with the LOP Priva
e received on or before 3.00pm on 3rd March ders to be returned to	ireland. Commencement of v	winding up,	Justice in Northern Ireland. Commencement of winding up,	Baltast, BT1 4LS, we were appair &	, give natice that ed joint liquidators	Creditors wishing to vote at the meeting must (unless they are individual creditors attending in person) send their proces to Arthur	or is available on request by emailing	LDP@lisbumcastlereagh.gox.uk,
ray.org.uk on or before 4th March at 3.00pm.	13/08/2018 Official Receiver		04/12/2019 Official Receiver	of the above nam 26 February 2020 NOTICE IS HEREB	2. Y GIVEN that	Boyd & Company, 9th Floor Causeway	Please note that when you make a co Development Plan your personal infor personal telephone numbers, signatur	nation (with the exception of
ace 🛄	THE INSOL	VENCY	THE INSOLVENT PARTNERSHIPS	wound up, are re-	a being voluntarily quired, on or before	BT2 8DN by no later than Monday 3 March 2020. Dated: 27 February 2020 BY ORDER OF THE BOARD	personal data) will be made publicly a Counter representations received a	
rn Ireland - Ireland	(NONTHERN INITAN Frange UK L Company Number	Linited r: NIF22304	GRDER (NI) 1995 Simply Fish & Chips (Partnership)	3 April 2020 to pr by sending to the Scott Murray of K	undersigned, leenan Corporate	Christopher Brown – Director	will not be considered. www.lisburneestlercogh.gov.uk/LD	<u>P</u>
Development Fund	By Order stated 20/0 the above-named co (registered office at	mpers'	By Order dated 20/02/2020, the above-named partnership industrial place of buildens within	Finance Ltd, 10th House, 15-17 Gla Belfast, BT1 4LS,	sucester Street, the joint liquidator	THE INSOLVENCY	Legal Notices	Legal Notices
	Enterprise Agency, 5 Road, Antrim, BT41	18 Greystane 1.JZ) was	(principal place of business within the jurisdiction of Northern Ireland)	of the company, y of the amounts th	written statements wy claim to be	(NORTHERN IRELAND) ORDER 1889 DB. Computer Solutions Ltd		
der Call	ardered to be wound High Court of Justice		was ordered to be wound up by the High Court of Justice in Northern Ireland.	due to them from and, if so request such further deta	ted, to provide	Company Number: NI607157	Notice of Application for HMO Licence Under The Houses In	In The Matter Of The Insolvency (Northern Irelan
nsible for promoting food safety and the island of Ireland. To support our	Northern Ireland. Commencement of v	winding up,	Commencement of winding up, 06/11/2019	such documentar may appear to the	y evidence as	By Order dated 20/02/2020, the above-named company	Multiple Occupation (Notice of Application) Regulations	Order 1989
we would like to invite tenders for	09/12/2019 Official Receiver		Official Receiver	be necessary. A c not proved this de	reditor who has	(registered office at 190 Cavehill Road, Belfast, BT15 SEQ was ordered to	(Northern Ireland) 2019 Mr Eddle Fung & Ms Kerina Chau	And In The Matter of Mr Diarmuid McGarry
lowing specific projects: allergen information to consumers		-		declaration of any entitled to disturb	v dividend is not	be wound up by the High Court of Justice in Northern Ireland.	publishes Notice of Application for a HMO Licence for a property	(Bankrupt)
reland"	Contracts &	Tenders	Contracts & Tenders	he has not partici distribution of the	ipsted in it, the st dividend or any	Surprise in Northern Ireland. Commencement of winding up, 03/01/20/20	at 12 Usterville Garden, Belfast BT9 78A. The proposed	In the matter of Mr Diarmuid McGamy residing at 18 Galwa
ng policies related to food and inks: a review of the evidence"				other dividend de debt was preved.	clared before his	Official Receiver	occupancy is for 9 people. The HMOs is within the Belfast	Avenue Belfast BT8 7AT and whose occupation is that of
national practice on building	All tendering o viewed on our	website at	rendera	Signed: Scott Mu Joint Liquidator	тау		City Council district, and the licence application will be	an Accountant
to national healthy eating guidelines	www.belfastc	ity.gov.uk/ter		THE IN:	GUNNCY	THE INSCRIMENCY	submitted to Belfast City Council. Any person wishing to make	A first and final dividend is intended to be declared in the
plications for policy" ysis of dietary survey data of	Shared Space	Project.	PEACE IV Blackmountain	(NORTHEAN IRE)	AND) ORDER 1969	(NORTHERN IRELAND) ORDER 1989	representations in response	above matter within a period o 4 months from the last date for
vsis of dietary survey data of n the island of ireland"	PQQ 4123 - P Women's Cen	QQ for ICT fo	r PEACE IV Shared	Company Nur	mber: NID43385	Leisure Tours NI Limited Company Number: NI627304	to this notice should do so in writing to Belfast City Council,	receiving preefs from creditor
or receipt of tenders is	These projects a	re funded by th	European Union's PEACE IV	By Order dated 2 the above-name	d company	By Order dated 20/02/2020, the above-named company	stating in general terms the nature of those representations,	The last date for receiving pro from creditors is 27 March 20
	Programme and	managed by th	e Speciel EU Programmes Body.	(registered affice Road, Ballyclare,	at 184 Roshee	(registered office at 20a Did Belfast	not later than 28 days beginning with the date on which the	David J Bennett
h April 2020	- Door	0.00	550 Bullet					
	Northern	ICE	Belfast City Council	Andered to be we High Court of Jus Northern Ireland. Commencement	sund up by the stice in	Road, Lame, 8740 25H) was ordered to be wound up by the High Court of Justice in Northern Ireland. Commencement of winding up.	Council publishes a natice under Regulation 4 of the above HMD (Notice of Application) Regulations. Belfast City Council,	Date 28 February 2020 Insolvency Practitioner 9 Londonderry Avenue Comber

Appendix 25: Notification to Consultees that Reps have been published

FILE M	ESSAGE							
िह्ल Ignore 💙 🎝 Junk ד Del	ete Reply Reply Forward In More -	² Inbox ♀ To Manager ■ Team Email	- K.4	💼 Rules ▼ 🔊 OneNote 🗊 Actions ▼	😪 Mark Unread ₩ Categorize + ► Follow Up +	Translate	Q Zoom	
Delete	Respond	Quick Steps	G.	Move	Tags 🗔	Editing	Zoom	~
Fri 21/02/2020 09:38 Local Development Plan Team Notification of Publication of Representations to Lisburn & Castlereagh City Council's Draft Plan Strategy and Counter Representation Period								
To Local Development Plan Team								
Bcc								

In accordance with Regulation 17 of the Planning (Local Development Plan) Regulations (Northern Ireland) 2015, Lisburn & Castlereagh City Council is publishing the representations received during the statutory public consultation period for the Lisburn & Castlereagh City Council Local Development Plan 2032 draft Plan Strategy.

In accordance with Regulation 17(1)(e) of the above Regulations, the Council is notifying you as a consultation body of the fact that the representations to the draft Plan Strategy are available for inspection, and the place and times they can be inspected.

The representations are available for inspection for eight weeks from **9am on Friday 21 February 2020 to 5pm on Friday 17 April 2020** at the Lisburn & Castlereagh City Council Civic Headquarters, Lagan Valley Island, Lisburn, BT27 4RL during normal office hours. They are also available for inspection on the Council's website at www.lisburncastlereagh.gov.uk/LDP.

Ŧ

Yours sincerely

LDP Team

Appendix 26: Notification to those who made a Rep to the DPS that Reps have been published

MESSA		ublication of Representations	to Lisburn & Castlereag	h City Council's Draft	: Plan ? 🖪	3 — 🗆	×
िह्त Ignore	Reply Reply Forward In More *	[™] Inbox ^ ♀ To Manager ♥ ☞ Team Email ♥	Move	😪 Mark Unread 👬 Categorize ▾ ► Follow Up ▾	Translate	Q Zoom	
Delete	Respond	Quick Steps 5	i Move	Tags 🗔	Editing	Zoom	~
Local	02/2020 10:38 Development Plan Team ation of Publication of Representations	to Lisburn & Castlereagh Cit	y Council's Draft Plan Str	ategy and Counter Re	epresentation Peri	od	
То							

Dear Sir/Madam

In accordance with Regulation 17 of the Planning (Local Development Plan) Regulations (Northern Ireland) 2015, Lisburn & Castlereagh City Council is publishing the representations received during the statutory public consultation period for the Lisburn & Castlereagh City Council Local Development Plan 2032 draft Plan Strategy.

In accordance with Regulation 17 (1)(f) of the above regulations, the Council is notifying those persons who have made and not withdrawn a representation to the draft Plan Strategy of the fact that these representations are available for inspection, and the place and times they can be inspected.

The representations are available for inspection for eight weeks from **9am on Friday 21 February 2020 to 5pm on Friday 17 April 2020** at the Lisburn & Castlereagh City Council Civic Headquarters, Lagan Valley Island, Lisburn, BT27 4RL during normal office hours. They are also available for inspection on the Council's website at <u>www.lisburncastlereagh.gov.uk/LDP</u>. Yours faithfully

LDP Team

Appendix 27: Joint Consultation Events with Community Plan

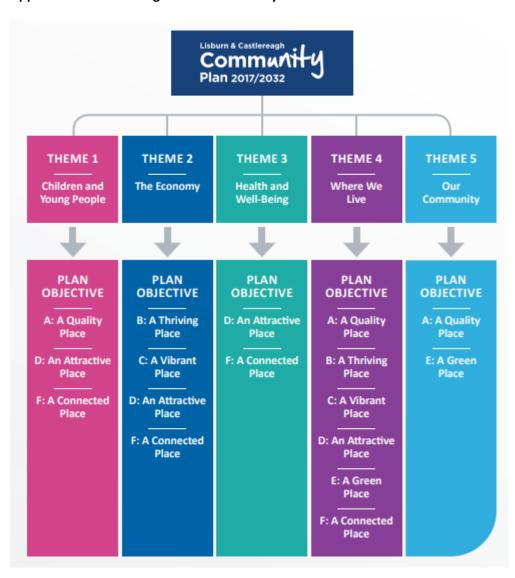
Pre-POP Publication Events

Date	Event	Venue
27 th July 2015	Community Engagement Session	Dromara Hall
29 th July 2015	Community Engagement Session	Hillsborough Village Community
		Centre
3 rd August 2015	Community Engagement Session	Glenaiden Centre, Glenavy
5 th August 2015	Community Engagement Session	Island Civic Centre
5 th August 2015	Community Engagement Session	Island Civic Centre
10 th August 2015	Community Engagement Session	Enler Centre
12 th August 2015	Community Engagement Session	Bradford Court
12 th August 2015	Community Engagement Session	Lough Moss
13 th August 2015	Community Engagement Session	Drumbo Orange Hall
20 th August 2015	Community Engagement Session	Maghaberry Community Centre
July / August 2016	Community Planning Thematic	Various Locations
	Workshops – Economic, Environmental &	
	Social Well-Being	
18 th November 2016	Joint Community Plan & LDP Workshop	Civic Centre, Lagan Valley Island
Feb / March 2017	Community Plan Workshops	Various Locations

Pre-DPS Publication Events

Date	Type of Event	Торіс
18 May 2017	Public event	Launch of Community Plan
4 October 2017	Themed workshop	Our Community
4 October 2017	Themed workshop	Health and Wellbeing
5 October 2017	Themed workshop	Children and Young People
9 October 2017	Themed workshop	The Economy
9 October 2017	Themed workshop	Where We Live
6 November 2017	Themed workshop	Children and Young People
6 November 2017	Themed workshop	Health and Wellbeing
9 November 2017	Themed workshop	The Economy
9 November 2017	Themed workshop	Where We Live
13 November 2017	Themed workshop	Our Community
31 January 2018	LPD and Community Plan Links Meeting	All themes
3 May 2018	Themed workshop	Where We Live
11 June 2018	Public launch of Community Plan Action Plan	All outcomes and themes
22 August 2018	LPD and Community Plan Links meeting	All themes
18 September 2018	Themed workshop	Where We Live
6 December 2018	Themed workshop	Where We Live

7 December 2018	LPD and Community Plan Links meeting	All themes
9 January 2019	LPD and Community Plan Links meeting	All themes
23 January 2019	Public consultation event	Action Plan
20 March 2019	Themed workshop	Where We Live
10 May 2019	Workshop with Stratagem	All links between LDP and Community Plan



Appendix 28: LDP linkages with Community Plan

Appendix 29: Minutes of Consultation & Engagement Workshops

LISBURN AND CASTLEREAGH CITY COUNCIL (LCCC) LOCAL DEVELOPMENT PLAN WORKSHOP WITH NEIGHBOURING COUNCILS FRIDAY 21 JUNE 2019

ATTENDEES:

Frank McGlone (FMcG) - Facilitator Conor Hughes (CH)- LCCC Lois Jackson (LJ) - LCCC Adam Smyth (AS) - LCCC Peter McFadden (PMcF) - LCCC Joanne Doran (JD) - LCCC Michael McGrath (MMCG) - LCCC Stephen Kennedy (SK) - LCCC Michael McQuiston (MMcQ) - NMD Maria Fitzpatrick (MF) - NMD Andrew Hay (AH) - NMD

Helen Stoops (HS) - ABC Colm Gallagher (CG) - ABC Robert Newell (RN) - DFI Danielle Rush (DR) - DFI Keith Sutherland (KS) - BCC Dermot O'Kane (DO'K) - BCC Ann McCullough (AMcC) - ANDBC Leona Maginn (LM) - ANDBC Nuala McAlister (NMcA) - LCCC Amanda Herron (AH) - LCCC

No	Item	Action
1.	INTRODUCTION	
	FMcG introduced himself as the facilitator for the meeting and outlined his role and general proceedings for the Workshop.	
	CH welcomed everyone to the meeting and gave an overview of the purpose of the workshop.	
2.	Council Growth Strategies	
	 LJ discussed the Council's growth strategy making reference to settlements, infrastructure, regional policy growth, development limits and sustainable travel. Comments: CG - queried the timeframe of the Plan (2017-2032). LJ – advised that it is aligned to the Council's Community Plan. RN – asked should there be detail in this section where the growth is going LJ-advised this forms the basis of the next 6 chapters that follow on. DO'K – questioned how does West Lisburn sit with sequential approach LJ –explained that this is set in the Housing Growth chapter. It is currently within the existing settlement limits Housing will support employment zoning already on that site. Only area for strategic housing growth outside existing settlement hierarchy identified in Plan Strategy. Identified as strategic housing and employment. CG – queried why housing was needed here if already meeting HGI 	

	 L) – Explained that having assessed the growth strategy this provides a measured approach to housing growth and ensuring that sufficient land supply over 15 years. DO'K – queried whether it would be subject to phasing L) –advised that we needed to look at how the site will be delivered over the lifetime of the plan. PMcF commented this may not be delivered in first 5 years of the plan. DO'K – queried how the Knockmore Road will be delivered and if it will be through a Section 76 Agreement? L) – The road is subject to a current planning application and due process. AMcC raised concerns from ANDBC members regarding the impact of transport/road links within their council area at Millmount, Dundonald. AH also expressed concerns that infrastructure tended to be directed largely towards Belfast. PMcF– re Millmount the road is going to be provided as part of the Article 40 Agreement. Public transport has improved ie the Glider service and the Park and Ride. There are ongoing discussions with Translink to examine the possibility of another Park and Ride around Cairnshill / Carryduff (Local Policies Plan). AMcC- stated that there are issues with different Dfl Roads divisions who do not join up. This should be taken up with Dfl. L) – agreed that as a way forward we need to explore our joint relationship with Dfl. AH – stated that the upgrade of Saintfield to town status may have implications on roads. PMcF – suggested a joint meeting with DFl Roads would be beneficial for all councils and also confirmed that the Local Transport Study for each Council was complete. ACTION: Meeting to be arranged between Councils and Dfl Roads 	
		CH to raise with Dfl
3.	Housing Growth	
	PMcF gave an overview of housing growth regarding housing,	
	employment, modes of transport, good design in city centres to	
	encourage people to live there and rural towns staying vibrant. He also said there would be minimal changes to PPS 21 or how it would	
	be delivered.	
	Comments:	
	HS – Commented that parking issues at Moira train station is	
	a constant issue raised by ABC Members.	
	PMcF – advised that discussion would be required with	
	Translink as the operator.	

		1					
	CH – advised ongoing discussions were taking place with						
	Translink regarding providing Park and Share facilities at						
	Moira.						
	 DO'K – Queried approach regarding single housing in the 						
	countryside .						
	PMcF – Policy going forward has not changed, (minor						
	amendments). Expected that the number of new builds in the						
	countryside may drop, however the 2 nd tranche of farm						
	dwellings post implementation of PPS21 may now be coming						
	forward. We have worked with Members in defining						
	countryside policies. No departure from PPS, no further						
	opportunity for extra countryside dwellings.						
	• HS – Queried the housing windfall figures.						
	PMcF – explained that it depends on how windfall is						
	considered, we have tried to predict windfall based on past						
	trends to be as precise as possible.						
	LJ – There is no guidance in NI but we are looking at the						
	mainland and considering how this is factored.	atatthetheds in the m cominglern pastheburn e still to shouldhy ande rural councilrought e to stay cafes, ngneed to yP would 30 sites d ho ha ndactory ng ostly					
	 AH queried if 50% of all housing will be focused on Lisburn 						
	City. PMcF advised this is the case and many units have still to						
	be delivered or are ongoing. AH queried if this figure should						
	be shared throughout the hierarchy.						
	LJ advised that Lisburn City is at the top of our hierarchy and						
	most of our sites are already committed.						
	PMcF said there were no drastic changes to housing policy. The						
	emphasis would be on sustainable development in urban and rural						
	areas and all policies would be to help drive growth in the city council area.						
4.	Economic Growth						
	As discussed economic growth in LCCC and how it would be brought						
	forward. The Local Development Plan would encourage people to stay						
	in town centres through providing leisure , recreation, offices, cafes,						
	restaurants opening late also utilising shop space by developing						
	apartments above shops.						
	Online shopping and its increase was discussed as well as the need to						
	maintain primary retail frontages to encourage people into city						
	centres.						
	Comments:						
	HS – queried details of employment land						
	AS- explained that zoned sites as set in the draft BMAP would						
	be retained through transitional arrangements - over 30 sites						
	currently being assessed through an Employment Land						
	Review. From the BMAP zoned sites, approximately 240 ha						
	remain undeveloped (includes 50% of the Blaris site and						
	Purdysburn).						
	• AMcC– queried the position with the old Rolls Royce factory						
	while queried the position with the old hold hold to yee holder,						
	AS— it is defined as employment land (previous planning						
	AS- it is defined as employment land (previous planning						
	AS- it is defined as employment land (previous planning application has now expired). Other application for mostly						
	AS- it is defined as employment land (previous planning						

	 KS- Queried whether the Maze was included within the Employment Land Review? LJ - advised that this sits out with the study however would be retained as a Strategic Land Reserve as per existing Plan. HS - Queried whether there were any plans to improve roads at the Maze AS advised of current planning application for Knockmore Link road which would enable a spur to the Maze. 	
5.	Town Centres, Retailing & Offices	
	 U gave an overview of the retailing hierarchy including Lisburn City Centre, the town centres of Hillsborough, Moira and Carryduff, the District Centre at Forestside and Local Centre at Dundonald. Comments: HS – advised that they would need to know more detail around proposals for Sprucefield before commenting. AMCC– ANDBC have similar issues re retailing in Bangor with Bloomfield impacting on town centre. U – Currently looking at BMAP designations and considering how to improve connectivity in Lisburn, and identify where improvements can be made, e.g. Carryduff where there is a lack of sense of place. It is hoped that the new shopping centre development will address this. DO'K– Asked how the vitality of Lisburn City Centre would be ensured. L) advised we need to look at getting people back living in the City Centre. By creating more offices it is hoped that people will be encouraged to come back in. AS advised the Council has utilised the shopfront scheme and a public realm scheme. AH – stated that Newry has similar issues and queried how we would address Living Over the Shops L) – acknowledged the need to explore funding with the relevant Department (DFC) to get them to re- open a grant programme. It would be difficult to implement through retro- fitting (e.g. issues retaining access to top floor above shops which did not have a separate entrance). KS – queried if LCCC is using existing boundaries with possible mixed use policies? L) – Confirmed that this was the case through transitional arrangements for town centre boundaries within the hierarchy. AH– Questioned what was LCCC's approach to Primary Retail Core L) – Explained that this was considered for Lisburn City Centre and there are no plans to change it at Plan Strategy Stage, however it may be considered at the Local Policies Plan Stage. PMcF– explained policy was trying to retain frontage to 	
	strengthen city centre	

	 AMcC – advised they were looking at flexible working / hot desking to stop people having to travel. AH – outlined that rural Broadband is an issue to enable people to work at home. KS– queried if Sprucefield falls outside of the hierarchy LJ– advised the Council was taking advice if this sits within or outside hierarchy. PMcF commented that Sprucefield was recognised as a Regional Shopping Centre having evolved over time, SPPS is silent on Sprucefield and it may be a matter for the RDS to define. AH queried with ABC Council the situation at The Outlet at Banbridge. HS responded that leisure has been included to encourage mixed use at the site, however Members want employment to be also considered. KS queried if the Office Study identified office development at West Lisburn. LJ confirmed that additional high quality and density office space is required - study identified current limitations re what can be provided in the City Centre. DO'K queried how this sits with the SPPS – LJ advised this was supported by the evidence base. 	
6.	Tourism & Open Space	
	 AS gave an overview about Tourism within the Council area and the opportunities that existed for expanding the existing tourism base, such as Historic Royal Palaces at Hillsborough. The Council benefited from the Major asset of the Lagan Valley Regional Park and was looking at addressing Strategic Greenways. Comments: HS – advised that ABC Greenways are not as advanced as LCCC but looking to protect land for Greenways. Representations were received to the POP re: using disused railway land. Heritage Tourism is being considered in Armagh. ABC will be retaining the policy direction with an exception to open space within NIHE estates that may attract anti-social behaviour. CG – advised that Strategic greenways at Aghalee within the ABC Council area. LJ advised that the team had met with Sustrans regarding carrying out a feasibility study but would like to meet with ABC council to discuss further especially at the LPP stage. DO'K – BCC has a new OS Strategy which would be published that week, looking at connectivity and would like to discuss with surrounding councils. MMCQ advised that ANDBC have a Green and Blue Strategy and are trying to link this to tourism. Current policy is restrictive but the Council wish to provide for further development at Strangford Lough. 	
	 CG – queried if LCCC had any specific policy in relation to Lough Neagh 	

	 LJ- explained that there was only a small section of the Lough in the Council area with 2 landing sites on it. We intend to keep the AOHSV designation in order to protect it. KS- queried if the Council would protect land for Strategic Greenways through policy LJ- advised that this would form part of the policy for protecting disused transport routes for the future but may need to look at this further at LPP stage. 	
7.	Summary/Conclusion re LCCC Approach (Without Prejudice*)	
	LCCC Growth Strategy	
	Group did not raise any major issues with approach outlined.	
	Housing Growth	
	Group acknowledged that there had been no detailed	
	discussion around affordable housing. This is a complex and	
	detailed policy area with many issues between NIHE, DfC and	
	the Housing Associations as to how this should be addressed.	
	Affordable Housing Seminar on Wednesday 26/06/2019. It	
	was agreed that no singular policy will fit every council, and	
	evidence would be required tailored for each Council area.	
	Employment Growth	
	Group did not raise any major issues with approach outlined	
	and there was broad support for the Employment Land	
	Review.	
	Retailing & Offices	
	Group advised that more information on the approach to	
	Sprucefield would be useful.	
	Group acknowledged proposal for further office space	
	provision within West Lisburn/Blaris	
	Tourism / Open Spaces	
	Group did not raise any major issues re tourism or open	
	space. Group welcomed the opportunity for working together	
	on key initiatives, such as the Strategic Greenways and LVRP	
8.	CLOSE OF MEETING	
	The meeting ended with no further questions. It was agreed the	
	minutes would be shared with attendees. Further Workshop to be	
	convened on Friday 28 th June 2019.	
	,	

*Lisburn and Castlereagh City Council would like to thank attendees for their active participation in the Workshop. It us acknowledged that all comments are made without prejudice. Councils and attendees reserve the right to comment on detailed aspects of the Plan as part of formal publication on the Plan Strategy. No comment should be taken to mean a formal response from the respective Council.

LCCC LOCAL DEVELOPMENT PLAN WORKSHOP 28 JUNE 2019

ATTENDEES:

Frank McGlone (FMcG) – Facilitator Conor Hughes (CH) - LCCC Lois Jackson (LJ) - LCCC Adam Smyth (AS) - LCCC Peter McFadden (PMcF) - LCCC Joanne Doran (JD) - LCCC Michael McGrath (MMcG) - LCCC Michael McQuiston (MMcQ) - NMD Maria Fitzpatrick (MF) - NMD Andrew Hay (AH) - NMD Julie Brown (JB) – ABC Damien Mulligan (DM) – ABC Catherine McKinney (CMcK) – Dfl Ann McCullough (AMcC) – ANDBC Sinead Boyle (SB) – ANDBC Mark Whittaker (MW) – BCC Anne Doherty (AD) – BCC Tony Rafferty (TR) – Dfl Danielle Rush (DR) – Dfl Stephen Casey (SC) - LCCC Amanda Herron (AH) - LCCC

No	Item	Action
9.	INTRODUCTION	
	FMcG introduced himself as the facilitator for the meeting and introduced LJ from LCCC Planning who welcomed everyone to the meeting and gave a brief overview of the purpose of the workshop.	
10.	Transport	
	 LJ discussed the area challenges, local transport Study, sustainable travel and greenways. Comments: LJ – expecting a draft of the Local Transport Study at the end of August 2019. TR - advised Hillsborough is being surveyed next week. Information of the study will be transferred into wider Transport Strategy. LJ – issues to be ironed out regarding Dundonald, also 3 strategic sites not modelled. AH – queried if trans-boundary transport issues had been considered? LJ – No, just within council boundaries. ANDBC have identified new strategic sites in their Plan Strategy that have never been modelled, ours have come from extant plan. TR – further evidence base on Lisburn developed which should be available next week. BMA Transport Plan should be available by August / September 2019. LJ – Gordon Clarke, SUSTRANS looking at greenway from Belfast to Lough Neagh. Advised it would be useful to look at 	
	this jointly with ABC and BCC. We can only look at an indicative line at the minute but would need to join up to look at an overall route. BCC agreed but said detail needs to be considered at local policies stage, ensuring development is not permitted in the wrong place.	

		
	 AH – asked who was responsible for protected routes? DR, advised all to follow guidance issued from DFI (re: restricting access onto Protected Routes). L) – there are no updated maps of protected routes. DR– said she will take this back but it would be useful to meet with DFI Roads (Operational) and all councils as advice is inconsistent. AH – Park & Ride is intended for Ballynahinch as part of the by-pass project, it should be ready but no funding is in place yet. TR - even if all projects come on board, due to growth aspirations of all Councils, Belfast is only going to become even more congested. PMcF– this has been queried, growth aspirations, which is high in Belfast and the resultant impact on congestion. AD – lots of proposals in Belfast Metropolitan Transport Plan not initiated, people are still driving and there is a need to put measures in place. AMcC – people are still driving into Belfast on their commute because they can. AH – queried what is happening with the Park and Ride Super Route. LJ advised this is being queried with DFI. AD – West to East Belfast has been put in place, South Belfast route is the 2nd stage. PMcF advised the Super Route may go down Lisburn / Malone Road which is a different route from the original proposal. LJ - evidence is needed to support these new routes. AH – Although the Super Route is in Belfast, it does impact on NMD council area. There is another major trans-boundary issue - are there any plans to upgrade A1? TR – Not aware of anything as part of Transport Study. DM, advised that ABC had discussions with DFI Roads and an upgrade is on the radar. JB – queried current situation with Moira Train Station proposal for Park & Ride. This has been raised by ABC 	
	 the original proposal. LJ - evidence is needed to support these new routes. AH – Although the Super Route is in Belfast, it does impact on NMD council area. There is another major trans-boundary issue - are there any plans to upgrade A1? 	
	 upgrade is on the radar. JB – queried current situation with Moira Train Station proposal for Park & Ride. This has been raised by ABC Members as their residents would use this. AS advised a PAN is in but no further discussion. LJ added there may be a land 	
	 ownership issue. AS – possible high speed railway link identified for the old Lisburn/Banbridge railway line but that this has been identified as part of the greenway network – this is a conflict that needs resolved. MW – queried that it was not in the LCCC Objectives about 	
11.	reducing need to travel. LJ responded that this is considered through housing/employment locations.	
	AS gave an overview on Infrastructure, including flooding, renewable	
	energy, water and waste water, telecommunications and utilities.	
	 AH – will be adopting a similar approach to LCCC however there are concerns over waste water and whether it can take 	

	 additional capacity. Saintfield WWTW failed as pipes could not take capacity, despite being given green light. LJ – NI Water advised their system was not taking account of the Planning system. Moira is being used as an example looking at the housing monitor, to be aware of areas of pressure. Housing Monitor information is now available online for NI Water to see where houses are being built. DR responded that NI Water are now surveying Saintfield to see where it went wrong, looking at being more reactive and modelling rather than the traffic light system. AH queried management of soft SUDS in housing schemes? LJ advised DfI working on Guidance. This needs to be a top down approach and it is not appropriate for councils to be responsible. DM – responsibility for maintenance should fall with developers. MW, – BCC now requiring SUDS as part of all new development unless there is a good reason as to why it is not possible. 	
12.	Historic & Natural Environment	
	 PMcF gave an overview of both Policy areas and the main change having been the amount of wind turbines in rural locations, which have had an impact on the natural and historic environment. The potential impact goes beyond this policy area and can impact on tourism and open spare provisions. AH – This is an area of focus for NMD. LCCC have a bit of NMD inherited. MMcG, said with the super councils, boundaries were moved so there's a small sliver of land north of Castlewellan Road inherited by LCCC. Discussion took place as to whether some of the Mournes AONB was within LCCC. AH added that the majority of the Magheraknock AOHSV is in LCCC but we need to be consistent between the two councils. LJ responded that there is no change to existing policy. MW – BCC policies are consistent with LCCC, relying on current designations renewed at LPP stage, emphasising green and blue importance, recognising the functional as well as the aesthetic benefits of these areas. 	
13.	Minerals	
	 LJ gave an overview and said there would be an informal meeting coming up soon between LCCC and the Quarry Industry. Policies will be in the Plan Strategy but no designations until LPP due to lack of information on industry over the region. Need to consider regional picture not just LCCC. MMcQ - NMD has already had informal discussion with the industry, operators are still reluctant to provide information and relations need to be built. Areas of constraint is an additional layer of protection on environmental designations and must be backed up with evidence - maybe buffer zones would be better. AMcC – ANDBC have operators that are not represented by QPANI and there are ongoing issues with historical approvals. 	

	SB advised we need to consider regional picture for demand to meet other councils growth strategies.	
14.	Cemetery Provision	
	 PMcF gave an overview, LCCC was unique in having both a crematorium (owned by another Council) and cemeteries in its area. LJ advised a letter has been issued from LCCC Chief Executive to Chief Executives in neighbouring councils regarding a recent Environmental Health meeting to consider the future crematorium / cemetery need. CH, – BCC is the only council with a licence to cremate and this may have to be looked at with co-operation between councils. AH queried if this is a regional issue. Conor responded that this responsibility falls with local government. AMcC – a lot of cemeteries need to expand and ANDBC are looking at 'living paths' through cemeteries for health and well-being. 	
15.	Overall Conclusions	
	 AD- BCC is dependent on our neighbouring councils for sustainable travel, Park & Rides etc. LJ - this is why BMATP is important. AH - issues regarding electric cars and charge points, this is a big concern for the future. TR advised that the charge structure is one of the best in UK as we are joined up with the Republic of Ireland. AD - there is a need to stop people commuting alone in cars to reduce congestion problems with free parking in and around Belfast city. BCC don't have control over on-street parking. TR - Dfl are considering charges to encourage people to use public transport. Park & Ride can generate local parking problems when trying to alleviate traffic issues in Belfast and presents much wider complications that need considered. 	
16.	CLOSE OF MEETING	
	 LJ thanked everyone for attending the workshop. CH reiterated LJs thanks for attending. This is a useful forum to discuss issues and share professional experience. 	
	The meeting ended with no further questions. It was agreed the minutes would be shared with attendees.	

*Lisburn and Castlereagh City Council would like to thank attendees for their active participation in the Workshop. It us acknowledged that all comments are made without prejudice. Councils and attendees reserve the right to comment on detailed aspects of the Plan as part of formal publication on the Plan Strategy. No comment should be taken to mean a formal response from the respective Council.

Appendix 30: Focussed & Minor Changes Public Notice

1st Advertisement (7th January 2021)

Belfast Telegraph Thursday January 7 2021



2nd Advertisement (14th January 2021)

Belfast Telegraph Thursday January 142021



Classifieds

Classifieds 🚳

Appendix 31: Focussed & Minor Changes on Council Website

									Search
Castlereagh City Council	Resident	Business	Things to do	Council	News	Events	Report, Pay, Apply	Contact	A-to-Z
lome > Resident > Planning > Local Devel	lopment Plan > Focussed Cha	nges Consul	tation to draft Plar	n Strategy					
Local Development Plan	Public consultation of		-				(Marihara Isaland) 200	5 the eeus	oit onion
Focussed Changes Consultation to draft Plan Strategy	to submitting its draft Plar	In accordance with Regulation 20(1) of the Planning (Local Development Plan) Regulations (Northern Ireland) 2015, the council, prior to submitting its draft Plan Strategy to the Department for Independent Examination, has given due consideration to the issues raised in all representations it received during its public consultation into the draft Plan Strategy documents.							
Representations to draft Plan Strategy	In accordance with Section 4 of the Department's Development Plan Practice Note (DPPN) 10 'Submitting Development Plan Documents for Independent Examination' December 2019, the council, having considered the issues raised, has identified and proposes a number of focussed and minor changes to its draft Plan Strategy. Minor changes are provided as a separate schedule and whilst these do not require public consultation they are being published for information to allow the reader to understand how the council differentiated between what it considered to be a minor and focussed change.								
Counter Representations to draft Plan Strategy									
Revised LDP Timetable	The consultation document on the focussed changes, along with addendums to accompany all corresponding papers affected by these proposed changes can be viewed and downloaded from the following links and are available in different formats upon request.								
Preferred Options Paper	Consultation on Focussed Changes Addendum Including Minor Changes Schedule								
Public Consultation Report Preferred Options Paper	Addendum to the Sustain Addendum to the Draft Ha			t Report					

Local Development Plan Timeline

Addendum to the Draft Equality (Section 75) Screening Report

Addendum to the Rural Needs Impact Assessment

The council will publish comments received to the proposed focussed changes as soon as reasonably practicable after the expiry of the consultation period. It should be noted that any comments received will be made available for public inspection in accordance with Government guidelines in relation to coronavirus (COVID-19) and placed on the council's website after the consultation period has closed.

Comments received on the proposed focussed changes will be collated and form part of the council's submission to the Department and the examining body as part of the Independent Examination process.

DATA PROTECTION

In accordance with the Data Protection Act 2018, Lisburn & Castlereagh City Council has a duty to protect any information we hold on you. The personal information you provide will only be used for the purpose of Plan Preparation and will not be shared with any third party unless law or regulation compels such a disclosure.

For further guidance on how we hold your information please visit the privacy section at

www.lisburncastlereagh.gov.uk/information/privacy. Comments received will be treated in accordance with the LDP privacy notice which is available to view at www.lisburncastlereagh.gov.uk/LDP or is available on request by emailing

LDP@lisburncastlereagh.gov.uk

Please note that when you make a comment to the Focussed Changes Addendum or accompanying documents your personal information (with the exception of personal telephone numbers, signatures, email addresses or sensitive personal data) will be made publicly available on the council's website.

Comments on the focussed changes can be made in the following ways:

By email: LDP@lisburncastlereagh.gov.uk

By writing to:

Local Development Plan Team

- Civic Headquarters Lagan Valley Island
- Lisburn

BT27 4RL

Due to current public health restrictions, it will not be possible in the interim to inspect hard copies of these documents at council cffices, however the council will facilitate a request for receipt of any of the above documents in hard copy form. Visits to the council cffices may be subject to change at short notice by direction of the Northern Ireland Executive and in accordance with the provisions of the Health Protection (Coronavirus Restrictions) Regulations NI. The council's website will therefore be updated as necessary.

Please contact the Planning Unit at Lagan Valley Island either by telephone 028 9244 7300 or emailing the LDP team at the above email address.

You should note that there is no opportunity to make any further representations to the draft Plan Strategy at this stage and only comments on the proposed focussed changes will be considered.

Appendix 32: Focussed & Minor Changes Notification

